A Case Study of Sea Level Rise Mapping in Small Island Communities of Papua New Guinea





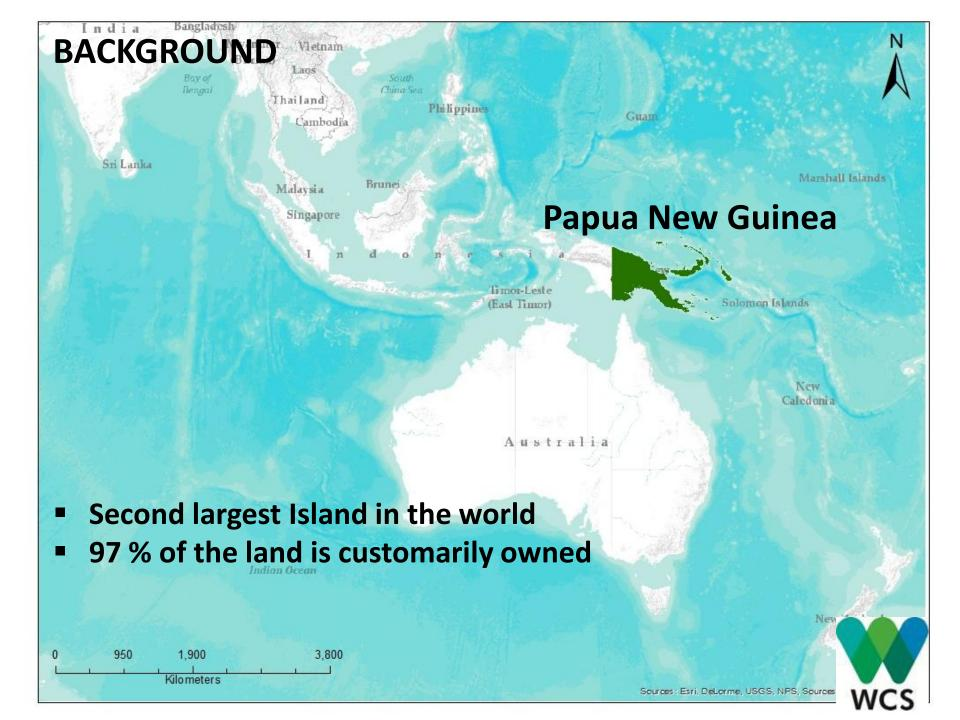












Cultural diversity in PNG

- Most culturally diverse country on earth
- 815+ languages



















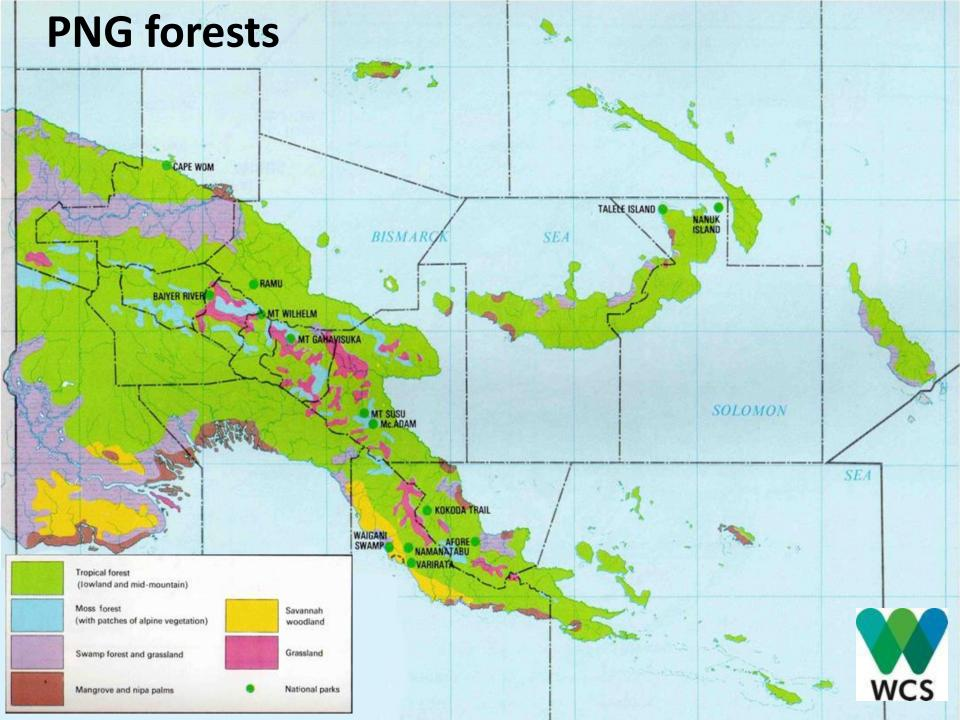






PNG coast & reefs

	Area (Km²)	Species
Coral reefs	14,500	
(hard corals)		514 (65% global)
(reef fish)	WWW. 129	860 (30% global)
Coastline	17,000 km	
Mangroves	5400	44
" 秦女子		
King	KK3	W



PNG has diverse sea and landscapes



From coral reefs to large intact forests





From alpine to lowland





From wide rivers to narrow fiords



PNG has diverse sea and landscapes



From highlands to islands





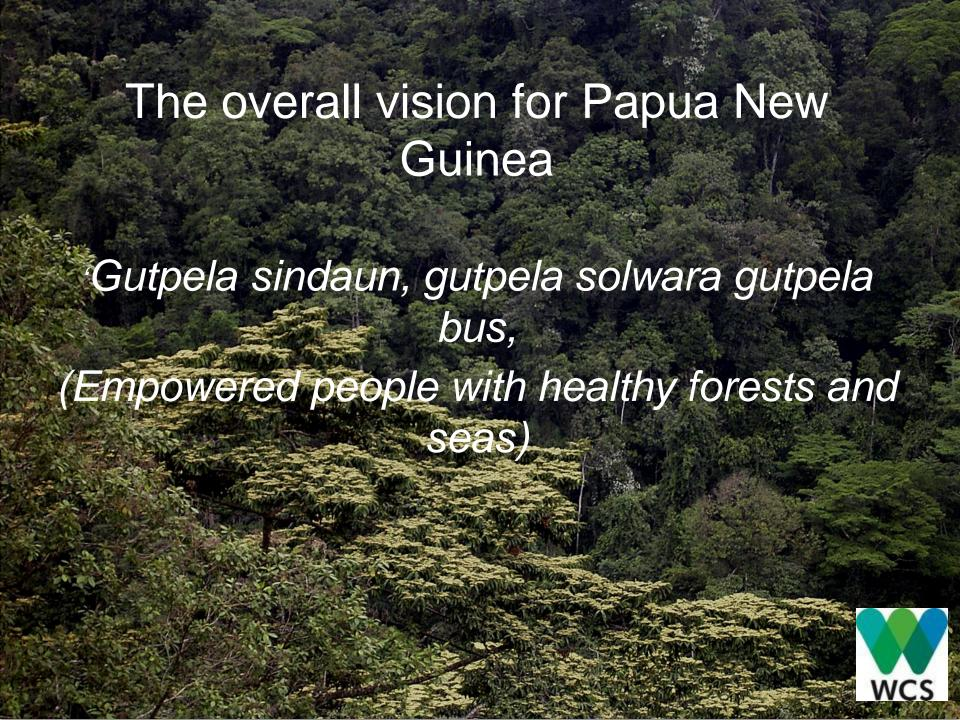
From karst to volcanoes



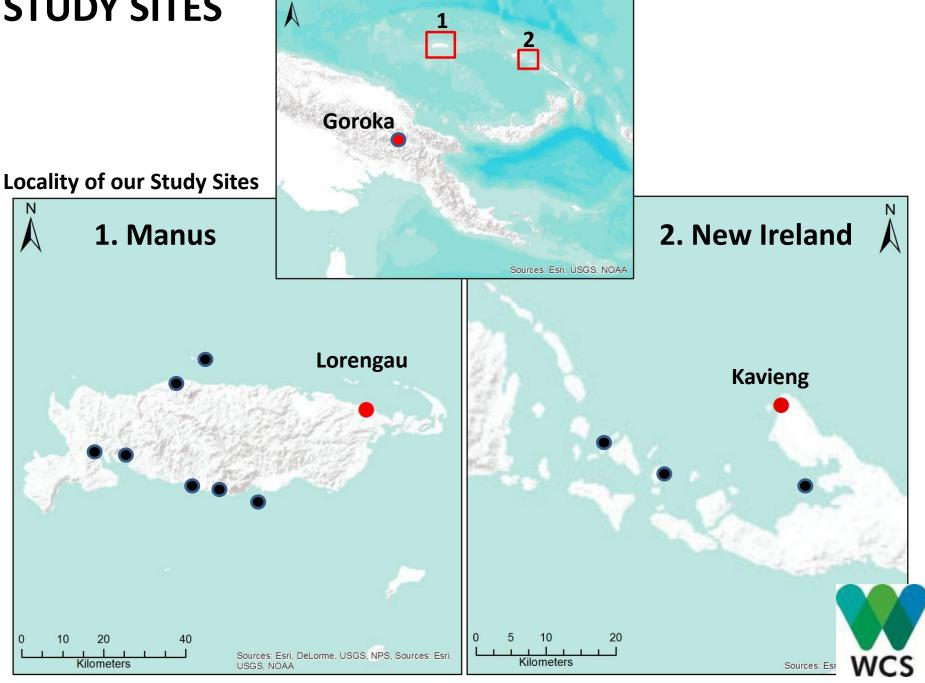


From braided rivers to boulders streams





STUDY SITES



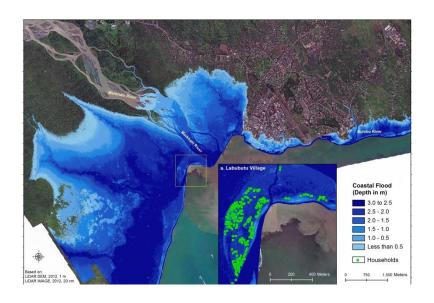
INTRODUCTION

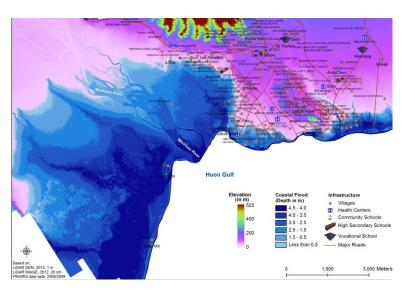
- Atolls are threatened in the face of changing climate
- Locals have limited knowledge in this technological changing world
- Empower local participation in accurately mapping their island topography
- Develop fine scaled sea level rise maps for locals interpretation & planning



INTRODUCTION

- Sea level rise mapping is convenient, cheap and easy to learn method
- Limited access to high elevation data and expert knowledge to develop inundation models







OBJECTIVES

- Empower local participation and capacity through the exercise
- Tool for awareness and local planning for small island communities

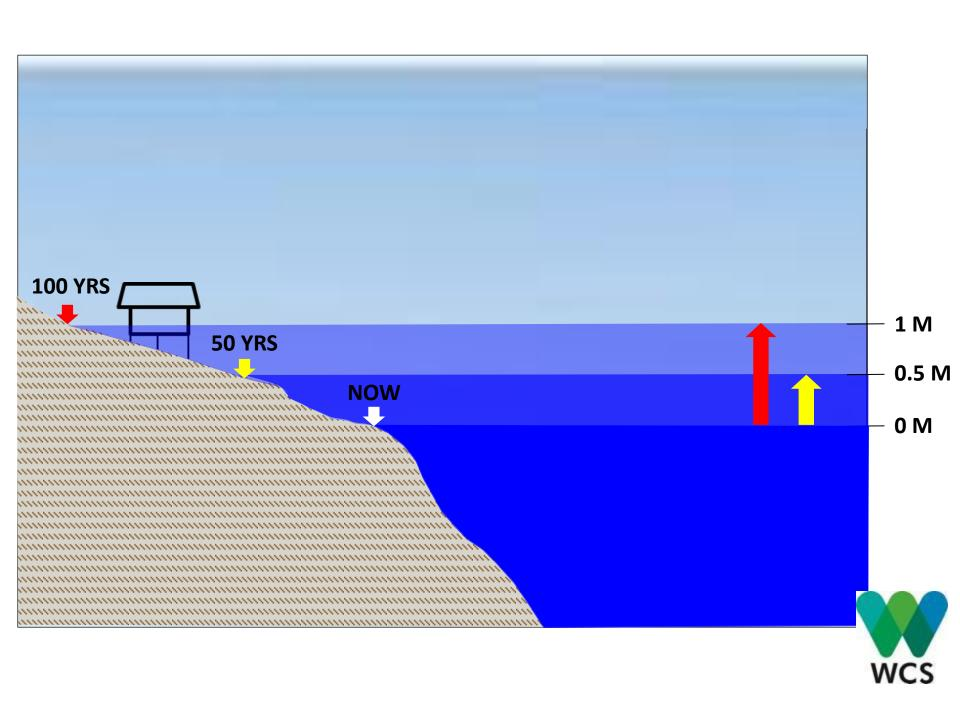


METHODS

SLR Projections (IPCC)

50 cm rise by 2050 100 cm rise by 2100





Determining Reference points

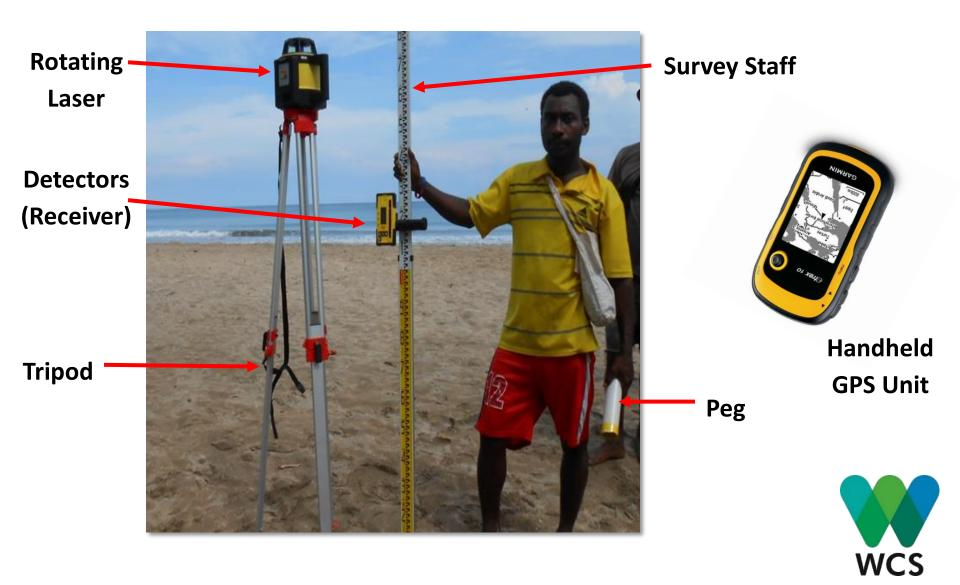
- HAT = Highest Astronomical Tide (Usually in December/January)
- Also known as Current High Water Mark / Reference point

How to determine HAT

- Observation of coastal profile (sediments/rubble berm/vegetation)
- Local knowledge



Equipment used for data collection

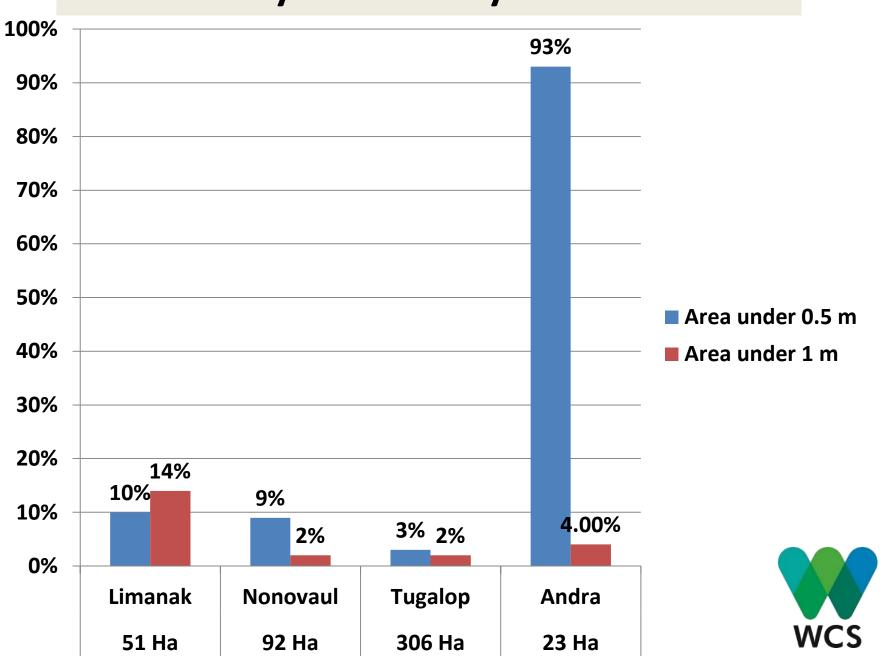


RESULTS

- Generate simple Sea level rise maps
- Demarcation of zones vulnerable to inundation
- A tool for local village planning & climate action plans

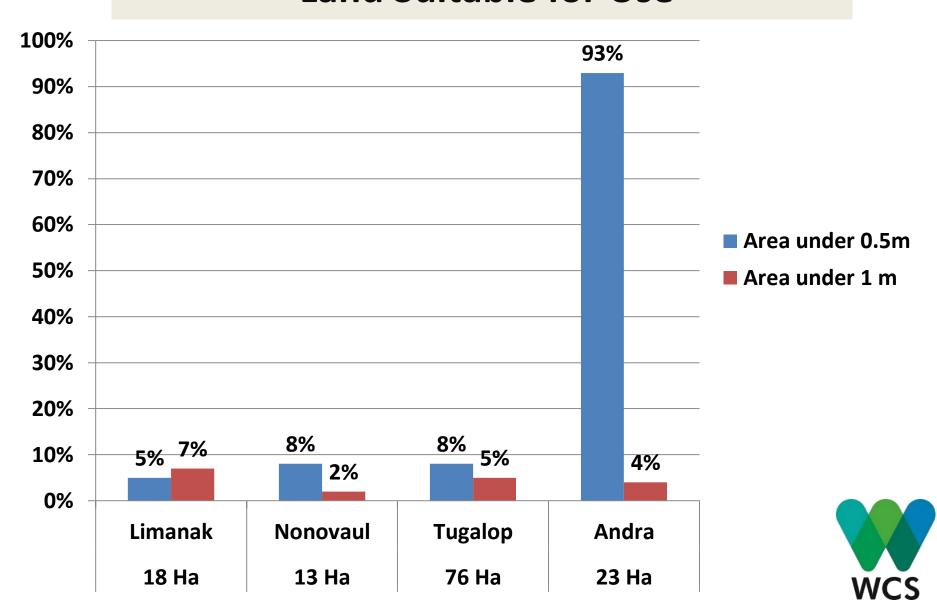


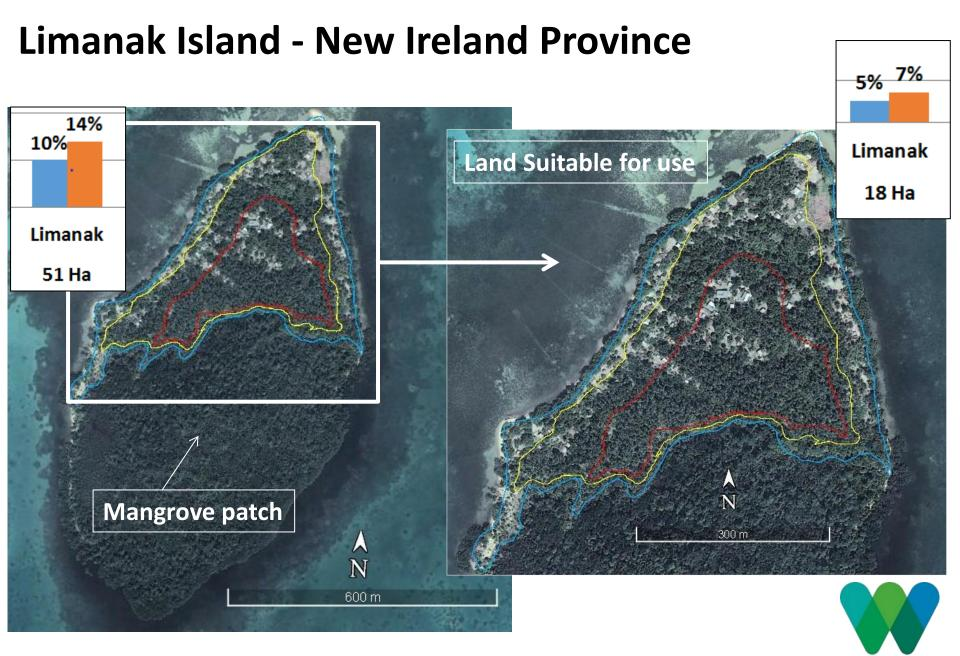
Vulnerability of Island by Total Land Area





Vulnerability of Studied Communities by Land Suitable for Use





> 60 % of the Island area is mangrove

Andra Island Sea level Rise Scenario




SUMMARY

- Enhance the visualisation of the area –
 seriously address adaptation measures
- Support Local /village level planning and Climate Action Plans
- Simplifies the context of SLR for locals to conceptualise & understand
- Push for early local actions
- Adds more weight to Climate Change
 Adaptation projects



ACKNOWLEDGEMENTS









PROJECT DONORS/PARTNERS











CONTACT



Jacob Kimagl

Wildlife Conservation Society

Papua New Guinea Program

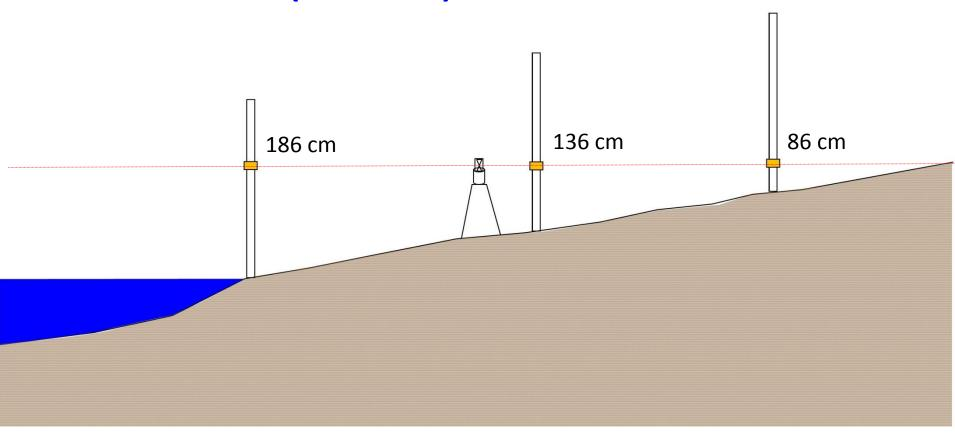
P O Box 277, Goroka EHP, PNG

Email: jkimagl@wcs.org / jkitnem@gmail.com

Facebook: http://www.facebook.com/wcspng/

Website: http://www.wcspng.org/

HAT (HWM) as Reference



Reference points

