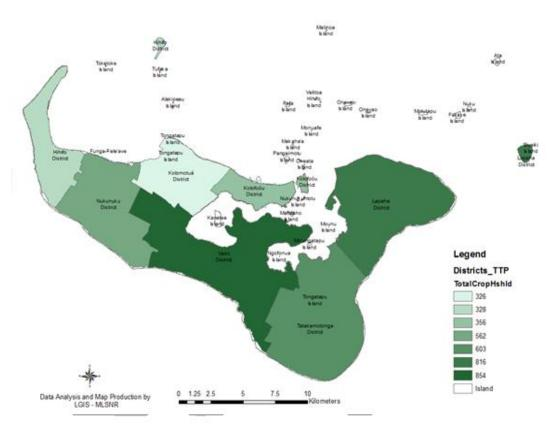


# 2015 TONGA NATIONAL AGRICULTURAL CENSUS MAIN REPORT



Ministry of Agriculture, Food, Forests and Fisheries (MAFFF)
Tonga Statistics Department (TSD)
Food and Agriculture Organisation of the United Nations (FAO)



31 December 2015 Nuku'alofa TONGA



# **Cover Page**

The map that appears in the cover page present

the geographical distribution of agriculture active households in Tongatapu island region.

The darker the colour shade the higher is the number of agriculture active households in that district.

#### **PREFACE**

Fourteen years have passed since the 2001 Agriculture Census was conducted. In view of the significant changes that have happened in the agriculture sector, the 2001 Agriculture Census data is now considered to be out-of-date. For this reason the Ministry of Agriculture, Food, Forests and Fisheries (MAFFF) initiated the 2015 Tonga National Agriculture Census (TNAC). This census will ensure that MAFFF's development programs and policies are based on up-to-date and accurate agriculture statistics. The Government of Tonga and MAFFF, in particular, is proud to be one of the first governments in the Pacific to implement its third agriculture census.

The conduct of this census would not have been possible without the generous technical and financial support of the Food and Agriculture Organisation (FAO) of the United Nations under its Technical Co-operation Programme (TCP/TON/3403). This project was jointly implemented by MAFFF and the Tonga Statistics Department (TSD) with the main objective of providing up-to-date and accurate data on the structure of agriculture in Tonga for the formulation, appraisal and implementation of agriculture development programmes and policy in Tonga.

The purpose of this Report is to analyse the census data and to provide detailed statistical tables that users can easily access. The Report is presented in eleven chapters. Chapter 1 contains an overview of the agriculture sector in the context of the Tongan economy, the objective and scope of 2015 TNAC and highlights of key findings from the census. Chapter 2 discusses the agriculture holdings, the land tenure system and land uses for both town and bush allotments. Agriculture activities, namely kitchen garden and small livestock, in the town allotments was analysed for the first time in the 2015 agriculture census. It is believed that a growing amount of agriculture activities are taking place in the town allotment and these need to be captured. Chapters 3 looks at the level of agriculture activities taking place in the Kingdom, namely subsistence, semi-subsistence and commercial.

Chapter 4 analyses the characteristics of the agriculture-active population, namely the age groups, gender, education and employment levels. Chapters 5, 6 and 7 analyse crops, livestock and fisheries. Chapter 8 looks at handicraft and forestry activities.

Chapter 9 looks at farm inputs, farm practices and impediments to agriculture activities in

each of the main sub-sectors, namely: cropping, livestock, fisheries, forestry and handicraft. Chapter 10 provides a summary, challenges and tentative recommendations. Chapter 11 contained 96 statistical tables which presented data from the 2015 TNAC.

I am confident that the information in this report will be invaluable not only in confirming agriculture sector benchmarks for national account purposes but will also provide much needed up-to-date data for strategic planning and policy formulation for agricultural development in Tonga. This will be of assistance to the Government of Tonga and to associated organisations and individuals, both in Tonga and abroad.

Mrs. Losaline Ma'asi

Chief Executive Officer of MAFFF and

Chairperson of the 2015 Tonga National Agriculture Census Steering Committee

#### **ACKNOWLEDGEMENTS**

The successful completion of the 2015 TNAC, and of this Report, would not have been possible without the significant contributions of many individuals, national and international organisations and numerous key stakeholders. We would like to give acknowledgements to some of these contributors though we may not be able to acknowledge all.

The former Minister of MAFFF, Honorable Sangster Saulala and the current Minister of MAFFF, Honorable Semisi Fakahau and Minister of Finance and Planning, Honorable Dr. 'Aisake Eke, have accorded high priority to the implementation of the 2015 TNAC. Their willingness to avail part of their budget and staff time to assist with the implementation of the census is deeply appreciated.

A note of appreciation is also extended for the guidance and advice given by the chairwoman, Mrs. Losaline Ma'asi, and members of the 2015 TNAC Steering Committee. Acknowledgement is also extended to the National Project Coordinator, Mr. Manaia Halafihi, and his team for the great effort put into implementing this project within the given timeframe. The work of the field staff, namely enumerators and supervisors is also acknowledged here.

The technical and financial assistance of the FAO of the United Nations, under the FAO/TON/3407, have enabled the planning and implementation of this census. Without FAO technical assistance the project successful implementation would not have been possible. We appreciate the services rendered by FAO Senior Statistician, Dr. Mukesh Sivarasta; International Consultants, Mr. Choiril Maksum and Dr. 'Ofa Ketuu; and national consultants, Mrs. Sinai Tuitahi, Mr. Taniela Hoponoa and Dr. Vailala Matoto.

The technical, administrative and budget support from Mr. Gavin Wall, sub-regional coordinator for the FAO Pacific Office, and his team is also acknowledged here. The day-to-day support provided by the FAO Samoa Office to the project team on the field was invaluable. Special acknowledgement is given to the Assistant FAO Residence Representative for Tonga, Mr. Paumolevuka Likiliki for his steadfast and continuous support to the project team throughout the project duration.

Special thanks and appreciation are due to the Government Statistician, Mr. 'Ata' ata Finau, and staff of the TSD; namely Mr. Winston Fainga' anuku and Miss. Vaimoana Soakimi, who have made significant contributions to the implementation of the 2015 TNAC from beginning to end.

Special acknowledgement is made of the technical contribution made by the Secretariat for the Pacific Community (SPC) toward the data processing, validation and editing. In particular, the effort of Mr.Toga Raikoti in processing, validating and editing the 2015 census data within the short timeframe given is acknowledged here.

Finally, an utmost appreciation is also made of all the households that took time to respond to the questionnaires. We believe that the data generated in this census will help households who are active in the agriculture sector make well-informed decisions regarding their activities whether in cropping, livestock, forestry, fisheries or handicraft.

#### **EXECUTIVE SUMMARY**

This report provides an analysis and evaluation of the data derived from the 2015 TNAC. The Census commenced on 7<sup>th</sup> April 2015 and ended on 30<sup>th</sup> June, 2015 and covered the whole of the Kingdom of Tonga. The main objective of the 2015 TNAC is to assess the structure of the agriculture sector in Tonga and to provide a framework for more regular agriculture surveys to draw from in future.

A total of 13,944 agriculture active households and organisations were reported in the 2015 TNAC. Over 95% of the agriculture active households engaged in subsistence and semi-subsistence agriculture activities with only 5% engaged in commercial agriculture activities.

The 2015 TNAC results showed that the majority of the agriculture active households are in the subsistence and semi-subsistence sectors. About 95% of the agriculture active households engaged in agriculture activities mainly for subsistence and semi-subsistence, while only about 5% households engaged for commercial purpose. This indicated that Tongan agriculture active households continue to place great priority on food security as well as meeting cultural and religious obligations.

Agriculture land use has been dominated by annual and perennial crop cultivation followed by livestock activities. At the same time, about half of the agriculture land in Tonga is fallow. Some of the factors contributing to the large amount of fallow land are: land owners have migrated overseas; land left fallow for agriculture production improvement; or lack of finance to develop the agriculture land.

Of the 13,944 agriculture active households and organisations, only 8,708 households owned bush allotments, while the rest either leased land from land-owners or used bush allotments belonging to other members of the extended family for free.

Crop cultivation and raising livestock continued to be the main agriculture activities for the Kingdom of Tonga. Fisheries, forestry and handicraft activities were also assessed during the 2015 TNAC. It is important to note that handicraft activity has become a major type of agriculture activity especially in the rural areas and the outer islands.

Over half of the agriculture land is fallow. The Government needs to determine how this land could be used more efficiently for agriculture activities.

The 2015 TNAC had its own limitations. One was the comparability of the data due to the timing of the census. The 2001 census was conducted between October and December, whereas the 2015 census took place between April and June. Seasonal variations in agriculture production had an impact on the data. Secondly, the concepts, definitions and questionnaire design varied between the 2001 and 2015 censuses thus limiting comparison between the two.

This Report strongly recommends the need to maintain the agriculture census for the Kingdom of Tonga every ten years and a more regular agriculture survey in between the census period. The 2015 TNAC has provided an up-to-date population frame that could be used to draw sample from for annual survey. Government of Tonga needs current and accurate agriculture statistics to ensure well-informed policy decisions are made on agriculture development as well as other sectors of the Tongan economy. This is given the importance of the sector to the Tongan economy and the maintenance of a comfortable food security benchmark for people of Tonga. Food security is becoming a very critical item on the political agenda.

Finally, I would like to acknowledge the commitment of the FAO of the United Nations to ensuring that agriculture censuses are conducted in Tonga and other Pacific Island nations. These ensure that Government policy makers have access to accurate and upto-date agriculture statistics to make better informed decisions on the development of the agriculture sector of these nations.

#### **EXPLANATORY NOTES**

All monetary values refer to in this Report is denoted in Tongan pa'anga.

In the 2015 TNAC Questionnaire, bush allotment land area was measured in acre whereas town allotment land area was measured in square meters. Total agriculture land area for Tonga is a combination of bush allotment agriculture land area and town allotment agriculture land area.

TSD has been primarily responsible for the tabulation of the 95 Statistical Tables presented in Chapter 11 of this Report. The Statistical Tables provided in Chapter 11 are presented at district and village levels for some of the data. This is to allow users easy access to some of the data at village levels.

MAFFF, TSD, FAO and SPC give no warranty that the information or data supplied contains no errors. However, all care and diligence has been used in processing, analysing and extracting the information. MAFFF, TSD, FAO and SPC shall not be liable for any loss or damage suffered by the users consequent upon the use directly, or indirectly, of the information supplied in this Report.

Any table or other material published in this Report may be re-produced provided it is properly acknowledged.

#### **CONTACT DETAILS**

For any technical enquiries on the data provided in this Report please contact the following staff at MAFFF and TSD:

Mr. Manaia Halafihi National Project Coordinator MAFFF

Email: manaia.halafihi@mafff.gov.to

Phone: 00-676-25 355

Mr. Winston Fainga'anuku Statistician Tonga Statistics Department

Email: wfaingaanuku@stats.gov.to

Phone: 00-676-23 913

# **TABLE OF CONTENTS**

| PREF  | ACE   | İ                                      |
|---|---|--|
| ACKN  | IOWLEDGEMENT  | iii                                    |
| EXEC  | CUTIVE SUMMARY  | v                                      |
| TABLI   | E OF CONTENTS   | ix                                     |
| LIST O  | OF SUMMARY TABLES   | xii                                    |
| LIST O  | OF FIGURES  | xiii                                   |
| ACRO  | NYMS  | xiv                                    |
| 1. AN   | N OVERVIEW OF AGRICULTURE SECTOR IN THE TONGAN ECONOMY  | 1                                      |
| 1.2 G<br>1.3 P<br>1.4 T<br>1.5 T<br>1.6 S<br>1.7 2<br>1.8 2 | OVERVIEW GEOGRAPHY POPULATION THE AGRICULTURE SECTOR IN THE TONGAN ECONOMY TONGA AGRICULTURE SECTOR PLAN STATE OF AGRICULTURE STATISTICS IN TONGA 2015 TNAC OBJECTIVES, SCOPE, COVERAGE, METHODOLOGY AND LIMITATIONS 2015 AGRICULTURE CENSUS MAIN FINDINGS CONCLUSION | 1<br>1<br>2<br>4<br>5<br>6<br>12       |
| 2. ST   | TRUCTURE OF AGRICULTURE HOLDINGS  | 18                                     |
| 2.2 B<br>2.3 A<br>2.4 A<br>2.5 A<br>2.6 T                   | Overview Bush allotment holdings Agriculture land Agriculture land use Agriculture land tenure Town allotment holdings Conclusion   | 18<br>18<br>20<br>20<br>21<br>22<br>23 |
| 3. LE   | EVELS OF AGRICULTURE ACTIVITIES   | 25                                     |
| 3.2 A<br>3.3 L  | OVERVIEW AGRICULTURE ACTIVE HOUSEHOLDS LEVEL OF AGRICULTURE ACTIVITIES CONCLUSION   | 25<br>25<br>26<br>32                   |

| 4.        | DEMOGRAPHY                                   | 33 |
|-----------|--|----|
|           | OVERVIEW                                     | 33 |
|           | TOTAL AGRICULTURE POPULATION, GENDER AND AGE | 33 |
|           | GEOGRAPHICAL DISTRIBUTION                    | 33 |
|           | EMPLOYMENT STATUS                            | 34 |
|           | EDUCATIONAL LEVEL                            | 35 |
|           | SECTORS OF EMPLOYMENT                        | 36 |
|           | HEAD OF AGRICULTURE ACTIVE HOUSEHOLDS        | 36 |
| 4.8       | Conclusion                                   | 37 |
| 5         | CROPS  | 39 |
| 5.1       | OVERVIEW                                     | 39 |
| 5.2       | TOTAL CULTIVATED LAND AREA                   | 39 |
| 5.3       | ANNUAL CROP CULTIVATION                      | 40 |
| 5.4       | PERENNIAL CROPS                              | 42 |
| 5.5       | VEGETABLES AND OTHER CROPS                   | 44 |
| 5.6       | TYPES OF PLANTING                            | 44 |
| 5.7       | METHOD OF PLANTING                           | 45 |
| 5.8       | Conclusion                                   | 45 |
| 6.        | LIVESTOCK                                    | 47 |
| 6.1       | Overview                                     | 47 |
| 6.2       | Households with Livestock                    | 47 |
| 6.3       | LIVESTOCK KEPT AND DISPOSED OF               | 48 |
| 6.4       | Conclusion                                   | 51 |
| <b>7.</b> | FISHERIES                                    | 53 |
| 7.1       | Overview                                     | 53 |
| 7.2       | HOUSEHOLDS ENGAGED IN FISHING ACTIVITIES     | 53 |
| 7.3       | MAIN PURPOSE OF FISHING                      | 54 |
| 7.4       | FISHING METHODS                              | 55 |
| 7.5       | SPECIES HARVESTED                            | 55 |
| 7.6       | TIME OF FISHING TRIPS                        | 56 |
| 7.7       | Conclusion                                   | 57 |
| 8.        | OTHER AGRICULTURE ACTIVITIES                 | 58 |
| 8.1       | Overview                                     | 58 |
|           | FORESTRY                                     | 58 |
|           | HANDICRAFT PRODUCTION                        | 60 |
| 84        | CONCLUSION                                   | 62 |

| 9. FARM INPUTS, FARM PRACTICES AND DRAWBACKS | 63  |  |
|--|-----|--|
| 9.1 Overview                                 | 63  |  |
| 9.2 AGRICULTURE LOANS                        | 63  |  |
| 9.3 FERTILISERS                              | 64  |  |
| 9. 4 Drawbacks                               | 65  |  |
| 9.5 CONCLUSION                               | 65  |  |
| 10. CONCLUSION                               | 66  |  |
| 10.1 Overview                                | 66  |  |
| 10.2 KEY FINDINGS                            | 66  |  |
| 10.3 Challenges                              | 67  |  |
| 10.4 RECOMMENDATIONS                         | 69  |  |
| 10.5 Conclusion                              | 70  |  |
| 11. STATISTICAL TABLES                       | 71  |  |
| 11.1 LIST OF STATISTICAL TABLES              | 71  |  |
| 11.2 STATISTICAL TABLES                      | 74  |  |
| APPENDICES                                   | 215 |  |
| APPENDIX 1: CONCEPTS AND DEFINITIONS         | 215 |  |
| APPENDIX 2: 2015 TNAC HOLDING QUESTIONNAIRE  | 223 |  |

#### **List of Summary tables**

Summary table 1.1 Total numbers of households surveyed – 2015 Summary table 2.1: Households with own/access to bush allotment holdings - 2015 Summary table 2.2: Agriculture land area by region (acres) – 2015 Summary table 2.3: Town allotments – nos. of parcel by type of land tenure – 2015 Summary table 3.1: Number of agriculture active households/organizations - 2015 Summary table 3.2: Agriculture active households in subsistence sector - 2015 Summary table 3.3: Agriculture active households in semi-subsistence sector – 2015 Summary table 3.4: Agriculture households in commercial sector – 2015 Summary table 4.1: Members of agriculture active household – 2015 Summary table 4.2: Agriculture active workforce by gender – 2015 Summary table 4.3: Gender of head of agriculture active households – 2015 Summary table 5.1: Cultivated land use (acres) – 2015 Summary table 5.2: Five most common annual crops cultivated (acres) - 2015 Summary table 5.3: Type of planting (acres) – 2015 Summary table 5.4: Method of planting for major crops (acres) – 2015 Summary table 6.1: Total number of livestock – 2001- 2015 Summary table 6.2: Average number of livestock kept per household – 2015 Summary table 6.3: Types of beef cattle kept – 2015 Summary table 6.4: Total number of dairy cattle kept – 2015 Summary table 6.5: Total number of cattle kept and disposed of - 2015 Summary table 6.6: Total number of pigs kept – 2015 Summary table 7.1: Households engaged in fishing activities – 2015 Summary table 7.2: Level of fishing activities – 2015 Summary table 8.1: Forest tree numbers and purpose – 2015 Summary table 8.2: Handicraft making households - 2015 Summary table 8.3: Households engaged in katoanga – 2015 Summary table 8.4: Proportion of finished products sold by household (%) – 2015 Summary table 9.1: Sources of loans for agriculture active households – 2015 Summary table 9.2: Purpose of borrowing - 2015 Summary table 9.3: Households using fertilisers, pesticides and irrigation – 2015

# **List of figures**

- Figure 1.1: Tonga total population 1986-2011
- Figure 1.2: Key components of GDP 2010-2014
- Figure 1.3: Tonga's total exports 2014
- Figure 1.4: Agricultural land use in Tonga 2015
- Figure 1.5: Agriculture active households by region 2015
- Figure 1.6: Five main annual crops (acres) 2015
- Figure 1.7: Livestock numbers 2001- 2015
- Figure 2.1: Agriculture land use 2015
- Figure 2.2: Town allotment land use (%) 2015
- Figure 3.1: Cropping households by level of activity (%) 2015
- Figure 3.2: Livestock households by level of activity 2015
- Figure 3.3: Fisheries households by level of activity 2015
- Figure 3.4: Handicraft households by level of activity 2015
- Figure 4.1: Employment by sector for Tonga 2015
- Figure 5.1: Five most common perennial crops 2001/2015
- Figure 7.1: Level of fishing activities in Tonga 2015
- Figure 8.1: Forest trees growing households by region 2015

### **Acronyms**

BoP Balance of Payments
CPI Consumer Price Index
DEO Data Entry Operators

FAO Food and Agriculture Organisation of the United Nations

GDP Gross Domestic Product

MAFFF Ministry of Agriculture, Food, Forests and Fisheries

SPC Secretary for the Pacific Community

TASP Tonga Agriculture Sector Plan
TCP Technical Cooperation Program

TDB Tonga Development Bank

TNAC Tonga National Agriculture Census

TSD Tonga Statistics Department

# 1. AN OVERVIEW OF THE AGRICULTURE SECTOR IN THE TONGAN ECONOMY

#### 1.1 Overview

The purpose of this chapter is to assess the significance of the agriculture sector in the Tongan economy; the state of agriculture statistics in Tonga; the scope and coverage of the 2015 TNAC; and its highlights. In line with the FAO definition, the agriculture sector includes five main sub-sectors: cropping, livestock, fisheries, forestry, and handicrafts.

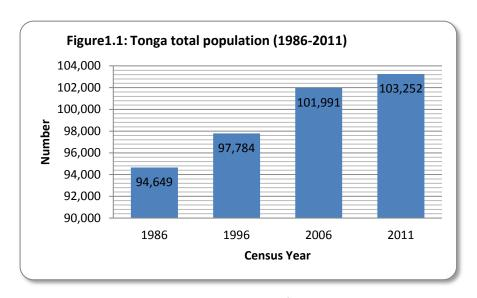
# 1.2 Geography

The Kingdom of Tonga is an archipelago of 172 coral and volcanic islands, of which 36 are inhabited, spread over 360,000 square kilometres in the South Pacific Ocean. Most of the islands are very small in size, ranging from those of only a few hectares, to Tongatapu, the largest island, with an area of 265 square kilometres. The total land area is 747 square kilometres, made up of the four main island groups of Tongatapu and 'Eua (370 square kilometres), Ha'apai (119 square kilometres), Vava'u (143 square kilometres) and the two Niuas (71 square kilometres).

#### 1.3 Population

The 2011 census<sup>1</sup> determined that the total population for Tonga was 103,252. This compares with 101,991 people in 2006, and represents an increase of 1.3% or 1,261 people. The 2011 census counted 51,979 males and 51,273 females, representing a gender ratio of 101 males per 100 females. (See Figure 1.1)

Tongatapu's population was 75,416, which constitutes 73% of Tonga's total population, while the remaining 27% were spread throughout the outer-island groups. The 2011 census data showed a net flow of people from the outer islands of Vava'u, Ha'apai, 'Eua, and the two Niuas, towards Tongatapu during the inter-censual period 2006–2011. However, the main destination of outer island migrants was overseas.

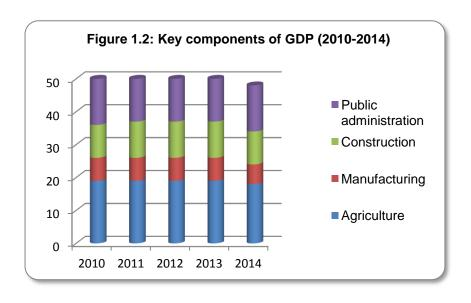


Tonga has a young population with a median age of 21 years. More than one-third (37%) of the population was younger than 15 years of age, and only 8% were 60 years and older.

# 1.4 The Agriculture sector<sup>ii</sup> in the Tongan economy

# 1.4.1 Contribution to Tonga's total Gross Domestic Product (GDP)

Agriculture continues to be the predominant economic activity in Tonga, although its relative importance has dwindled in recent years. The sector's contribution to GDP declined from 26% in 2004/5 to about 19% in 2009/10; it then declined further to 18% in 2013/14<sup>iii</sup>. Public administration, construction and manufacturing are other key sectors contributing to Tonga's total GDP. (See Figure 1.2)



#### 1.4.2 Agriculture sector annual growth

The agriculture sector experienced strong growth of 4.7% in 2013/14; with 1.5% directed toward exports while 3.2% were for the domestic market. Despite this annual pick up, agriculture sector contribution to GDP showed long-term decline. A weak performance in the fisheries sector partly dampened growth in primary industry during the year. Growth is expected to slow down in 2014/15 due to the effect of severe drought in the second half of 2014. Agriculture production in the Ha'apai region was also severely damaged by Cyclone Ian in early 2014. It was estimated that 90% of all crops, fruit trees and forestry was destroyed by the cyclone.<sup>iv</sup>

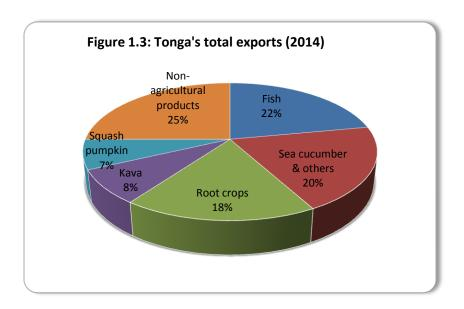
#### 1.4.3 Agriculture sector exports

Since 2009/2010, agriculture exports have steadily increased. In that year, about 90% of the country's exports consisted of agricultural and fishery products, with a value estimated at \$14 million pa'anga. This growth in total agricultural exports was due to an increase in exports of non-squash commodities - particularly root crops, coconuts, watermelons and kava. Squash exports declined by 12% in 2013/14, reflecting the withdrawal of a major exporter from the market.

Fish dominated Tonga's exports in 2013/2014, accounting for 22% of domestic exports, followed by crustaceans and other aquatic invertebrates accounting for 20%, root crops at 18%, kava at 9%, and squash pumpkins at 7%. Together they made up 76% of domestic exports. (See Figure 1.3)

Fish exports declined in 2013/14 due to reductions in major fisheries exports. Tuna exports fell by 49% as the number of foreign fishing vessels operating in Tonga declined from 24 to 8. For 2014/15, it is expected that fish exports will pick up due mainly to anticipated increases in tuna exports. Exports of tuna, which constitutes 40% of fisheries exports, more than doubled in the first half of 2014/15. Seaweed export increased by 39% in the first half of 2014/15. In addition some high value fisheries products such as live hard coral and live fish are anticipated to experience positive growth - up by 25% and 29% respectively in 2015.

A notable omission from these statistics is the export of handicrafts that accounted for as much as \$4 million pa'anga.



#### 1.4.4 Agriculture domestic production

Agriculture production for the domestic market declined by 10% in 2013/14, mainly due to a decrease in sales of root crops. However, survey data from MAFFF<sup>v</sup> indicated that roadside sales increased by 44%. The increase in volumes of roadside sales was strong enough to offset the decline in the volume of Talamahu market sales. A significant share of agricultural production is for subsistence.

#### 1.5 Tonga agriculture sector plan

The Tonga Agriculture Sector Plan (TASP) was identified as part of Tonga's national planning process. This plan is expected to identify the kingdom's vision and priorities for maximizing contributions from the agriculture sector to the kingdom's economic growth and sustained food security in the face of a changing world economy, looming climate change, and on-going natural disasters in the Pacific. The plan is also expected to: (i) articulate specific programmes and activities which are required to achieve sector priorities; (ii) clarify the roles and responsibilities of the different sector stakeholders; (iii) estimate investment needs; and (iv) provides a framework for measuring progress over the short- and medium-terms.

The TASP is expected to promote a balance between export-oriented objectives, import substitution, and subsistence agriculture; and to incorporate a strong focus on

sustainability and building resilience against climate change and natural disasters. The importance of (i) integrating all stakeholders' views; (ii) considering the different circumstances in the outer islands; and (iii) identifying links with other related sectors also needed to be recognized.

#### 1.6 State of agriculture statistics in Tonga

One of the four priorities articulated in the TASP<sup>vi</sup> is to have a framework for measuring progress over the short and medium terms. This indicates clearly the need for up-to-date and accurate agriculture statistics to be available in a timely manner. According to World Bank and IMF<sup>vii</sup>, while economic statistics are broadly adequate for surveillance, data deficiencies continue to complicate the monitoring of economic conditions and policy formulation in the Pacific.

The agriculture sector is the mainstay of the Tongan economy; however, one of the key constraints in measuring performance in the agriculture sector is lack of up-to-date, accurate, agriculture statistics.

The TSD is responsible for the production and dissemination of core statistics for Tonga; which includes GDP; Balance of Payments (BoP); Consumer Price Index (CPI); Population Census and other socio-economic statistics. Unfortunately, agriculture statistic is not one of the core statistics regularly produced by TSD.

Within MAFFF, different divisions collected data independently to serve a specific purpose, with very limited coordination among these different collections. For example, the Extension and Women Division operates an Annual Crop Survey; Corporate Services Division operates the Domestic Market Survey; Livestock Division operates a Livestock Survey; Fisheries Division collected data on fish exports; and the Quarantine and Quality Management Division collects statistics on export and import of agricultural produce.

There are limitations with these types of data collection due to questionnaire and survey design, coverage, response rate, data quality and lack of coordination among different data collections. It is important that the authorities consider consolidating and building capability within the Ministry to be able to collect, produce and disseminate up-to-date and accurate agriculture statistics in a timely and coherent manner.

Statistics on agriculture households and their characteristics, land use, type and level of agriculture activities, cropping patterns, livestock, forestry, fisheries and farm practices are pre-requisites for agriculture policy and planning. However, most of these statistics are collected in an agriculture census, the first of which was conducted in 1985. The second census was conducted in 2001, focusing on land tenure, land area and utilization, production of principal crops, livestock, equipment and use of fertilizers. It also included the various agricultural activities which most of the households were engaged in. Fourteen years passed before the 2015 TNAC took place.

Important developments and changes have taken place in the agriculture sector over the last 14 years. All these new developments need to be captured in an agriculture census.

# 1.7 2015 TNAC objectives, scope, coverage, methodology and limitations viii

## 1.7.1 Objectives

The 2015 TNAC expected to:

- Provide a benchmark on the structure of agricultural holdings and their main characteristics
- Use the data collected as the basis for a regular system of statistical reporting
- Build up some important village level statistics
- Establish a technical and organizational foundation on which to build a comprehensive and integrated system of food and agricultural statistics
- Provide a framework from which samples can be drawn to study certain aspects of agricultural activities in greater depth
- Provide information derived from community (village) statistics

#### 1.7.2 Scope

In keeping with the census objectives mentioned above, the priority needs of MAFFF, the FAO system of agriculture census and survey classification, the following items were included in the 2015 TNAC:

Household membership demographic and economic information

- Name, gender, age
- Education
- Employment status

# Town allotment ('api kolo)

- Area
- Land tenure
- Land use
- Land location

# Bush allotment ('api 'uta)

- Area
- Method of operation
- Numbers of separate parcels
- Land location
- Land use
- Land tenure

# Crops and trees grown

- Crops/trees currently growing
- Name of crops/trees
- Area planted
- Number and names of plants/crops/trees planted and harvested during the last twelve months
- Number of plants in scattered planting
- Scattered/boundary crops/trees growing on this parcel
- Name and number of scattered crops/trees
- Name and number of boundary crops/trees
- Number of crops/trees

#### Livestock (including dogs and cats)

- Number kept as of the day of visit to the household
- Names of livestock
- Number disposed of in the last twelve months
- Purpose of animal disposal

#### **Fisheries**

- Number of households engaged in fishing activities
- Type of fishing activities
- Main purpose of fishing activity
- Type of fishing method

- Number of trips during the past week
- Use of boats, whether owned/hired/borrowed
- Proportion of fish/other sea products sold
- Means of disposal/selling fish/other sea products

#### Agricultural labour input, income and loan

- Number, age and gender of hired laborers
- Type of labour
- Hours worked in the holding in the last week
- Wages per month if paid worker
- Other benefits received if paid worker
- Industry for other occupation
- Average number of days worked of hired labourers (by gender)
- Average hours worked/day of hired labourers (by gender)
- Proportion of household income derived from agricultural activities
- Access to agriculture loan
- Main source of loan(s)

#### Use of fertilizers, chemicals and equipment

- Use of inorganic/organic fertilizers
- Use of agricultural chemicals
- · Chemicals used
- Types of equipment used
- Number owned
- Whether hired or borrowed

#### Agro-forestry on the holding

- Name and number of trees/shrubs
- Uses of trees/shrubs

#### Handicraft Making

- No of household engaged
- Proportion of raw materials bought
- Proportion of raw materials sold
- Proportion of handicraft sold

Drawbacks that impede agriculture activities

 Type of impediments for each subsector: crop, livestock, fisheries, forestry and handicrafts

# 1.7.3 Coverage

The TNAC 2015 was conducted at the household level and made a complete enumeration of all households residing in Tonga during the period of the census enumeration. About 1,921 households did not respond during the 2015 TNAC, compared to 2,410 during the 2001 Census<sup>ix</sup>. This represented a final response rate of 89% for the 2015 TNAC. Households that have gone abroad and came back after the period of the census-taking and those permanently living in other countries were not included in the survey. (See Summary table 1.1)

Summary table 1.1: Total numbers of households surveyed - 2015

| Island divisions | Households<br>enumerated in<br>2001 TNAC | Households<br>enumerated in<br>2015 TNAC | Households not enumerated in 2015 TNAC | Total<br>Households in<br>2015 |
|------------------|--|--|--|--------------------------------|
| TONGA            | 15,797                                   | 16,122                                   | 1,921                                  | 18,043                         |
| Tongatapu        | 10,610                                   | 11,914                                   | 910                                    | 12,824                         |
| Vava'u           | 2,667                                    | 2,360                                    | 454                                    | 2,813                          |
| Ha'apai          | 1,296                                    | 934                                      | 326                                    | 1,260                          |
| 'Eua             | 854                                      | 644                                      | 219                                    | 863                            |
| Niuas            | 370                                      | 270                                      | 12                                     | 282                            |

#### 1.7.4 Census methodology

In order to prepare for the 2015 TNAC, the Tonga Government in addition to providing budgetary resources from their own funds, sought assistance from the FAO under FAO Technical Cooperation Program (TCP/TON/3403).

The census activities under the TCP project during the eighteen months can roughly be divided into three stages:

#### (a) June to December 2014:

Main activities during this period included the recruitment of the National Project Coordinator, the formation of the of the 2015 TNAC Steering Committee, acquisition of equipment and materials, preparation of census frames and development of census work plan and design of census questionnaire.

During this period, the Lead Technical Officer, Dr. Mukesh Srivastava, undertook his first mission to Tonga to assist the TSD and MAFFF in the above aspects of work. An international consultant, Mr. Chroril Maksum, was also recruited and travelled to Tonga to assist with the design of the questionnaire.

# (b) January to June 2015:

At the beginning of 2015, the project continued with the conduct of data users and producers' workshop, pretest of census questionnaires, start of census publicity, finalization of questionnaires and manuals and designing of data processing system.

The enumeration began on 7<sup>th</sup> April until 30<sup>th</sup> June 2015. For the purpose of the 2015 TNAC, the Kingdom was divided into 5 divisions, 23 districts and 169 villages as provided in the population census. The breakdown by division is shown below:

| Division  | Number of Districts and Villages |
|-----------|----------------------------------|
| Tonga     | 23 districts and 169 villages    |
| Tongatapu | 7 districts and 70 villages      |
| Vava'u    | 6 districts and 43 villages      |
| Ha'apai   | 6 districts and 29 villages      |
| 'Eua      | 2 districts and 15 villages      |
| Niuas     | 2 districts and 12 villages      |

The village was composed of enumeration blocks. Each enumerator was assigned to handle at least one block and was provided with the updated household list from TSD, enumeration guiding map, coding sheet, census questionnaires, instruction manual, summary form and other control form. The enumerator was asked to complete the work in his/her assigned block(s) and was encouraged to give their best effort in undertaking the interview of the respondents.

Each census supervisor was assigned to handle several enumerators. He/she was tasked to guide the enumerators during the first week of the census taking. Then a follow-up supervision was also required from him/her. Then he/she was also expected to do some field checking/editing to facilitate the data processing in the headquarters.

# (c) July to December 2015:

During this period the forms were collected from the field, data was being processed and final report and the thematic paper was also written. The questionnaires for the 2015 TNAC were designed in such a way that data items were efficiently encoded and processed using the software package CSPro. The application was designed using the CAPI concept where all necessary checks were incorporated to allow the Data Entry Operators (DEO) to verify data while doing data entry.

With all the in-build checks, this ensures capturing good quality data efficiently and effectively. The final steps for final editing included:

- Verifying all questionnaires that has been captured. This is done by running frequency statistics on each variable and checking this against the register of data entry and listing of blocks/questionnaires from the census;
- Checking for missing variables from the frequency statistics. Some missing variables were imputed and some were left as it is, for example, values for items like livestock, fish, handicraft, etc.
- Edit check programs were run twice before it was decided to finalise the data.

#### 1.7.5 Data limitations

Like any other census, the 2015 TNAC has its own limitations. These are summarized as follows:

- The 2015 TNAC only covered 89% of the total households in Tonga; 11% of the households were not enumerated.
- The quality of the data collected can be affected by many factors. For example, the concepts and interpretation of questionnaires may not be fully understood by enumerators and respondents. Farmers may not have accurate information due to a lack of proper records of agriculture activities.
- The 2015 TNAC took place at the aftermath of Cyclone Ian which had destroyed a large part of the agriculture sector and the infrastructure for the Ha'apai Region.<sup>x</sup>
- The 2015 TNAC Questionnaire design meant that some of the data was not comparable to 2001. For example, the levels of agriculture activities (subsistence, semi-subsistence and commercial) and the way they were described.
- The 2015 TNAC took place between April and June 2015 whereas the 2001 TNAC took place between October and December 2001, therefore there is variation in

- the data due to seasonality of some of the agriculture activities, such as cropping and fishing.
- In the 2001 TNAC the size of agricultural holding, to be considered as an agricultural holder was more than 1/8 of an acre. The 2015 TNAC included town allotments below 1/8 of an acre. This was done so that agriculture activities in the town allotment could be accounted for.
- Questions on the use of fertilizers were answerable only by "Yes" or "No" and
  questions on agricultural chemicals asked only for the name of the chemical and
  the crops they were used on. Quantities of these agricultural inputs were not
  gathered.
- In the 2015 TNAC, the question on the level of agriculture activities was only
  asked for the fisheries sub-sector and not for the other sub-sectors. Therefore,
  these were determined by the size of the land cultivated, the numbers of livestock
  kept, the number of forest trees grown, and the amount of handicrafts made and
  sold.
- The time allowed for data processing, editing and verification was rather limited and did not allow sufficient time for thorough and in-depth checking of the data.

#### 1.8 2015 Agriculture census main findings

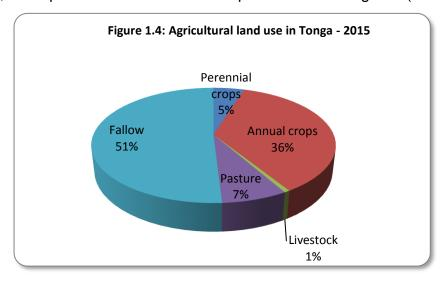
#### 1.8.1 Total bush allotment agricultural land area

The total bush allotment agricultural land area for Tonga was 66,202 acres. In addition, areas used for agriculture activities such as kitchen garden and small livestock in the town allotment were estimated at 204 acres. Agricultural activities in the town allotments will be discussed separately.

Tongatapu has the largest agriculture land area (42,497 acres or 64%); Vava'u (11,549 acres or 17%); Ha'apai (4,501 acres or 7%); 'Eua (4,981 acres or 8%); and Niuas (2,674 acres or 4%).

Fallow land still dominated the agricultural land in Tonga. This was due to many land owners having migrated overseas and not utilizing their land for many years or customary land not being used for agricultural activities. There were also landowners who did not have the resources to cultivate their own land due to factors such lack of finance or lno transportation.

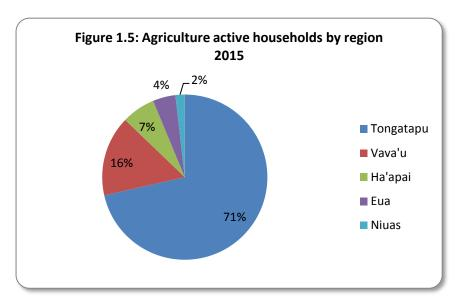
The area lying fallow was 51%. The land being used for annual and perennial crops covered 41%, while pasture and livestock occupied the remaining 8%. (See Figure 1.4)



#### 1.8.2 Agriculture active households

A total of 16,122 households and organisations were enumerated during the 2015 TNAC. About 13,944 or 86% of the total households and organizations enumerated were agriculture active households, while 14% or 2,176 households and organisations were not engaged in any agricultural activity. A household is active in agriculture if it involved in any one of the following activities: cropping, livestock, fishery, forestry, or handicraft activities.

About 9,958 or 71% of the agriculture active households resided in the Tongatapu region followed by the Vava'u region where 2,190 households or 16% live then the Ha'apai region where 915 households or 7% live. About 4% or 615 households lived in the 'Eua region and 2% or 254 households lived in the Niua region. (See Figure 1.5)

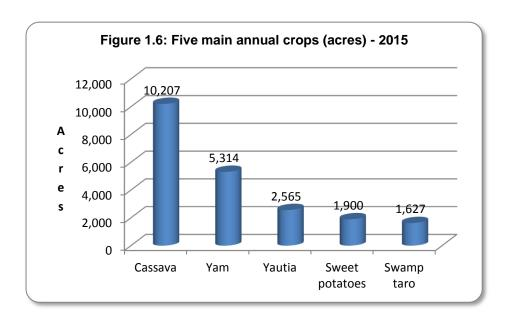


A total of 10,296 households engaged in crop cultivation during 2015; while 12,859 households engaged in livestock; 2,360 households in fishing; 6,151 households in handicraft making and 2,469 households engaged in forestry. Many of these households have engaged in more than one sub-sector, such as growers who may also be raising livestock, thus causing some double-counting in the total number.

#### **1.8.3 Crops**

A total of 10,296 households were engaged in crop cultivation in 2015. The total cultivated land area was recorded at 57,713 acres. Annual and perennial crop cultivation occupied 27,206 acres of agricultural land. This represented 47% of the total cultivated land area. Cassava (manioke) was the largest annual crop cultivated; occupying 10,207 acres (18% of the total cultivated land area). Other crops included yam (ufi) (5,315 acres); yautia (talo futuna) (2,565 acres); sweet potato (kumala) (1,901 acres); and swamp taro (talo Tonga) (1,627 acres). (See Figure 1.6)

Kava plantation (1,257 acres); mulberry (757 acres) and vanilla (632 acres) were the largest perennial crops cultivated during 2015. Vava'u region had the largest area planted with kava; representing 64% (805 acres) of the total area cultivated with kava plantation in Tonga.

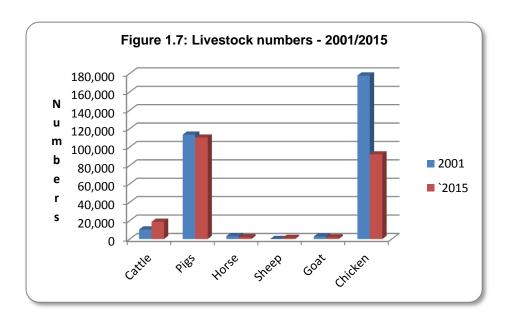


#### 1.8.4 Livestock

A total of 12,859 households engaged in livestock farming during 2015. Pigs continued to be the largest number of animals raised during 2015. The total of 110,310 was similar to the level recorded in 2001. The number of cattle increased by 81% to a total of 18,762 in 2015 compared to 10,354 in 2001. Domestic demand for beef meat has increased not only for daily consumption but also for cultural events such funerals, birthdays and church or community functions.

A total of 1,240 sheep were being raised according to the 2015 Census. This is a major increase when compared to the 2001 Census, where no sheep were recorded. Horse numbers recorded in 2015 were 1,942 compared to 3,255 in 2001. Horse has been a major source of transport to the bush allotments in rural and outer islands. With the availability of other forms of transport in these areas the use of horses for transport has become less important.

Chicken numbers showed a large decline of 48% from 177,829 in 2001 to only 92,071 in 2015. The decline in domestic production of chicken has coincided with a large increase in chicken imports which has more than doubled over the same period. (See Figure 1.7)



#### 1.8.5 Fisheries

A total of 2,360 households in Tonga engaged in fishing activities in 2015. Reef finfish and tuna fishing were the two main types of fishing activities with 1,386 households engaged in reef finfish fishing, while 936 engaged in tuna fishing. Other very common fishing activities included shellfish, lobster and sea cucumber fishing. The Tongatapu and Vava'u regions had the largest number of fisheries households.

# 1.8.6 Forestry<sup>xi</sup>

A total of 2,469 households engaged in forestry activity. Most of the forest trees grown were for building purposes or because of the high value in the market for sandalwood. A total of 344 households or 14% engaged in forestry mainly for commercial purposes. About 64% of the commercial forestry households lived in the Vava'u region. Many of them were sandalwood growers. 'Eua and Tongatapu also had some commercial forestry households.

#### 1.8.7 Handicraft

A total of 6,151 households engaged in handicraft activity. Over 50% of those households engaged in handicraft activity are for subsistence purposes only or only sell their handicrafts occasionally. Over 80% of the households in the Niuas engaged in handicraft-making activities.

#### 1.9 Conclusion

The 2015 TNAC showed that the majority of households in Tonga continued to engage in agricultural activities, with over 80% or 13,944 households and organizations engaged in one or more of the agriculture activities, namely cropping, livestock, fisheries, handicrafts and forestry.

The main purpose of household engagement in agriculture continued to be subsistence and semi-subsistence. Overall, about 5% of the agriculture active households engaged in commercial agriculture activities while 95% still engaged in subsistence and semi-subsistence agriculture activities.

Agriculture land area continued to be dominated by fallow land with over 50% remained fallow during the 2015 TNAC. The main reasons for land not being cultivated were land owners who have migrated overseas or land left fallow due to customary or cultural reasons.

The next chapter will analyse the structure of agriculture holdings.

#### 2. STRUCTURE OF AGRICULTURE HOLDINGS

#### 2.1 Overview

The purpose of this chapter is to report on the structure of the agriculture holdings in Tonga. An agriculture holding is defined as an economic unit of agricultural production, under single management comprising all livestock kept and all land used wholly or, partly for agricultural production purposes, without regard to title, legal form or size.

For the 2015 TNAC, agriculture holding refers to bush allotment holdings only. Questions were asked on agriculture activities in the town allotment holdings but this will be analysed separately. This chapter also discusses the agriculture land tenure system; agriculture land use patterns and the average agriculture land<sup>xii</sup> area available per agriculture active household in Tonga. Landholdings may consist of one or more parcels, located in one or more separate areas.

# 2.2 Bush allotment holdings<sup>xiii</sup>

The total land area with bush allotment holdings in Tonga was recorded at 70,050 acres. Tongatapu has the largest bush allotment land area (43,910 acres) followed by Vava'u region (13,368 acres), Ha'apai region (4,698 acres), 'Eua region (5,355 acres) and Niua regions (2,720 acres).

A total of 8,708 households owned or had access to bush allotments through short or long-term lease arrangements. Over 95% of these household operated their holding individually; while only 5% were operated either by family or in partnership with another person.

The average area of a bush allotment per household for Tonga was 8 acres. The Niua region had the largest area of bush allotment per household which was 12 acres. Ha'apai region had the smallest average area of bush allotment per household which was only 6 acres. Tongatapu region had an average of 7.9 acres per household; 'Eua region had 10 acres per household and the Vava'u region had 8.9 acres per household. (See Summary table 2.1)

Summary table 2.1: Households with own/access to bush allotment holdings - 2015

| Island divisions | Nos. of<br>households<br>with bush<br>allotments | Total area of bush allotments (acres) | Average area of bush allotment per household (acres) | Proportion of<br>household<br>with bush<br>allotment (%) |
|------------------|--|---------------------------------------|--|--|
| TONGA            | 8,708  | 70,050                                | 8.0  | 54%  |
| Tongatapu        | 5,538  | 43,910                                | 7.9  | 46%  |
| Vava'u           | 1,624  | 13,368                                | 8.9  | 69%  |
| Ha'apai          | 789  | 4,698                                 | 6.0  | 84%  |
| 'Eua             | 533  | 5,355                                 | 10.0   | 83%  |
| Niuas            | 224  | 2,720                                 | 12.0   | 83%  |

The proportion of households owning bush allotments<sup>xiv</sup> in the kingdom of Tonga was 54%. Tongatapu region had the lowest proportion of households with owned bush allotments (46%) while the Ha'apai region had the largest proportion with bush allotment. The other regions were Vava'u (69%); 'Eua (83%) and the Niuas (83%). The low rate of bush allotment ownership in Tongatapu reflected the growing problem of overpopulation in the main island. About 75% of Tonga's population<sup>xv</sup> resides in Tongatapu. Many who have migrated from the outer islands do not own bush allotments in the main island. Increase number of households leasing bush allotments is an indication of a growing number of households who do not own any bush allotment in the main island.

#### 2.2.1 Number and size of parcels

There was a total of 12,195 bush allotment parcels for the whole of Tonga. A total of 7,554 parcels (62%) were in the main island of Tongatapu. Vava'u region had 2,468 parcels (20%); Ha'apai region had 1,028 parcels (8%); 'Eua region had 798 parcels (6%); and the Niua region had 347 parcels (4%).

The parcel size ranged between 1-9.99 acres and 50-100 acres. A total of 9,820 parcels (81%) had parcel size that ranged between 1-9.99 acres. This reflected the legal right ofr all males over 16 years to own a bush allotment with a maximum size of 8 acres. A total of 1,922 parcels (15%) were less than 1 acre. A total of 338 parcels (3%) ranged between 10-19.99 acres; 95 parcels (0.7%) ranged between 20-49.99 acres; 14 parcels (0.2%) ranged between 50-99.99 acres; and 6 parcels (1%) were 100 acres or more.

There were a total of 8,708 households who owned or had access to bush allotments giving an average of 1.4 parcels per household with bush allotments.

# 2.3 Agriculture land

Total agriculture land includes land area with crop cultivation (annual and perennial); livestock; pasture; temporary and fallow land. The difference between agriculture land area and bush allotment land area is that bush allotment land also includes land used for residential housing; farm houses and land reserved for customary or cultural purposes.

# 2.3.1 Agriculture land area (bush allotment only)<sup>xvi</sup>

The total agriculture land area for Tonga was recorded at 66,202 acres. Tongatapu had the largest agriculture land area (42,497 acres); Vava'u (11,549 acres); Ha'apai (4,501 acres); 'Eua (4,981 acres); and the Niuas (2,674 acres). (See Table 2.2)

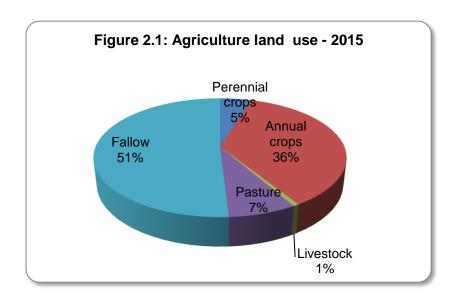
The average agriculture land area per agriculture active household\*vii was 4.7 acres for Tonga. Tongatapu region had the lowest average agriculture land area per agriculture active household of 4.3 acres; Vava'u region had 5.3 acres; Ha'apai region had 4.9 acres and the 'Eua region had an average of 8.0 acres. The Niuas had the highest average agriculture land area per agriculture active household which was recorded at 10.5 acres. (See Summary table 2.2)

Summary table 2.2: Agriculture land area by region (acres) - 2015

| Island<br>division | Total number of agriculture active households | Total<br>agriculture land<br>area (acres) | Average<br>area per<br>household |  |
|--------------------|---|---|----------------------------------|--|
| TONGA              | 13,944  | 66,202                                    | 4.7                              |  |
| Tongatapu          | 9,963   | 42,497                                    | 4.3                              |  |
| Vava'u             | 2,191   | 11,549                                    | 5.3                              |  |
| Ha'apai            | 916   | 4,501                                     | 4.9                              |  |
| 'Eua               | 620   | 4,981                                     | 8.0                              |  |
| Niuas              | 254   | 2,674                                     | 10.5                             |  |

#### 2.4 Agriculture land use

Total agriculture land area for Tonga was recorded at 66,202 acres. Fallow land took up 33,717 acres or 51% of the total agriculture land area in Tonga. Annual crops occupied 23,999 acres (36%); pasture land occupied 4,858 acres (7%); perennial crops occupied 3,207 acres (5%); and livestock occupied 421 acres (1%). (See Figure 2.1)



The Niua region had the largest share of fallow land which took up 72% of its total agriculture land. This reflected the fact that many people from the Niuas have left the islands to destinations such as Tongatapu and overseas.

# 2.5 Agriculture land tenure

Land tenure in Tonga was classified into four main categories: own land; short term lease; long-term lease and others. The "others" category included households who used their extended family's land free of charge. Some households also operated other people's land for group production (toutu'u) in return to some of the yield from the production.

Agriculture land area for Tonga spread over 12,195 parcels. About 5,454 parcels or 45% of the total parcels were owned by the households themselves. These households with their owned bush allotment were land inherited by the eldest son. It is part of the Tonga Land Act that every male over the age of 16 years old is entitled to 8 acres of bush allotment. Shortage of land and the fast growth of the Tongan population mean the government may not be able to continue to meet this legal requirement, especially in the main island of Tongatapu.

About 5,528 parcels or 46% were bush allotments accessed through "other" arrangements such as land belonging to another member of the extended family who is overseas; or land belonging to the chief of the village who rented it out in return for some of the yield from the production in that land. This is a very common practice in Tonga

where many households do not own a bush allotment but arrange with friends, extended family member and even village chiefs to cultivate their land in return for some of the yield.

About 1,213 parcels or 9% of the total bush allotment parcels were accessed through short and long-term lease arrangements. Some of these parcels were used for toutu'u.

## 2.6 Town allotment holdings

A total of 16,032 households in Tonga have access to town allotments either through ownership, short and long term lease or through other informal arrangements. There is a total of 17,307 town allotment parcels giving each household, who own town allotments, an average of 1.1 town allotments. About 11,832 households with their own town allotment resided in Tongatapu. The other regions were: Vava'u about 2,360 households, Ha'apai 931 households, 'Eua 643 households and the Niua 266 households with town allotment holdings.

#### 2.6.1 Town allotment land tenure

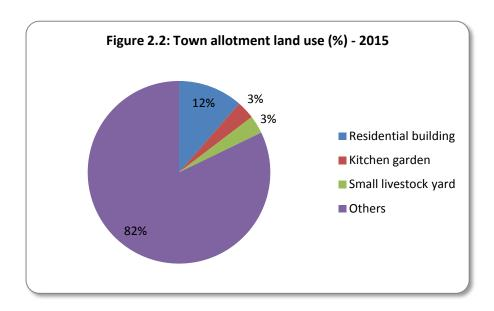
About 12,015 or 69% of the total town allotments holdings were owned by the households, 877 or 5% were held through short or long-term lease and the other 26% were held through other sort of arrangements, such as informal arrangements between members of the same extended families. (See Summary table 2.3)

Summary table 2.3: Town allotments - nos. of parcel by type of land tenure - 2015

|                     | Households           |                       | Type of land tenure (nos. of p |                           | s. of parcels)     |
|---------------------|----------------------|-----------------------|--------------------------------|---------------------------|--------------------|
| Island<br>divisions | with town allotments | Numbers<br>of parcels | Owned                          | Short and long-term lease | Other arrangements |
| TONGA               | 16,032               | 17,307                | 12,015                         | 877                       | 4,415              |
| ongatapu            | 11,832               | 12,502                | 8,253                          | 541                       | 3,708              |
| Vava'u              | 2,360                | 2,598                 | 1,980                          | 240                       | 378                |
| Ha'apai             | 931                  | 1,055                 | 865                            | 70                        | 120                |
| 'Eua                | 643                  | 827                   | 710                            | 26                        | 91                 |
| Niuas               | 266                  | 325                   | 207                            | -                         | 118                |

#### 2.6.2 Town allotment land use

Total town allotment holdings covered a land area of over five thousand acres. About 82% of town allotments land areas are classified as "others" which are mainly areas without any building or garden at all. Another 12% is occupied with residential buildings and 6% is occupied with either livestock or kitchen gardens. (See Figure 2.2)



A total of 202 acres is estimated to have been taken up by kitchen gardens and small livestock yards in the town allotments. These types of agriculture activities in the town allotments are becoming a common practice in Tonga with the growing number of households not having access to bush allotments. It is also a cost saving, in terms of time and transport, to have your own kitchen garden and small livestock yard in the town allotment rather than traveling to the bush allotment.

#### 2.7 Conclusion

Tonga's agriculture land is still dominated by fallow land which indicated that there is still a lot of opportunities for agriculture development in Tonga if these land were utilized more efficiently. A smaller proportion of households owned bush allotments in Tongatapu and Vava'u regions as compared to regions such as Ha'apai, 'Eua and the Niuas. This reflected the high rate of urban migration where many of the people in the outer-islands have migrated to the main island, especially the urban area of Tongatapu.

Agriculture activities in the town allotment holdings is becoming a very common practice in Tonga which is expected to increase with less people owning or accessing bush allotments. This practice is also a cost saving in terms of transport and time saved on travel to and from the bush allotment.

The next chapter will be an analysis of the level of agriculture activities in Tonga.

### 3. LEVELS OF AGRICULTURE ACTIVITIES

### 3.1 Overview

The purpose of this chapter is to analyse the agriculture active households and their level of agriculture activities. A household is active in agriculture if it is involved in some of the following activities: cropping; livestock; fishery; forestry or handicraft. The level of agriculture activity is classified into: subsistence; semi-subsistence; and commercial<sup>xviii</sup>.

The five main types of household agriculture activities were: cropping; livestock; fishery; forestry and handicraft making. The analysis in this chapter is based on the number of agriculture active households and their level and type of agriculture activities.

## 3.2 Agriculture active households

A total of 16,122 households and organisations were enumerated during the 2015 TNAC. Of these, 13,944 households and organizations (86%) were agriculturally active; 13,936 households and 8 organisations. A household is active in agriculture if it can be classified into any one of the following activities: cropping, livestock, fishery, forestry or handicraft.

The Tongatapu region has the largest number of agriculture active households accounting for 71% (9,963 households) of the total agriculture active households in Tonga. This is followed by Vava'u which accounted for 16% (2,191 households); Ha'apai accounted for 6% (916 households); 'Eua accounted for 5% (620 households) and the Niuas accounted for the remaining 2% (254 households). Of the 10 organisations that were enumerated, 8 organisations were reported as agriculture active, with the majority located in the Tongatapu region. (See Summary table 3.1)

In the Tongatapu region, about 42% of the total agriculture households reside in the two urban districts of Kolofo'ou and Kolomotua. The remaining 58% live in rural districts of Vaini (19%), Tatakamotonga (11%), Lapaha (12%), Nukunuku (11%) and Kolovai (5%).

Summary table 3.1: Number of agriculture active households/organizations - 2015

| Island<br>divisions | Total<br>households<br>in Tonga | Total<br>agriculture<br>active<br>households /<br>organisations | Total<br>agriculture<br>active<br>households | Total<br>agriculture<br>active<br>organisations |
|---------------------|---------------------------------|---|--|---|
| TONGA               | 16,122                          | 13,944  | 13,936                                       | 8   |
| Tongatapu           | 11,914                          | 9,963   | 9,958  | 5   |
| Vava'u              | 2,360                           | 2,191   | 2,190  | 1   |
| Ha'apai             | 934                             | 916   | 915  | 1   |
| 'Eua                | 644                             | 620   | 619  | 1   |
| Niuas               | 270                             | 254   | 254  | 0   |

In the Vava'u region, 36% of the total agriculture households reside in Neiafu; Pangaimotu (8%); Hahake (15%); Leimatu'a (18%); Hihifo (16%) and the outer islands (7%). In the Ha'apai region, 36% of the agriculture households reside in Pangai; Foa (21%); Lulunga (14%); Mu'omua (10%), Ha'ano (9%) and 'Uiha (11%). In the the 'Eua region, 56% reside in 'Eua Motu'a and 44% reside in 'Eua Fo'ou. In the Niuas, 61% reside in Niuatoputapu and 49% in Niuafo'ou.

## 3.3 Level of agriculture activities

A large proportion of the agriculture active households engaged in either subsistence or semi-subsistence activities with only a small proportion engaged in commercial agriculture activities. In the 2015 TNAC, assessment of the level of agriculture activities (subsistence, semi-subsistence or commercial) was based on household levels of agriculture activity in any of the sub-sectors (cropping; livestock; fisheries; forestry; and handicrafts).xix It was not possible to make any cross tabulation due the method used to define subsistence; semi-subsistence and commercial agriculture activities. In addition, one household may have been involved in one or more level of agriculture activities.

#### 3.3.1 Subsistence and semi-subsistence households

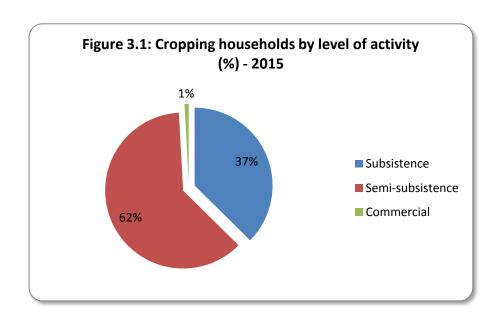
The majority of the agriculture active households were engaged in either subsistence or semi-subsistence activities with only a few households engaged in commercial activities. This situation applied to households' activities in all the subsectors: cropping, livestock, fisheries, forestry; and handicrafts.

Summary table 3.2: Agriculture active households in subsistence sector<sup>xx</sup> - 2015

| Island divisions | Cropping | Livestock | Fisheries | Forestry | Handicrafts |
|------------------|----------|-----------|-----------|----------|-------------|
| TONGA            | 3,849    | 3,443     | 1,267     | 577      | 2,655       |
| Tongatapu        | 2,331    | 2,730     | 376       | 296      | 1,345       |
| Vava'u           | 1,052    | 400       | 590       | 154      | 835         |
| Ha'apai          | 280      | 171       | 149       | 1        | 265         |
| 'Eua             | 91       | 107       | 28        | 112      | 137         |
| Niuas            | 95       | 35        | 124       | 14       | 73          |

## **3.3.1.1 Cropping**

A total of 10,296 households and organizations engaged in crop cultivation during 2015. A large proportion of these households engaged either in subsistence or semisubsistence crop cultivation with only a few engaged in commercial crop cultivation. About 37% (3,849 households) engaged in subsistence crop cultivation and 62% (6,358 households) engaged in semi-subsistence crop cultivation. (See Figure 3.1)



In the Tongatapu region, a total of 6,667 households engaged in crop cultivation in 2015, with the largest proportion (99%) engaged in either subsistence or semi-subsistence. About 2,331 households (35%) engaged in subsistence crop cultivation and 4,272 households (64%) in semi-subsistence crop cultivation.

The largest number of subsistence growers in the Tongatapu region live in the Vaini district (708 households), followed by Kolomotu'a district (405 households) and Tatakamotonga district (344 households). The largest number of semi-subsistence growers live in Vaini district (913 households) followed by Nukunuku district (790 households) and Lapaha district (693 households). The largest numbers of commercial growers live in the Tatakamotonga district (20 households); followed by Vaini district (15 households) and Lapaha district (12 households).

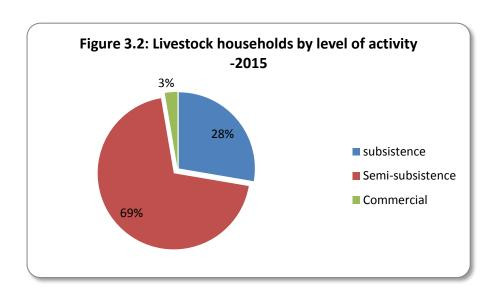
In the Vava'u region, a total of 2,331 households engaged in crop cultivation with most of them engaged in either subsistence or semi-subsistence crop cultivation. About 1,052 households (52%) engaged in subsistence crop cultivation and 946 households (47%) in semi-subsistence crop cultivation. Only 1% engaged in commercial crop cultivation.

In the Ha'apai region, there were 824 households engaged in crop cultivation; of which 543 households (65%) were involved in semi-subsistence crop cultivation and 280 households (34%) in subsistence crop cultivation. Again only 1% engaged in commercial crop cultivation.

In the 'Eua region, a total of 514 households engaged in crop cultivation; with 421 households (82%) in the semi-subsistence sector and 91 households (17%) in the subsistence sector. In the Niuas, a total of 254 households engaged in crop cultivation with 156 households (61%) engaged in semi-subsistence; 98 households (38%) in subsistence crop cultivation; and only 1% in commercial crop cultivation.

### 3.3.1.2 Livestock

A total of 12,859 households engaged in livestock farming with the majority residing in the Tongatapu region followed by the Vava'u region, the Ha'apai region then the 'Eua region and the Niuas. A total of 3,443 households engaged in subsistence livestock activities; 9,257 households engaged in semi-subsistence and only 159 households engaged in commercial livestock farming. (See Figure 3.2)

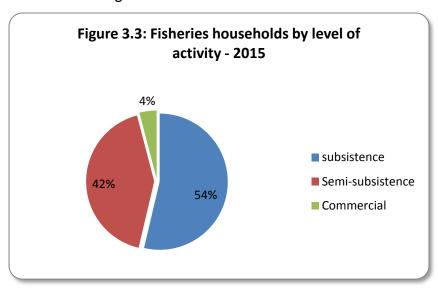


### 3.3.1.3 Fisheries

A total of 2,360 households engaged in fisheries with 2,264 households (96%) engaged in the subsistence and semi-subsistence sectors. (See Figure 3.3)

A total of 1,267 households engaged in subsistence fisheries with 590 households or 47% residing in the in the Vava'u region. It is interesting to note that most of these subsistence households resided in the Neiafu, Hahake and Hihifo districts and only a few in the outer island districts.

Tongatapu region had the second largest subsistence fisheries households (376) followed by Ha'apai region (149); Niuas (124) and 'Eua region (28). Subsistence fishing households in Tongatapu spread throughout the districts and were not concentrated in a few districts like the Vava'u region.



A total of 997 households (42%) engaged in semi-subsistence fisheries. A total of 520 households (52%) resided in the Tongatapu region; 236 households (24%) in the Vava'u region; 165 households (17%) in the Ha'apai region; 41 households (4%) in the Eua region; and 35 households (3%) in the Niuas region.

## **3.3.1.4 Forestry**

A total of 2,469 households engaged in forestry with 577 households (23%) in the subsistence sector and 1,548 households (63%) in the semi-subsistence sector.

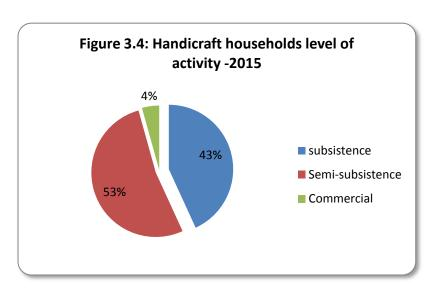
Of the 577 households engaged in subsistence fisheries, 296 households were in the Tongatapu region; 154 households in the Vava'u region and 112 households in the 'Eua region, with only 14 households in the Niuas and one household in the Ha'apai region.

About 52% of the households engaged in subsistence forestry in Tongatapu live in the Nukunuku, Tatakamotonga and Lapaha districts. In the Vava'u region 45% of the households in this sector reside in the capital of Vava'u, Neiafu. In the 'Eua region, about 90% of the households lives in the district of 'Eua Motu'a.

Semi-subsistence forestry households spread out to the Tongatapu region (43%), Vava'u region (37%) and 'Eua region (18%). A lot of these households are engaged in growing sandalwood trees for sale.

#### 3.3.1.5 Handicraft

A total of 6,151 households engaged in handicraft making of which 2,655 households (43%) were engaged in subsistence handicraft making; 3,230 households (53%) in semi-subsistence; and 266 households in commercial handicraft making (6%). A large number of households engaged in semi-subsistence handicrafts were producing tapa and woven mats mainly for cultural events but also for sale. (See Figure 3.4)



The Tongatapu region had the largest number of subsistence and semi-subsistence handicraft making households, a total of 3,290 households. The Vava'u region had 1,337 households engaged in subsistence and semi-subsistence handicraft making.

The Ha'apai region had a total of 670 households engaged in subsistence and semisubsistence handicraft making. The 'Eua region had 381 households and the Niuas had 207 households were active in subsistence and semi-subsistence handicraft making.

Summary table 3.3: Agriculture active households in the semi-subsistence sector - 2015

| Island divisions | Crop  | Livestock | Fisheries | Forestry | Handicraft |
|------------------|-------|-----------|-----------|----------|------------|
| TONGA            | 6,358 | 9,257     | 997       | 1,548    | 3,230      |
| Tongatapu        | 4,272 | 6,286     | 520       | 663      | 1,945      |
| Vava'u           | 946   | 1,638     | 236       | 577      | 502        |
| Ha'apai          | 543   | 668       | 165       | 9        | 405        |
| 'Eua             | 421   | 476       | 41        | 280      | 244        |
| Niuas            | 176   | 189       | 35        | 19       | 134        |

Handicraft making is a main source of income for many households especially in the rural areas and outer islands. Handicraft making households in the Niuas tend to specialize in growing and weaving mats from kie Tonga (white pandanus).

## 3.3.2 Commercial agriculture active households

Only a small proportion of the agriculture active households were engaged in commercial activities. Only 89 households in the crop sub-sector were operating commercially; 329 households in the livestock sub-sector; 96 households in the fisheries sub-sector; 344

households in the forestry sub-sector; and 266 households in the handicraft sub-sector. Majority of these commercial operators lived in the Tongatapu region except for forestry operators who were mainly in the Vava'u region.

Summary table 3.4: Agriculture households in the commercial sector - 2015

| Island<br>division | Crops | Livestock | Fishery | Forestry | Handicrafts |
|--------------------|-------|-----------|---------|----------|-------------|
| TONGA              | 89    | 329       | 96      | 344      | 266         |
| Tongatapu          | 74    | 246       | 84      | 111      | 191         |
| Vava'u             | 8     | 41        | 9       | 222      | 39          |
| Ha'apai            | 1     | 21        | 3       | 0        | 17          |
| 'Eua               | 2     | 20        | 0       | 3        | 15          |
| Niuas              | 4     | 1         | 0       | 8        | 4           |

#### 3.4 Conclusion

According to the 2015 TNAC, subsistence and semi-subsistence agriculture activities continued to dominate agriculture activities in Tonga for all the main subsectors, namely, cropping, livestock, fisheries, forestry, and handicrafts. On average, over 95% of the agriculture active households in Tonga engaged mainly in subsistence and semi-subsistence agriculture activities.

Many agriculture active households reported that one of the main purposes for their agriculture activity is to meet their social obligations such as funerals, weddings, birthdays, church conferences and other community or extended family events.

In the 2015 TNAC, crop cultivation and raising livestock were the main subsistence and semi-subsistence agriculture sub-sector activities. Food security was one of the main reasons for farmers' continued engagement in crop cultivation and livestock farming. Livestock and forestry are the main commercial activities.

The next chapter is an analysis of the demography of members of the agriculture active households.

### 4. DEMOGRAPHY

#### 4.1 Overview

This chapter analyses the demography of the agriculture active population, which included all those people who lived in the 13,944 agriculture active households in Tonga. The analysis will include age; gender; employment status and main source of income. Head of household will also be looked at.

# 4.2 Total agriculture population, gender and age

A total of 82,353 people lived in the 13,936 agriculture active households in Tonga or an average of 6 people per household during the 2015 census. The average number of people per household varied slightly between the five main regions with Tongatapu and 'Eua regions having 6 people per household while Vava'u, Ha'apai and Niua regions had 5 people per household. Tongatapu region had the highest reflecting the high concentration of the total population in that region. (See Summary table 4.1)

Summary table 4.1: Members of agriculture active households - 2015

| Island divisions | Total  | Male   | Female |
|------------------|--------|--------|--------|
| TONGA            | 82,353 | 41,016 | 41,337 |
| Tongatapu        | 60,537 | 30,090 | 30,447 |
| Vava'u           | 11,990 | 5,991  | 5,999  |
| Ha'apai          | 4,918  | 2,464  | 2,454  |
| 'Eua             | 3,561  | 1,774  | 1,787  |
| Niuas            | 1,347  | 697    | 650    |

### 4.3 Geographical distribution

The majority of the agriculture active population resided in the main island of Tongatapu (60,537 people or 74%); followed by Vava'u region (11,990 people or 14%); Ha'apai region (4,918 people or 6%); 'Eua region (3,561 people of 4%) and the Niuas (1,347 people or 2%). This is in line with the total Tongan population geographical distribution, where about 75% of the total population is in the main island. The gender for the agriculture active population was equally distributed between female and male, both at national and regional levels.

Over 41% or 33,618 people lived in urban areas such as the districts of Kolofo'ou and Kolomotu'a in Tongatapu, Neiafu district in Vava'u and Pangai district in the Ha'apai

region. This demonstrated that the agriculture active population was not concentrated only in rural areas. Many lived in urban districts and commuted to their bush allotments.

In terms of age, 35% or 29,111 household members were below 15 years old. About 55% or 45,632 people were between the age of 15 and 59 years old. The remaining 10% or 7,510 people were over the age of 60 years old. This age distribution was seen in all the five main regions, where 35% of the regional population was aged below 15 years old. Tonga has a young population which indicated the need to plan for more jobs when this young population enters the job market.

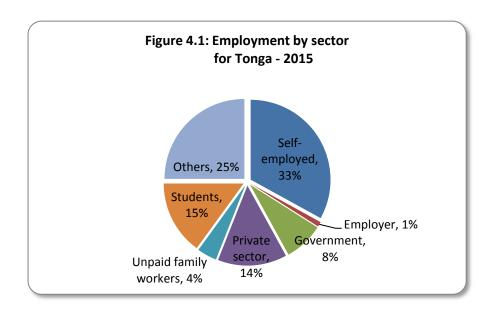
## 4.4 Employment status

There were 53,279 agriculturally active household members that were aged15 years old and over. About 21,751 people or 41% were either inactive or not in the labour force during the 2015 census while 31,528 people or 59% were active in the labour force. Those inactive in the labour force included people who were retired, students or housewives. About 25, 898 people or 49% of the agriculture active labour force were male and 27,381 or 51% were female. (See Summary table 4.2)

Summary table 4.2: Agriculture active workforce by gender – 2015

| Island    | Total agriculture active workforce by gender - 2015 |        |     |        |     |  |  |
|-----------|---|--------|-----|--------|-----|--|--|
| divisions | Total   | Ma     | le  | Female |     |  |  |
|           |   | nos.   | %   | nos.   | %   |  |  |
| TONGA     | 53,279  | 25,898 | 49% | 27,381 | 51% |  |  |
| Tongatapu | 39,320  | 19,117 | 49% | 20,203 | 51% |  |  |
| Vavaú     | 7,656   | 3,685  | 48% | 3,971  | 52% |  |  |
| Ha'apai   | 3,155   | 1,542  | 49% | 1,613  | 51% |  |  |
| 'Eua      | 2,247   | 1,102  | 49% | 1,145  | 51% |  |  |
| Niuas     | 901   | 452    | 50% | 449    | 50% |  |  |

Of the 31,528 people active in the labour force, about 17,666 or 56% were self-employed. About 7,213 people or 23% were employed in the private sector while 4,199 people or 13% were employed by others. About 1,919 people or 6% were unpaid family workers and 531 people or 2% managed their own businesses. This can be compared to the figures for all of Tonga (See Figure 4.1)



In terms of self-employed workers, Niua region had the highest proportion of its total workforce being self-employed (61% or 551 people). This indicated that, with fewer jobs available, many people created their own small business to help them earn a living in the outer islands. In the Ha'apai region over 50% of the agriculture active labour force worked on their own. In the Vava'u region 42% of its labour force was self-employed, and in the 'Eua region 36% of its labour force was self-employed. The Tongatapu region had more job opportunities available in the private, semi-government and government sectors and had the lowest proportion of self- employed workers, 29%.

In terms of working in government and private sectors, the Tongatapu region had the largest proportion of its agriculture active labour force working in these two sectors; with 18% working in government and 9% working in the private sector. This is due to many of the government services being located in the main island of Tongatapu. In contrast, the Ha'apai region had the lowest proportion working in these two sectors, less than 1% working in the private sector and just over 4% in the government sector. The Niua region had the second largest proportion of workers in government, 8% or a total of 75 workers.

### 4.5 Educational level

Members of the agriculture active households were literate with 89% having some education. Only 11% did not have any form of education. A total of 48,343 people or 59% were currently in secondary education; 14,132 people or 17% were in primary education; 5,674 people or 7% were in post secondary education; 3,114 people or 4% were in

tertiary education; 1,495 children were in pre-schools and another 717 people (1%) were in some other educational institutions.

The 'Eua region had the lowest proportion of members with no education at all, 9% compared to the Vava'u and Ha'apai regions,10% and the Tongatapu and Niua regions with 11% of its agriculture active members with no education.

The Tongatapu region had the highest proportion of members with tertiary education, 4%. The Vava'u region had 3%, the Ha'apai and 'Eua regions each had 2%. The Niua region had only 1% of its agriculture active members with tertiary education.

## 4.6 Sectors of employment

There were six main sectors of employment for the agriculture active workforce: agriculture, forestry and fishing; manufacturing; services activities; education; construction; and public administration. 11,114 people or 34% of the agriculture active workforce were employed in the agriculture, forestry and fishing. 6,089 people or 19% were employed in the manufacturing sector, 3,760 or 12% in other service activities, another 1,544 or 5% in the education sector and 1,146 people or 4% in professional science and technical activities. 1,096 people or 3% were in public administration and the remaining 23% were spread throughout other sectors of the economy, such as financial, health and social sector, arts, entertainment and recreation.

Of the 11,114 people employed in the agriculture sector, 88% were male and only 12% were female. This reflected the predominance of males in the agriculture sector.

## 4.7 Head of agriculture active households

Of the total 13,936 agriculture active households, 81% or 11,290 households were headed by males, while 19% or 2,646 households were headed by females. (See Summary table 4.3)

'Eua region had the highest proportion of agriculture active households with female heads at 21%. In the 'Eua Fo'ou district 25% of the agriculture active households were headed by females. The Tongatapu region had 20%. The Vava'u region had 15%, Ha'apai region had 16% and the Niua region had 13%.

Summary table 4.3: Gender of head of agriculture active households - 2015

| Island<br>divisions | Agriculture active households | Male   | Female | % female<br>headed<br>households |
|---------------------|-------------------------------|--------|--------|----------------------------------|
| TONGA               | 13,936                        | 11,290 | 2,646  | 19%                              |
| Tongatapu           | 9,958                         | 7,951  | 2,007  | 20%                              |
| Vava'u              | 2,190                         | 1,857  | 333    | 15%                              |
| Ha'apai             | 915                           | 769    | 146    | 16%                              |
| 'Eua                | 619                           | 491    | 128    | 21%                              |
| Niuas               | 254                           | 222    | 32     | 13%                              |

About 42% of the agriculture active household members were children of the head of the households while 14% were grandchildren. Over 12% were spouses of the head of households, 10% were relatives of the households and 1% was parents of the head of household. This reflected the strong presence of extended family living in the agriculture active households where a range of members of the extended family still live under one roof.

#### 4.8 Conclusion

There was an average of five or six people per agriculture active household in Tonga. 35% of these are less than 15 years old. This corresponds to Tonga's population age structure. Agriculture active households contain many young people. 59% of the household members were currently in secondary school, another 17% in primary school. Only 11% of household members did not have any education. 4% had tertiary level education.

The agriculture active population was distributed evenly between urban (41%) and rural areas of Tonga, with a high proportion (75%) living in Tongatapu. This also reflects Tonga's total population distribution.

The lifestyle in the agriculture active households reflected a very strong presence of extended family ties where parents still live with children over the age of 18 years old, grandchildren and grandparents. 81% of the households were headed by males.

A large proportion of the agriculture active workforce was self-employed. 34% are employed in agriculture, fishery and forestry. Of these, 88% are males. Manufacturing, government and private sectors were the other major source of jobs especially in the Tongatapu region.

The next chapter is an analysis of the crop cultivation activities.

## 5 CROPS

### 5.1 Overview

The purpose of this chapter is to analyse the total cultivated land area<sup>xxi</sup>; the type of crops cultivated; and the method and type of planting. Crop cultivation included crops that were cultivated in the last 12 months and still growing on census day. Crops harvested are those that were harvested during the last twelve months prior to the census day. A total of 10,296 households engaged in crop cultivation in 2015.

## 5.2 Total cultivated land area

The total cultivated land area was recorded as 57,611 acres comprising of 57,509 acres (99.8%) from bush allotment holdings and 102 acres (0.2%) from town allotment holdings. A large proportion of the cultivated land area was land lying fallow for less than five years (25,445 acres); followed by annual crop cultivated land (23,999 acres); perennial crop cultivated land (3,207 acres); and pasture land (4,858 acres). Kitchen gardens within the town allotment occupied 102 acres. (See Summary table 5.1)

Summary table 5.1: Cultivated land use (acres) – 2015

| Island    | Total cultivated   |                | Town<br>allotment<br>cultivated<br>land use |                           |                   |     |
|-----------|--------------------|----------------|---|---------------------------|-------------------|-----|
| divisions | land area<br>acres | Annual<br>crop | Perennial crop                              | Fallow<br>land<br>(<5yrs) | Kitchen<br>garden |     |
| TONGA     | 57,611             | 23,999         | 3,207                                       | 4,858                     | 25,445            | 102 |
| Tongatapu | 39,253             | 18,148         | 1,163                                       | 3,885                     | 16,006            | 51  |
| Vava'u    | 8,989              | 2,424          | 1,343                                       | 571                       | 4,636             | 15  |
| Ha'apai   | 4,129              | 1,643          | 158   | 43                        | 2,277             | 8   |
| 'Eua      | 4,084              | 1,160          | 443   | 351                       | 2,114             | 15  |
| Niuas     | 1,156              | 624            | 100   | 8                         | 412               | 12  |

The Tongatapu region has the largest cultivated land area which was 39,253 acres or 68% of the total cultivated land area. This was followed by Vava'u region which had 8,989 acres (16%); Ha'apai region had 4,129 acres (7%); 'Eua region had 4,084 acres (7%) and the Niuas had 1,156 acres (2%).

Operating kitchen gardens in the town allotment has become a common practice with many Tongan households who grow vegetables, plantain or green leaves at their backyard. In addition, there are a lot of fruit trees such as breadfruit, pawpaw, banana and plantain trees grown in the town allotments. This is very efficient method of farming as it saves time from travelling as well as cost of transportation.

## 5.3 Annual crop cultivation

Annual crops are crops with less than a one-year growing cycle. A total of 23,999 acres were cultivated with annual crops during 2015. The Tongatapu region had the largest annual crop land area occupying 18,148 acres (76%) of the total cultivated land area. This was followed by Vava'u region which had 8,989 acres (10%); followed by the Ha'apai region which had 1,643 acres (6%); the 'Eua region with 1,160 acres (5%) and the Niuas had 624 acres (3%).

The five most common annual crops cultivated during 2015 were cassava (manioke), yam (ufi), yautia (talo futuna), sweet potato (kumala) and swamp taro (talo Tonga). Areas planted with cassava and sweet potatoes increased in 2015 when compared to 2001, while areas planted with yautia, yam and swamp taro declined. Cassava plantations occupied the largest area of annual crop plantation (10,208 acres) followed by yam (5,315 acres); yautia (2,565 acres); sweet potato (1,901 acres); and swamp taro (1,627 acres). (See Summary table 5.2)

### 5.3.1 Cassava (manioke)



Cassava plantations took up 10,208 acres or 18% of the total cultivated land area. The region with the largest area of cassava plantation was Tongatapu with a total of 8,160 acres. Vaini district had the largest area of cassava plantation in the Tongatapu region, recorded at 1,809 acres. This was followed by Nukunuku and Kolovai districts which had 1,727 acres and 1,028 acres respectively. The Vava'u region had 800 acres planted with cassava; Ha'apai region had 815 acres; 'Eua had 291 acres and the Niuas had 142 acres cultivated with cassava.

## 5.3.2 Yam (ufi tokamu'a and ufi tokamui)



Yam plantations took up a total of 5,315 acres. The Tongatapu region was the largest yam growing region, with a total of 4,248 acres under yam plantation. This was followed by the Vava'u region with an area of 585 acres; the Ha'apai region had 197 acres; the 'Eua had 163 acres and the Niuas had 121 acres of yam plantation.

## 5.3.3 Yautia (talo futuna)



Yautia was the third largest annual crop planted in 2015 with a total land area of 2,565 acres. The Tongatapu region had the largest area of yautia plantation, a total of 1,956 acres. This was followed by the Vava'u region a total of 248 acres; the Ha'apai region had 136 acres; 'Eua had 161 acres and the Niuas had 65 acres.

## 5.3.4 Sweet potato (kumala)



Sweet potato was the fourth most common crop planted in 2015 with a total of 1,901 acres. The Tongatapu region had the largest area with sweet potato plantation, which was recorded at 1,408 acres. The Vaini district was the largest sweet potato growing district in the Tongatapu region. The Vava'u region had a total of 154 acres of sweet potato plantation; the Ha'apai region had 127 acres; the 'Eua region had 166 acres; and the Niuas had 46 acres.

## 5.3.5 Swamp taro (talo Tonga)



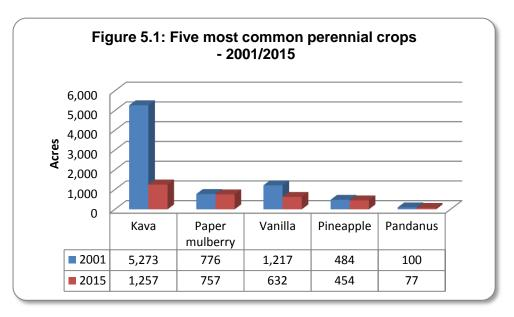
The area planted with swamp taro in 2015 was 1,627 acres. The Tongatapu region had a total of 1,216 acres cultivated with swamp taro followed by the Vava'u region which had 130 acres planted with swamp taro. The Ha'apai region had 70 acres; the 'Eua had 155 acres and the Niuas had 56 acres of swamp taro plantation.

Summary table 5.2: Five most common annual crops cultivated (acres) - 2015

| Island<br>divisions | Cassava | Yam   | Yautia | Sweet potato | Swamp<br>taro |
|---------------------|---------|-------|--------|--------------|---------------|
| TONGA               | 10,208  | 5,315 | 2,565  | 1,901        | 1,627         |
| Tongatapu           | 8,160   | 4,248 | 1,956  | 1,408        | 1,216         |
| Vava'u              | 800     | 585   | 248    | 154          | 130           |
| Ha'apai             | 815     | 197   | 136    | 127          | 70            |
| 'Eua                | 291     | 163   | 161    | 166          | 155           |
| Niuas               | 143     | 121   | 65     | 46           | 56            |

# 5.4 Perennial crops

Perennial crops are crops with more than one year growing cycle. Perennial crop cultivation occupied a total of 3,207 acres with kava, paper mulberry, vanilla, pineapple and pandanus being the five most common. (See Figure 5.1) Overall, there was a decline in the total area planted with perennial crops from 6,482 acres in 2001 to only 3,207 acres in 2015. The largest decline was in areas planted with kava and vanilla. Areas planted with pineapple, paper mulberry and pandanus also declined.



#### 5.4.1 Kava



A total of 1,257 acres was planted with kava in 2015 compared to 5,273 acres in 2001. The Vava'u region had the largest area of kava plantation which was recorded at 805 acres or 64%. Districts with the largest kava plantation in the Vava'u region were Leimatu'a (179 acres), Longomapu (104 acres) and Taoa (99 acres). The 'Eua region had the second largest area planted with kava (249 acres). The Tongatapu region had 141 acres planted with kava; the Ha'apai region had 7 acres and the Niuas had 55 acres.

# 5.4.2 Paper mulberry (hiapo)

Paper mulberry or hiapo plantation occupied a total of 757 acres. The Tongatapu region had the largest area planted with paper mulberry (587 acres) followed by the Ha'apai region (92 acres). The 'Eua region had a total of 73 acres planted with paper mulberry; the Vava'u region had 5 acres of paper mulberry and the Niuas 2 acres.

### 5.4.3 Vanilla (vanila)

Vanilla plantation occupied a total of 632 acres. This is a decline of 56% from the 1,123 acres recorded in 2001. The Vava'u region continued to have the largest area (341 acres) followed by the Tongatapu region (159 acres). The 'Eua region had 104 acres of vanilla plantation; the Niuas had 22 acres and the Ha'apai region had only 6 acres.

## 5.4.4 Pineapple (faina)

Pineapple cropping was the fourth most common perennial crop grown in Tonga in 2015. 454 acres were planted with pineapple crops in 2015. Vava'u had the largest area (226 acres) followed by Tongatapu (208 acres), 'Eua (9 acres), Ha'apai (7 acres) and the Niuas (3 acres).

# 5.4.5 Pandanus (louakau)

Pandanus was the fifth largest number of perennial trees grown in Tonga in 2015 occupying a total of 77 acres. It was interesting to note that the Niuas regions had the largest area of pandanus plantations (37 acres). Ha'apai had 23 acres. Tongatapu had 9 acres; the Vava'u region had 8 acres and the 'Eua region had only 1 acre.

## 5.5 Vegetables and other crops

416 acres were planted with watermelon. Tomatoes occupied 111 acres, mainly in the Tongatapu region; tobacco 37 acres; papaya 28 acres; capsicum 24 acres and head cabbage 22 acres.



## 5.6 Types of planting

There were three main types of crop planting used in Tonga: single crop, mixed crop and scattered. Table 5.3 shows that the most common type of planting is single crop, which takes up about 22,411 acres or 81% of the area cultivated with annual and perennial crops. This was followed by mix crop which took up a total of 5,074 acres or 18% of the total cultivated area. The scattered pattern was less than 1%.

Summary table 5.3: Type of planting (acres) - 2015

|                  | Type of planting (acres) |                |            |                   |  |  |  |
|------------------|--------------------------|----------------|------------|-------------------|--|--|--|
| Island divisions | Total                    | Single<br>crop | Mixed crop | Scattered pattern |  |  |  |
| TONGA            | 27,615                   | 22,411         | 5,074      | 130               |  |  |  |
| Tongatapu        | 19,627                   | 17,199         | 2,398      | 29                |  |  |  |
| Vava'u           | 3,798                    | 2,175          | 1,603      | -                 |  |  |  |
| Ha'apai          | 1,816                    | 1,437          | 356        | 23                |  |  |  |
| 'Eua             | 1,607                    | 1,156          | 405        | 45                |  |  |  |
| Niuas            | 767                      | 443            | 311        | 12                |  |  |  |

## 5.7 Method of planting

There are three main methods of planting: compact, line and scatter<sup>xxii</sup>. Of the 27,168 acres planted with annual and perennial crops about 24,838 acres or 91% of the total area was planted using the compact method. Cassava, yam, sweet potatoes, yautia, swamp taro, paper mulberry and vanilla had majority of their planting method as compact. About 2,034 acres of perennial and annual crops were planted using the line method and only 296 acres were planted using the scatter method. (See Summary tables 5.3 and 5.4)

Summary table 5.4: Method of planting for major crops (acres) - 2015

|                         | Method of planting (Acres) |         |       |         |  |
|-------------------------|----------------------------|---------|-------|---------|--|
|                         | Total                      | Compact | Line  | Scatter |  |
| Crops                   | 27,168                     | 24,838  | 2,034 | 296     |  |
| Pineapple (Faina)       | 454                        | 405     | 46    | 3       |  |
| Plantain (Hopa)         | 502                        | 324     | 151   | 27      |  |
| Giant Taro (Kape)       | 626                        | 486     | 121   | 19      |  |
| Sweet potato (Kumala)   | 1,901                      | 1,733   | 150   | 15      |  |
| Cassava (Manioke)       | 10,207                     | 9,661   | 511   | 29      |  |
| Watermelon (Meleni)     | 416                        | 394     | 21    | 0       |  |
| Cooking banana (Pata)   | 124                        | 80      | 32    | 12      |  |
| Banana (Siaine)         | 282                        | 173     | 87    | 22      |  |
| Yautia (Talo Futuna)    | 2,565                      | 2,387   | 152   | 24      |  |
| Swamp taro (Talo Tonga) | 1,627                      | 1,464   | 142   | 20      |  |
| Corn (Koane)            | 37                         | 32      | 5     | 0       |  |
| Pele                    | 38                         | 36      | 2     | 0       |  |
| Tomato                  | 111                        | 98      | 13    | 1       |  |
| Paper mullberry (Hiapo) | 757                        | 695     | 41    | 21      |  |
| Kava                    | 1,257                      | 994     | 206   | 58      |  |
| Pandanus (Louakau)      | 77                         | 58      | 6     | 9       |  |
| Vanilla                 | 632                        | 522     | 89    | 21      |  |
| Peanut (Pinati)         | 259                        | 250     | 8     | 1       |  |
| Yam (Ufi)               | 5,315                      | 5,045   | 252   | 13      |  |

### 5.8 Conclusion

The most striking feature of Tonga's crop cultivation is that 44% of its recently cultivated land lies fallow. This percentage varies from region to region. Tongatapu has 41% lying fallow; Vava'u 52%; Ha'apai 55%; 'Eua 52% and the Niuas 36%.

Crop cultivation has been dominated by annual crops, namely, cassava, sweet potato, taro and yam. Perennial crops such as kava and vanilla have declined since 2001,

caused by changes in the market regulation, weather and maket demand for these crops. Crop cultivation in the Ha'apai region will take time to recover after Cyclone Ian which damaged many annual and perennial crops. Vegetable plantation continued with the main purpose of supplying the domestic market. The Tongatapu region continued to be the main annual crop cultivating region, while the Vava'u and 'Eua regions dominated perennial crop cultivation.

The next chapter will analyse livestock numbers in Tonga; including livestock kept, disposed of and average herd numbers per household.

#### 6. LIVESTOCK

#### 6.1 Overview

The livestock included in this report are those kept and those disposed of during the last twelve months before census. Livestock includes cattle, pigs, horses, sheep, goats, chickens and ducks. Although the number of dogs and cats kept was also asked in the questionnaire, they were not considered livestock for the purpose of this census.

Summary table 6.1: Total number of livestock - 2001-2015

|          | 2001    | 2015    | % change |
|----------|---------|---------|----------|
| Cattle   | 10,354  | 18,762  | 81%      |
| Pigs     | 113,580 | 110,310 | -3%      |
| Horses   | 3,255   | 1,942   | -40%     |
| Sheep    | 0       | 1,240   | 100%     |
| Goats    | 2,741   | 1,744   | -36%     |
| Chickens | 177,829 | 92,071  | -48%     |
| Ducks    | 1,119   | 2,705   | 142%     |

Summary table 6.1 above shows that while total numbers of cattle and sheep increased the number of pigs, horses, goats, chickens and ducks declined compared to 2001. Chicken numbers showed the largest decline of 42% while duck and sheep numbers increased by 142% and 100% respectively.

#### 6.2 Households with livestock

A total of 12,859 households raised livestock during the 12 months before the 2015 census and these households kept one or more kind of livestock at the same time. About 3,443 households were raising livestock for subsistence purpose, 9,257 households were raising livestock for semi-subsistence purpose, and 159 households raised livestock for commercial purpose.

About 20% (3,310 households) of the total households in Tonga kept cattle at the time of the 2015 census. On average, each household kept seven cattle. About 62% (10,038 households) of the total households in the Kingdom kept pigs with an average of 11 pigs per household. About 161 households kept sheep with an average of 8 sheep per household. About 4,797 households kept chickens with an average of 19 chickens per household. (See Summary table 6.2)

Summary table 6.2: Average number of livestock kept per household - 2015

| Type of livestock | Number of households | Number of livestock kept | Average number of livestock kept |  |
|-------------------|----------------------|--------------------------|----------------------------------|--|
| Cattle            | 3,310                | 18,762                   | 7                                |  |
| Pigs              | 10,038               | 110,310                  | 11                               |  |
| Horses            | 865                  | 1,942                    | 2                                |  |
| Sheep             | 161                  | 1,240                    | 8                                |  |
| Goats             | 405                  | 1,744                    | 4                                |  |
| Chickens          | 4,797                | 92,071                   | 19                               |  |
| Ducks             | 322                  | 2,705                    | 8                                |  |

## 6.3 Livestock kept and disposed of

## 6.3.1 Cattle

More than 60% of the 3,310 households kept 5 or less cattle, while only 14 households or less than 1% kept more than 50 cattle. About 782 households kept around 5-9 cattle, 376 households kept 10-19 cattle and 109 household kept 20-49 cattle.

During the year ended April 2015, a total of 18, 803 cattle were kept in the Kingdom of Tonga; this is a significant increase from the 10,354 cattle kept in 2001. This number was made up of 16,768 beef cattle (89%) and 2,035 dairy cattle (11%). This indicated that Tonga's cattle industry is dominated by beef cattle. (See Summary table 6.3)

79% of the beef cattle were cows (7,589), bulls (3,172) and heifers (2,450). The remaining 21% (3,557) were calves and steers. The Tongatapu region kept the largest number of beef cattle (8,854) followed by Vava'u (5,130), Ha'apai (1,318), 'Eua (1,417) and the Niuas (49).

Summary table 6.3: Types of beef cattle kept - 2015

| Island<br>divisions | Total<br>beef<br>cattle | Calves | Steers | Heifers | Bulls | Cows  |
|---------------------|-------------------------|--------|--------|---------|-------|-------|
| TONGA               | 16,768                  | 1,820  | 1,737  | 2,450   | 3,172 | 7,589 |
| Tongatapu           | 8,854                   | 1,109  | 888    | 1,259   | 1,742 | 3,856 |
| Vava'u              | 5,130                   | 470    | 587    | 815     | 836   | 2,422 |
| Ha'apai             | 1,318                   | 66     | 137    | 176     | 272   | 667   |
| 'Eua                | 1,417                   | 169    | 122    | 192     | 316   | 618   |
| Niuas               | 49                      | 6      | 3      | 8       | 6     | 26    |

A total of 2,035 dairy cattle were kept in the Kingdom during the year ended April 2015. Most of these dairy cattle were kept in the main island group, Tongatapu. 81% of these dairy cattle were cows (938), bulls (403) and heifers (299). The remaining 19% were calves (191) and steers (204). (See Summary table 6.4)

Summary table 6.4: Total number of dairy cattle kept - 2015

| Island    | Total number of dairy cattle |        |       |        |      |     |  |  |
|-----------|------------------------------|--------|-------|--------|------|-----|--|--|
| divisions | Dairy cattle                 | Calves | Steer | Heifer | Bull | Cow |  |  |
| TONGA     | 2,035                        | 191    | 204   | 299    | 403  | 938 |  |  |
| Tongatapu | 1,061                        | 114    | 91    | 189    | 159  | 508 |  |  |
| Vava'u    | 582                          | 12     | 57    | 57     | 184  | 272 |  |  |
| Ha'apai   | 229                          | 21     | 33    | 37     | 42   | 96  |  |  |
| 'Eua      | 151                          | 44     | 23    | 16     | 18   | 50  |  |  |
| Niuas     | 12                           | 0      | 0     | 0      | 0    | 12  |  |  |

During the year ended April 2015, a total of 4,564 cattle were disposed of: 4,429 beef cattle and 135 dairy cattle. This represented 24% of the total cattle in the Kingdom. Ha'apai disposed of the largest proportion of cattle kept in any region (32%). The Tongatapu and Vava'u regions disposed of 24% of the cattle kept for both regions.

The main purpose for disposing of cattle was for social obligations, such as weddings, funerals, birthdays or church conferences. About 2,481 cattle (54% of total disposals) were for social obligation purposes. About 974 cattle (21%) were disposed of for sale; 554 cattle (12%) for home consumption and 555 cattle (12%) were lost or stolen. (See Summary table 6.5)

Summary table 6.5: Total number of cattle kept and disposed of - 2015

| Island    |        | Total cattle |               |        | Beef cattle |       | Dairy cattle |  |
|-----------|--------|--------------|---------------|--------|-------------|-------|--------------|--|
| divisions | Kept   | Disposed of  | %<br>Disposed | Kept   | Disposed of | Kept  | Disposed of  |  |
| TONGA     | 18,803 | 4,564        | 24%           | 16,768 | 4,429       | 2,035 | 135          |  |
| Tongatapu | 9,915  | 2,380        | 24%           | 8,854  | 2,283       | 1,061 | 97           |  |
| Vava'u    | 5,712  | 1,370        | 24%           | 5,130  | 1,345       | 582   | 25           |  |
| Ha'apai   | 1,547  | 490          | 32%           | 1,318  | 479         | 229   | 11           |  |
| 'Eua      | 1,568  | 320          | 20%           | 1,417  | 318         | 151   | 2            |  |
| Niuas     | 61     | 4            | 7%            | 49     | 4           | 12    | 0            |  |

## 6.3.2 Pigs

A total of 10,038 households kept pigs during the 2015 census. About 33% of these households kept less than 5 pigs, 25% kept 5-9 pigs; 26% kept 10-19 pigs; 14% kept 20-49 pigs and about 2% kept more than 50.

The total number of pigs kept in Tonga at the time of the 2015 census was 110,616 pigs, the highest number of livestock kept in the Kingdom. About 10,038 households kept pigs which was also the biggest group of livestock keepers. These households kept an average of 11 pigs each. The large amount of pigs kept in Tonga reflected the high level of demand for piglets and sows for consumption purposes. (See Summary table 6.6)

Almost 50% of the total pigs were piglets (53,643); 23% were sows (25,146); 17% were weaners (18,778); 9,248 were barrows (8%); and 2% were boars (3,801). The ratio of piglets per sow is 3. This is low when compared to the ratio in other countries but it is possible that this is due to high number of piglets being consumed throughout the year.

The Tongatapu region has 60,061 (54%) of the total pigs kept in Tonga. This was followed by Vava'u, 25,067 (22%); Ha'apai 11,944 (11%), 'Eua 8,439 (8%) and the Niuas 5,105 pigs (5%).

Summary table 6.6: Total number of pigs kept – 2015

| lalan d             | Total pigs |       |        |         |         |         |  |  |
|---------------------|------------|-------|--------|---------|---------|---------|--|--|
| Island<br>divisions | Total pigs | Boars | Sows   | Piglets | Weaners | Barrows |  |  |
| TONGA               | 110,616    | 3,801 | 25,146 | 53,643  | 18,778  | 9,248   |  |  |
| Tongatapu           | 60,061     | 2,116 | 13,696 | 25,691  | 13,514  | 5,044   |  |  |
| Vava'u              | 25,067     | 661   | 5,669  | 14,149  | 2,434   | 2,154   |  |  |
| Ha'apai             | 11,944     | 682   | 2,715  | 6,339   | 1,245   | 963     |  |  |
| 'Eua                | 8,439      | 195   | 1,902  | 4,564   | 1,058   | 720     |  |  |
| Niuas               | 5,105      | 147   | 1,164  | 2,900   | 527     | 367     |  |  |

About 50% of the pigs disposed of were piglets and weaners, mainly for social obligations. Only 23% of the total piglets disposed of were for personal consumption; 13% were sold in the market and 14% were lost.

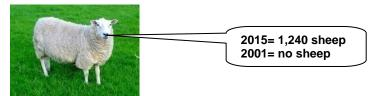
#### 6.3.3 Sheep

Sheep numbers in Tonga have increased in previous years to a total of 1,240 at the time of the 2015 census. Ewes represented 58% of the total sheep numbers; lambs

represented 27% and rams represented 15%. About 161 households kept sheep in Tonga. 63% of these households kept less than 5 sheep. Four households and organizations kept more than 50 sheep, two in Tongatapu, one in the 'Eua region and the other one in the Vava'u region.

About 653 sheep or 53% of the total sheep number were kept in the Tongatapu region; followed by the Vava'u region (23%); the 'Eua region (21%). The Niuas have more sheep (29) than the Ha'apai region (9).

Sheep are a new livestock to Tonga but rapidly increasing in numbers.



### 6.3.4 Poultry (chickens and ducks)

A total of 92,071 chickens were kept at the time of the 2015 census, which represented a decline of 48% from the 177,829 chickens recorded in 2001. About 91% of the chickens kept in the Kingdom were domestic breeds raised mainly for home consumption. The other 9% were egg broilers and broilers raised for commercial purposes. Local production of chickens has been gradually replaced by imported chickens.

A total of 23,069 chickens were disposed of at the time of 2015 census, mainly for social obligations and home consumption. A total of 2,705 ducks were recorded in 2015 census; this is a significant increase from the 1,119 in 2001.

### 6.4 Conclusion

Livestock production in Tonga continued to focus on subsistence and semi-subsistence purposes with only a few households engaged in livestock for commercial purposes. Pigs and cattle dominated the livestock industry in Tonga while sheep numbers are picking up very rapidly.

Chicken numbers declined by over 50% reflecting the country's growing dependence on imported chicken meat. The number of horses and goats also declined (40% and 36% respectively). Between 12% and 14% of cattle and pigs were lost or stolen.

The next chapter will analyse the fisheries sector focusing on type of species harvested and the main purpose of fishing activities.

### 7. FISHERIES

#### 7.1 Overview

This chapter will analyse the fisheries sub-sector including the total number of households engaged in fishing activities; the main purposes for fishing; species harvested and the type of fishing methods.

The 2015 TNAC showed that households engaged in fisheries declined by over 50% compared to the 2001 TNAC. This Report strongly recommends that any comparison on fisheries activities between the two censuses should be taken with great caution.

### 7.2 Households engaged in fishing activities

Fishing is one of the most important economic activities in the Kingdom since it is surrounded by about 200 square kilometers of bodies of water.

During the twelve months before the agriculture census taking in April 2015, a total of 2,360 households or 15% of the total households in Tonga engaged in fishing activities. The Niua region had the highest proportion of households engaged in fishing, 59% (159 households). This was followed by the Vava'u region which had 35% (835 households) engaged in fishing, then the Ha'apai region at 34% (317 households). The 'Eua region had only 11% of its total households engaged in fishing. Although the Tongatapu region had the highest number of households engaged in fishing activities, this only represented 8% of its total households. (See Summary table 7.1)

Summary table 7.1: Households engaged in fishing activities - 2015

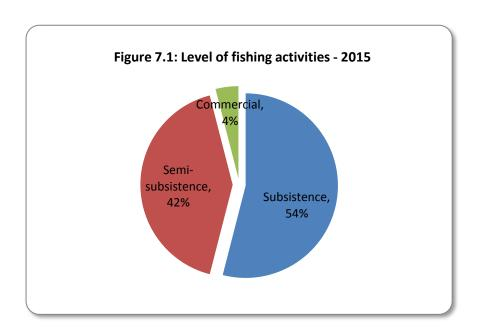
| Island<br>divisions | Total number of households | Total<br>household<br>s engaged<br>in fishing | Percentage of<br>households<br>engaged in<br>fishing | Proportion of households by island division |
|---------------------|----------------------------|---|--|---|
| TONGA               | 16,122                     | 2,360   | 15%  | 15%   |
| Tongatapu           | 11,914                     | 980   | 42%  | 8%  |
| Vava'u              | 2,360                      | 835   | 35%  | 35%   |
| Ha'apai             | 934                        | 317   | 13%  | 34%   |
| 'Eua                | 644                        | 69  | 3%   | 11%   |
| Niuas               | 270                        | 159   | 7%   | 59%   |

Overall, 42% (980 households) of the fishing households lived in Tongatapu; 35% (835 households) in the Vava'u region; 13% (317 households) in the Ha'apai region, 3% (69 households) in the 'Eua region and 7% (159 households) in the Niuas.

## 7.3 Main purpose of fishing

Of the total 2,630 households engaged in fishing, 54% (1,267 households) only engaged in subsistence fishing for consumption. About 42% (997 households) engaged in semi-subsistence which was mainly for consumption and some for sale. Only 4% (96 households) engaged in commercial fishing. (See Summary table 7.2)

Of the total 96 households engaged in commercial fishing, 88% (84 households) lived in the main island of Tongatapu. Another 9% (9 households) resided in Vava'u and 3 commercial fishing households lived in the Ha'apai region. Tongatapu had the highest proportion of households engaged in commercial fishing.



The Vava'u region had 71% (590 households) engaged in subsistence fishing, 28% (236 households) in semi-commercial fishing and only 1% (9 households) in commercial fishing. The 'Eua and Niua regions did not have any commercial fishing households, with all their fishing households engaged either in subsistence or semi-subsistence fishing. The Ha'apai region had only three commercial fishing households.

The 2015 TNAC showed that fishing activities in Tonga were still mainly for subsistence and semi-subsistence with very minimal commercial fishing activities.

Summary table 7.2: Level of fishing activities - 2015

|                     | Total   | Subsistence |                       | Semi-subsistence |                       | Commercial |                       |
|---------------------|---|-------------|-----------------------|------------------|-----------------------|------------|-----------------------|
| Island<br>divisions | Households<br>engaged in<br>fishing<br>activities | Number      | % of total households | Number           | % of total households | Number     | % of total households |
| TONGA               | 2,360   | 1,267       | 54%                   | 997              | 42%                   | 96         | 4%                    |
| Tongatapu           | 980   | 376         | 38%                   | 520              | 53%                   | 84         | 9%                    |
| Vava'u              | 835   | 590         | 71%                   | 236              | 28%                   | 9          | 1%                    |
| Ha'apai             | 317   | 149         | 47%                   | 165              | 52%                   | 3          | 1%                    |
| 'Eua                | 69  | 28          | 41%                   | 41               | 59%                   | 0          | 0%                    |
| Niuas               | 159   | 124         | 78%                   | 35               | 22%                   | 0          | 0%                    |

### 7.4 Fishing methods

The fishing households in Tonga were engaged in one or more type of fishing, namely, hand line (1,194 or 50%), spear fishing (1,039 or 44%) and reef gleaning (639 or 27%). About 30% also reported to have engaged in other types of fishing methods such as net fishing, octopus harvesting and trolling.

Tongatapu had the highest number of households engaged in hand line fishing. The Niuas had the highest proportion of households (42%) engaged in this fishing method. This compared to only 27% in the Vava'u region, 29% in the Tongatapu region, 36% in the Ha'apai region and 30% in the 'Eua region.

The most common fishing method in the Vava'u region was reef gleaning with 46% (387 households). This was followed by hand line fishing used by 45% (385 households). The most common fishing method in the Ha'apai region was spear fishing 59% (186 households) followed by deep sea hand line fishing 42% (133 households).

The 'Eua and Niua regions both had hand line fishing as their main method of fishing, followed by spear and glean fishing for both island regions.

## 7.5 Species harvested

The fish species harvested by fishing households in Tonga were one or more of the following: reef finfish (1,386 or 59%), tuna (936 or 40%), shell fish (710 or 30%) and other species (749 or 32%).

About 1,386 or 59% of the fishing households in Tonga had reef finfish as their main harvested species. The Niuas had the highest proportion of fishing households (130 or 82%) who harvested reef finfish. This was followed by Ha'apai (190 or 60%), Tongatapu (570 or 58%) and Vava'u (460 or 56%). The Tongatapu region, however, had the highest number of households who harvested reef finfish species (570 households).

About 936 or 40% of the fishing households in Tonga harvested tuna. The Ha'apai region had the highest proportion of fishing households (207 or 65%). This was followed by the 'Eua region (36 or 50%), then Vava'u (352 or 42%) and Tongatapu (326 or 33%). The Vava'u region had the largest number of fishing households who harvested tuna. In the Niuas only 16 fishing households engaged in tuna fishing.

Shell fish is also another common species harvested by fishing households in Tonga. About 710 households or 30% harvested shell fish. The Vava'u region had the highest number of households harvesting shell fish, 352 households or 42%.

Lobster and sea cucumber were other fish species harvested by fishing households in Tonga. The Vava'u region had the highest number of households harvesting lobster (229 or 27%). The Ha'apai region had the highest proportion of households (112 or 35%) who harvested lobsters.

The Vava'u region had the highest number and highest proportion of fishing households harvesting sea cucumber (325 or 39%). This is compared to the Tongatapu region which only had 13% of its fishing households harvesting sea cucumber. The Vava'u region has the best climate for growing sea cucumber. It is becoming one of the main types of commercial fishing in that region.

During the week the 2015 TNAC was conducted, the total value of fish sold by fishing households was estimated at \$642,603 pa'anga.

## 7.6 Time of fishing trips

About 959 fishing households or 41% go fishing during day and night times. Another 904 fishing households or 38% only go fishing during the day and the remaining 494 fishing households or 21% only go fishing during night time.

The Tongatapu region had the highest number of households who went fishing during day and night times and during night times only. The Vava'u region had the highest number of fishing households who went fishing during day time only.

The Ha'apai region had the highest proportion of fishing households who went fishing during day and night times. On the other hand, the 'Eua and Niua regions had the lowest proportion of fishing households who went fishing during both day and night times.

About 1,782 (75%) of the total fishing households went fishing all year round. About 541 fishing households (23%) went fishing during summer season only and 37 households (2%) went fishing during the winter season only.

#### 7.7 Conclusion

The 2015 TNAC recorded a significant decline in fishing activity compared to the 2001 Census. A large proportion of the fishing households were in the Tongatapu (42%) and Vava'u (35%) regions as compared to other regions.

Overall, 15% of Tongan households engaged in fishing according to the 2015 TNAC. Much higher proportions were fishing in the Niuas (59%), Ha'apai (34%) and Vava'u (35%) than Tongatapu (8%) and 'Eua (11%).

Fishing activities in Tonga were mainly for subsistence and semi-subsistence purposes with only 4% of households engaging in commercial fishing. In Vava'u, 39% of fishing households harvested sea cucumber. This is a growth market. The majority of fishing households went fishing all year round.

The next chapter will analyse other agriculture activities, namely forestry and handicraft activities.

#### 8. OTHER AGRICULTURE ACTIVITIES

#### 8.1 Overview

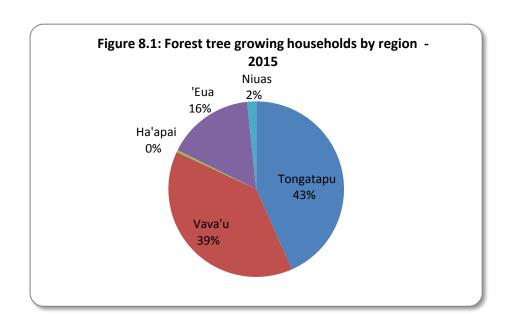
The purpose of this chapter is to analyse the two smaller agriculture sub-sectors, namely, forestry and handicraft. In the 2015 TNAC, forestry included trees that were grown for their high value and trees grown for timber. Other forest trees were not categorized as forest trees, though they have been grown in the bush allotments for many years.

In the handicraft sub-sector, the TNAC asked about raw materials used for making handicrafts and the proportion bought or sold. It also asked questions on the proportion of handicrafts being sold and the value of the sales. Finally, questions were asked about households involved in group production (katoanga) in the last 12 months and the purpose of the katoanga.

## 8.2 Forestry

A total of 2,469 households engaged in growing forest trees with 23% engaged for subsistence purposes only, 63% for semi-subsistence purposes and 14% for commercial purposes. Most of the households engaged for commercial purpose grew trees used for timber and those with high value, namely sandalwood. Overall this represented 15% of Tonga's agriculture active households.

Majority of the forest tree growing households resided in Tongatapu (43%). However, the 'Eua region had the highest proportion of forest tree growing households as a proportion of the total agriculture active households in that region. This compared to 11% and 10% for the Tongatapu and Vava'u regions respectively. (See Figure 8.1)



### 8.2.1 Number and names of forest trees

Summary table 8.1 below shows that a total of 43,988 forest trees were being grown in Tonga at the time of the 2015 TNAC. Forest trees grown for timber purposes included: pine (10,290 trees); cedar (6,057), kauri (4,129) and mahogany (556). Other trees included cordial, oak and bamboo trees. The main high value forest tree is sandalwood.

The Tongatapu region had the largest number of forest trees, 24,899 or 56% of the total forest trees in Tonga. The 'Eua region was the second largest forest tree growing region with a total of 12,167 trees or 28% of the total. The 'Eua region grows a lot of the timber trees. The Vava'u region had 6,626 forest trees, largely sandalwood trees. (See Summary table 8.1)

Summary table 8.1: Forest tree numbers and purpose - 2015

|                     |                               | Purpose | of forestry |   |
|---------------------|-------------------------------|---------|-------------|---|
| Island<br>divisions | Total numbers of forest trees | Timber  | High value  | Share of total<br>forest trees by<br>region |
| TONGA               | 43,988                        | 37,633  | 6,355       | 100%  |
| Tongatapu           | 24,899                        | 21,266  | 3,633       | 56%   |
| Vava'u              | 6,626                         | 5,473   | 1,153       | 15%   |
| Ha'apai             | 251                           | 251     | 0           | 1%  |
| 'Eua                | 12,167                        | 10,603  | 1,564       | 28%   |
| Niuas               | 45                            | 40      | 5           | 1%  |

### 8.2.2 Purpose of forest trees

About 37,633 trees or 86% of the total forest trees in Tonga were grown for timber and 6,355 trees or 14% were grown for their high market value, namely, sandalwood.

# 8.3 Handicraft production

A total of 6,151 households or 44% of the 13,936 agriculture active households engaged in handicraft activities. The Tongatapu region had the highest number of handicraft making households (3,481) though it had the lowest proportion of households (35%). On the other hand, the Niua region had the lowest number of households engaged in handicraft activities (254) and yet it had the highest proportion (83%). The Ha'apai region had the second highest proportion of agriculture active households engaged in handicrafts. Handicraft making continued to be one of the main sources of income for the people of the Niuas and Ha'apai regions especially from making and selling fine mats. (See Summary table 8.2)

Summary table 8.2: Handicraft making households - 2015

|                     |  |   | Share by    | Share by level of handicraft making |            |  |  |  |
|---------------------|--|---|-------------|-------------------------------------|------------|--|--|--|
| Island<br>divisions | Total<br>agriculture<br>active<br>households | Total<br>handicraft<br>making<br>households | Subsistence | Semi-<br>subsistence                | Commercial | total<br>agriculture<br>active<br>households |  |  |
| TONGA               | 13,936                                       | 6,151                                       | 43%         | 53%                                 | 4%         | 44%  |  |  |
| Tongatapu           | 9,958  | 3,481                                       | 39%         | 56%                                 | 5%         | 35%  |  |  |
| Vava'u              | 2,190  | 1,376                                       | 61%         | 36%                                 | 3%         | 63%  |  |  |
| Ha'apai             | 915  | 687   | 39%         | 59%                                 | 2%         | 75%  |  |  |
| 'Eua                | 619  | 396   | 35%         | 62%                                 | 4%         | 64%  |  |  |
| Niuas               | 254  | 211   | 35%         | 64%                                 | 2%         | 83%  |  |  |

2,655 households or 43% of agriculture households engaged in handicraft activities mainly for subsistence purposes. This included making handicraft for cultural events such as weddings, funerals and birthdays.

A total of 3,230 households or 53% engaged in handicraft activities mainly for subsistence but also sold some. Only 4% or 266 households made handicrafts for sale.

# 8.3.1 Households engaged in group production

Of the total handicraft making households, about 23% or 1,386 households engaged in group production, with the Vava'u region having the highest proportion of households engaged in group production (katoanga). (See Summary table 8.3)

Summary table 8.3: Households engaged in katoanga – 2015

|                     | Household engage in group production of handicraft (katoanga) |   |     |   |     |  |  |  |
|---------------------|---|---|-----|---|-----|--|--|--|
| Island<br>divisions | Total<br>involved in<br>handicraft<br>making                  | Total involved in group production (katoanga) | %   | Not<br>involved<br>in group<br>production<br>(katoanga) | %   |  |  |  |
| TONGA               | 6,151   | 1,386   | 23% | 4,771   | 77% |  |  |  |
| Tongatapu           | 3,481   | 413   | 12% | 3,074   | 88% |  |  |  |
| Vava'u              | 1,376   | 615   | 45% | 761   | 55% |  |  |  |
| Ha'apai             | 687   | 229   | 33% | 458   | 67% |  |  |  |
| 'Eua                | 396   | 77  | 19% | 319   | 81% |  |  |  |
| Niuas               | 211   | 52  | 25% | 159   | 75% |  |  |  |

The main purpose for many of these group productions was to sell to Tongans from overseas when they travel to Tonga for an exchange ceremony (katoanga) where money will be exchanged for the mats and tapa. Handicraft is one of Tonga's main agricultural exports.

#### 8.3.2 Finished products sold

From Summary table 8.4 below, we can see that many of the handicraft making households (43% or 2,661) did not sell any of their finished products. The main purpose for households making handicrafts was for cultural ceremonies and their own use.

Summary table 8.4: Nos. of households by proportion of finished products sold - 2015

| Island    | of finished h | andicraft |       |       |     |     |  |  |  |
|-----------|---------------|-----------|-------|-------|-----|-----|--|--|--|
| divisions | Total         | 26 -      |       |       |     |     |  |  |  |
| TONGA     | 6,157         | 2,661     | 1,435 | 1,193 | 602 | 266 |  |  |  |
| Tongatapu | 3,487         | 1,351     | 794   | 767   | 384 | 191 |  |  |  |
| Vava'u    | 1,376         | 835       | 297   | 148   | 57  | 39  |  |  |  |
| Ha'apai   | 687           | 265       | 171   | 123   | 111 | 17  |  |  |  |
| 'Eua      | 396           | 137       | 112   | 103   | 29  | 15  |  |  |  |
| Niuas     | 211           | 73        | 61    | 52    | 21  | 4   |  |  |  |

1,435 households or 23% of the total handicraft making households sold up to 25% of their finished products. 1,795 households or 29% sold between 26% and 75% of their finished products. Only 5% sold more than 75% of their finished products. (See Summary table 8.4)

#### 8.3.3 Raw materials sold

Many of the handicraft making households produce raw materials for their own use and sell some of the surplus. About 4,806 or 78% of the total handicraft making households never sold any of their raw materials while 22% sold some of their raw materials. Most of the raw materials sold were mulberry and pandanus. The total value of raw materials sold was \$962,524. Households in Tongatapu earnt the largest share of this amount (\$508,966 or 58%), followed by the Ha'apai region (\$240,000 or 25%), and the Vava'u region (\$82,491or 9%).

#### 8.4 Conclusion

About 15% of Tonga's agriculture active households engage in forest tree growing. 86% of forestry is for subsistence or semi-subsistence purposes. Forest trees were grown mainly for timber and for their high market value. Forest trees harvested for their timber were targeted at the local market while sandalwood was targeted at the overseas market.

The Tongatapu, 'Eua and Vava'u regions were the three main forest tree growing regions, with the 'Eua and Tongatapu regions focusing on timber while the Vava'u region focuses on sandalwood.

Handicraft making for subsistence and semi-subsistence purposes continued to dominate this sub-sector in 2015. Many households made Tongan handicrafts, mainly tapa and fine mats, for cultural purposes. While they sold some of these they also kept a large number for their events such as funerals, birthdays, weddings and other ceremonies.

The next chapter will analyse farm inputs, farm practices and drawbacks faced by farmers.

# 9. FARM INPUTS, FARM PRACTICES AND DRAWBACKS

#### 9.1 Overview

This chapter analyses farm inputs, such as loans, farm practices and some of the challenges faced by farmers. These are some of the factors that affected the performance of the farmers and it is important to identify and address them.

### 9.2 Agriculture loans

A total of 1,405 agriculture active households borrowed money from banks and other sources to help operate their agriculture activities. About 46% (650 households) borrowed money from the Tonga Development Bank (TDB), the country's main source of finance for the agriculture sector. Another 10% (142 households) borrowed from other banks. 43% (604 households) borrowed from other sources such as members of the extended family or non-bank sources. 9 households have borrowed from exporters. (See Summary table 9.1).

Summary table 9.1: Sources of loans for agriculture active households - 2015

| Island<br>divisions | Agriculture<br>active<br>households<br>taking loans | Loans from<br>TDB | Loans<br>from<br>other<br>banks | Loans<br>from<br>exporters<br>(in kind) | Loans<br>from<br>other<br>sources |
|---------------------|---|-------------------|---------------------------------|---|-----------------------------------|
| TONGA               | 1,405   | 650               | 142                             | 9                                       | 604                               |
| Tongatapu           | 646   | 205               | 84                              | 7                                       | 350                               |
| Vava'u              | 408   | 220               | 29                              | 1                                       | 158                               |
| Ha'apai             | 85  | 42                | 9                               | 1                                       | 33                                |
| 'Eua                | 201   | 121               | 17                              | 0                                       | 63                                |
| Niuas               | 65  | 62                | 3                               | 0                                       | 0                                 |

About 46% (646 households) who borrowed money lived in the Tongatapu region, 29% (408 households) lived in the Vava'u region, 14% (201 households) in the 'Eua region, 6% in the Ha'apai region and 5% (65 households) in the Niua region. (See Summary table 9.1)

Summary table 9.2: Purpose of borrowing - 2015

| Island<br>divisions | Total<br>loans | Agriculture inputs | Agriculture development | Marketing | Other |
|---------------------|----------------|--------------------|-------------------------|-----------|-------|
| TONGA               | 1,405          | 606                | 258                     | 26        | 515   |
| Tongatapu           | 646            | 366                | 107                     | 12        | 161   |
| Vava'u              | 408            | 157                | 65                      | 3         | 183   |
| Ha'apai             | 85             | 30                 | 27                      | 1         | 27    |
| 'Eua                | 201            | 45                 | 53                      | 10        | 93    |
| Niuas               | 65             | 8                  | 6                       | 0         | 51    |

About 43% (606 agriculture active households) borrowed money for agriculture inputs such as fertilizer. 18% (258 households) borrowed money for agriculture development such as purchasing more land or leasing and another 37 % (515 households) borrowed money for various reasons such as hiring equipments. Only 26 households borrowed money for agriculture marketing purposes. (See Summary table 9.2)

#### 9.3 Fertilisers

A total of 4,117 agriculture active households use fertiliser and irrigation for their farming. Some of these households applied more than one type of fertiliser depending on the crops cultivated. About 71% (2,912 households) used pesticide for their crops, 12% (475 households) used inorganic fertiliser and 7% (277 households) used inorganic fertiliser. 453 households used some sort of irrigation system to water their plantations. (See Summary table 9.2). 92% (3,798) of the households using fertilisers and irrigation systems resided in the Tongatapu region. (See Summary table 9.2)

Summary table 9.3: Households using fertilisers, pesticides and irrigation – 2015

| Island<br>divisions | Total | Inorganic<br>fertiliser | Organic<br>fertiliser | Pesticide | Irrigation |
|---------------------|-------|-------------------------|-----------------------|-----------|------------|
| TONGA               | 4,117 | 475                     | 277                   | 2,912     | 453        |
| Tongatapu           | 3,798 | 427                     | 234                   | 2,764     | 373        |
| Vava'u              | 150   | 20                      | 22                    | 77        | 31         |
| Ha'apai             | 80    | 18                      | 12                    | 39        | 11         |
| 'Eua                | 75    | 8                       | 6                     | 26        | 35         |
| Niuas               | 14    | 2                       | 3                     | 6         | 3          |

In Tonga, the most common fertilisers used were NPK and Urea. The most common pesticides used were herbicides, insecticides and fungicides.

#### 9. 4 Drawbacks

One of the questions asked during the census was what farmers considered the main drawbacks they faced in their agriculture activities. For all the five main agriculture subsectors there were five main drawbacks identified in the following order: lack of production input, lack of sources of finance, lack of management skills, lack of market and lack of infrastructure.

About 99% of the agriculture active households answered this question identifying one of the above as some of the drawbacks or challenges they faced in operating their own agriculture activities.

#### 9.5 Conclusion

Less than 10% of Tonga's agriculture active households had taken out an agriculture loan. Most of these loans were from the TDB, the country's main bank for agriculture loans. It is important to note that one of the main drawbacks identified by farmers was lack of sources of finance to operate their agriculture activities.

The use of pesticides and fertilisers tends to focus in the main island of Tongatapu. Very few households use them in the outer islands. Fertilisers commonly used in Tonga were NPK and Urea while the most common pesticides used were herbicides, insecticides and fungicides. A few agriculture active households used some sort of irrigation system in their bush allotments mainly for crops and livestock.

Almost every agriculture active households in Tonga identified one or two main drawbacks faced with in their own agriculture activities. Among the main drawbacks identified were: lack of production input, lack of sources of finance, lack of management skills, lack of market and lack of infrastructure.

The next chapter is the conclusion.

#### 10. Conclusion

#### 10.1 Overview

The purpose of this final chapter is to highlight some of the key findings from the 2015 TNAC, identify some of the key challenges and make some final recommendations.

### 10.2 Key findings

**Agriculture sector is very important:** Almost 90% of all the households in Tonga engaged in an agriculture activity in one or more of the main sub-sectors; cropping, livestock, fisheries, forestry or handicraft. 95% of production is for consumption. The agriculture sector is still a very important sector in the Tongan economy especially in the subsistence and semi-subsistence sectors.

**High proportion of young people:** Members of the agriculture active households represented 80% of the total population of Tonga, 50% male and 50% female. 5 or 6 people live in each household. 59% of them are actively engaged in agriculture as defined by this census. About 35% of the household members were under the age of 15 years old.

**Most live in Tongatapu:** 74% were in the Tongatapu region which was in line with the geographical distribution of the Tongan population.

**Most agricultural activity is for the local market:** Crop cultivation and livestock-raising were the two predominant agricultural activities. Subsistence and semi-subsistence agriculture activities continued to dominate the agriculture sector in Tonga, with more than 90% of the agriculture active households remaining in these two sub-sectors. Only about 5% engaged in commercial agriculture activities, mainly livestock raising, forestry and handicrafts.

**High percentage of fallow land:** Agriculture land continued to be dominated by fallow land with over 50% of the total agriculture land areas available lying fallow.

**Most crops are for consumption:** Annual and perennial crops were the main type of crop cultivation in Tonga. Cassava, sweet potatoes, taro and yams were the main cropping choices. Production of both kava and vanilla has declined in line with market demand.

**Most livestock is for consumption:** Pasturing and livestock took less agriculture land compared to crop cultivation. The livestock sub-sector continued to be dominated by subsistence and semi-subsistence livestock farming. Pigs, cattle and sheep numbers

increased while the number of chickens declined by almost half compared to 2001. The numbers of horses and goats also declined.

**Most fishing is for consumption:** Fisheries continued to be dominated by subsistence and semi-subsistence fishing. Only a few (4%) large fishing organisations or households engaged in commercial fishing. Hand line fishing continued to be the main method of fishing with tuna and reef finfish as the main species harvested. Sea cucumber harvesting increased in Vava'u.

**Most forestry is for consumption:** Forestry was 86% subsistence or semi-subsistence. Sandalwood was still being produced for commercial purposes in Vava'u.

**Most handicrafts are for consumption:** Handicraft making expanded with more households engaged, mainly for subsistence and semi-subsistence purposes. Handicraft making was more wide spread in the Niua and Ha'apai regions as compared to Tongatapu, Vava'u and the 'Eua regions.

# 10.3 Challenges

Tonga remains largely self-sufficient in terms of food production and housing materials. Despite natural disasters such as hurricanes, Tonga is able to sustain its food security at a level well above many other nations. The challenge therefore, is to decide whether to be more than a subsistence economy. While there is land available for cropping and livestock and abundant food in the surrounding sea, there remains a strong incentive to maintain a traditional island lifestyle. It provides for the basic needs of the population and a safe haven for Tongans returning or visiting from overseas. The challenge to commercialise has to be weighed against the appeal of the simplicity and independence that subsistence provides.

**Key question:** What sort of 'future Tonga' is envisaged?

The drift to urban areas (41%), to Tongatapu (75%) and to overseas destinations suggests that many Tongans desire a different way of life however. Urbanisation does not eliminate agricultural production as can be seen in the use of town allotments, leased or borrowed land use and the retention of bush allotments for agricultural production. But it does reduce the workforce in rural areas. It also reflects the drive towards consumerism and an increased appetite for involvement in the world economy.

**Key questions:** Is the drift towards urban areas and overseas destinations inevitable or could Tonga contemplate retaining its young population? What impact is urban drift having on rural Tonga? What is required to secure Tonga's food supply in the future?

This phenomenon affects the young people especially, and there are a large proportion of them in most households.

**Key question:** How well are they being prepared for the world they will face if they leave the rural sector and/or Tonga itself? Thought must be given to equipping young Tongans for the pathways they need to negotiate the life challenges they will face.

Tonga's economy is very focused on subsistence agriculture. There are some examples of commercial activities such as sea cucumber harvesting and sandal wood production in Vava'u. There are small numbers of commercial fisheries and livestock producers.

Key question: If Tonga wants a stronger economic base to engage more robustly with the rest of the world, what could the Kingdom offer world or neighbouring markets? The drawbacks identified by the census respondents reflected a need for thinking outside the current agriculture-based square. Some of the main drawbacks identified by farmers included lack of input resources, lack of finance, lack of management skill and lack of market opportunity. All of these can be viewed in terms of immediate production requirements. Predictably they also identified infrastructure such as road, land and sea transport and water supply in rural areas and outer-islands as major challenges for agriculture development.

Key questions: What are Tonga's future agriculture needs? Would investment in infrastructure, education, agricultural inputs and marketing be the best investment for Tonga? Or should alternative investment be considered a higher priority? In order to make sound decisions about these questions and others there is a serious need to for accurate and up-to-date statistics. The lack of up-to-date and accurate agriculture statistics has also been identified by policy makers as one of the biggest challenges in trying to make informed policy decisions for this sector. The 2015 TNAC provided information that many stakeholders are looking forward to using for various policy discussions.

Implementation of the 2015 TNAC has not been free from a number of challenges. Some of the lessons learnt will help improve the quality of future agriculture censuses run in Tonga and other islands in the Pacific.

The purpose of this Report is to report and analyse the data from the 2015 TNAC, highlighting some of the key findings. Some of the data may have not been analysed or released in this Report due to time limitation but some of the data can be released upon request from MAFFF or Statistics Department who house the 2015 TNAC metadata.

#### 10.4 Recommendations

### a. Do not through the fish out with the pond water

While it is tempting to recommend an immediate priority on commercialisation and economic development, there are many desirable aspects to subsistence living. Some people in more developed countries actively seek this way of life. So there should be careful consideration given to the aspirations of the local people and to the impacts of commercialisation before launching into full scale economic development.

### b. Work smarter, not harder

No doubt there are efficiencies and management approaches that could benefit Tongan agricultural activity. These should supplement local practices rather than assume superiority over them. Tongan graduates should be encouraged to conduct research and to invest knowledge back into Tongan agricultural practice. For example, environmentally friendly land fertilisation and pest control; ways to improve animal husbandry and crop productivity; fish quota management.

#### c. Invest in the young people

If we accept that many will leave their rural homes and migrate to urban and overseas destinations then there needs to be a strategic investment in preparing them for their futures. Many will reinvest knowledge and financial support so this is a sound investment. For example, scholarships could be offered to students to study agriculture and economic development applicable to Pacific environments. There should be a focus on practical resilience skills and attributes – English language and cultural practices of likely destination countries.

# d. Make the most of what Tonga already offers

There are ways to make better use of Tonga's resources – land, crop choices, stock security, marine harvesting. Although some land lies fallow for cultural and recovery reasons, there is still much underutilised arable land. Crop choices could include produce that neighbouring markets desire. 12% cattle and 14% pork loss and theft is unacceptably high and needs to be addressed.

#### 10.5 Conclusion

The 2015 TNAC has provided up-to-date agriculture statistics that government, businesses, private sector, individual households and people of Tonga the opportunity to understand the changes and developments that have taken place in the agriculture sector over the last 14 years.

The 2015 TNAC data also offers policy makers the opportunity to make well-informed decision makings. Limitations associated with the data must be acknowledged and properly noted when using the 2015 TNAC agriculture statistics.

Going forward it is strongly recommended that a more regular census and survey of the agriculture sector should be in place for the Kingdom of Tonga.

#### 11. Statistical Tables

#### 11.1 List of Statistical Tables

- Table 1: Total number of agricultural active households by type of holding 2015
- Table 2: Total number of agricultural active households in cropping 2015.
- Table 3: Total number of agricultural active households in livestock 2015
- Table 4: Total number of agricultural active households in fisheries 2015
- Table 5: Total number of agricultural active households in handicrafts 2015
- Table 6: Total number of agricultural active households in forestry 2015
- Table 7: Total agriculture land area bush and town allotments (acres) 2015
- Table 8: Total land area cultivated in acres by five most common annual crops (acres) 2015
- Table 9: Total land area cultivated in acres by five most common perennial crops (acres) 2015
- Table10: Total number of livestock by species type 2015
- Table11: Total nos. of households engaged in fishing of five main species 2015
- Table12: Total number of households engaged in handicraft making by proportion sold 2015
- Table13: Number of households and number of parcels (town/bush allotment) 2015
- Table14: Number of town allotment parcels by land tenure at village level 2015
- Table15: Total area of town allotment by land tenure by villages (sq. meters) 2015
- Table16: Number of town allotment parcels by land use and by village 2015
- Table 17: Area of town allotment by land use and by villages (sq.meters) 2015
- Table18: Total number of households with bush allotment and number of parcels for owned bush allotment by location of households 2015
- Table19: Total number of households with bush allotment and area in acres by location of households 2015
- Table 20: Area of bush allotment in acres by the location of the bush allotment -2015
- Table 21: Gender of head of agriculture active households 2015
- Table 22: Relation of members to head of agricultural active households 2015
- Table 23: Number of agricultural active households members by 5 years age group 2015
- Table 24: Number of agricultural active households members by 5 years age group by gender- 2015
- Table 25: Number of agricultural active households members by education levels 2015
- Table 26: Number of agricultural active households members by employment status 2015
- Table 27: Number of agricultural active households members by employment status 2015
- Table 28: Number of agricultural active household members by main agriculture activity 2015
- Table 29: Number of agricultural active households members by activity in the holding 2015
- Table 30: Area in acres of top 10 perennial crops cultivated by location of households 2015
- Table 31: Area in acres of common crops cultivated by method of planting 2015
- Table 32: Number plants and area in acres of cultivated crops by classification and by method of planting 2015

- Table 33: Number of plants and area in acres of cultivated crops by classification and by type of planting 2015
- Table 34: Area in acres of common crops cultivated by type of holdings 2015
- Table 35: Number of common trade units of harvested common crops 2015
- Table 36: Number of households having livestock species and number of species by each livestock species 2015
- Table 37: Number of households owning each type of cattle 2015
- Table 38: Number of cattle of each type of cattle 2015
- Table 39: Number of households owning each type of sheep and goats and number of each type of sheep and goats 2015
- Table 40: Number of households owning each type of chicken, ducks, dogs and cats 2015
- Table 41: Number of chicken, ducks, dogs and cats 2015
- Table 42: Number of households keeping cattle by size of cattle in the holding by location of household 2015
- Table 43: Number of cattle by size by location of household 2015
- Table 44: Number of households keeping pigs by size of pigs by location of household 2015
- Table 45: Number of pigs, by size of pigs by location of household 2015
- Table 46: Number of households keeping horses by size of horses by location of household 2015
- Table 47: Number of horses by size of horses by location of household 2015
- Table 48: Number of households keeping sheep by size by location of household 2015
- Table 49: Number of households keeping goats by size by location of household 2015
- Table 50: Number of goats by Size by location of household 2015
- Table 51: Number of households keeping chickens by size by location of household 2015
- Table 52: Number of chickens by size by location of household 2015
- Table 53: Number of households keeping ducks by size by location of household 2015
- Table 54: Number of ducks by size by location of household 2015
- Table 55: Number of each type of livestock species dispose for consumption -2015
- Table 56: Number of each type of livestock species dispose for social obligations 2015
- Table 57: Number of each type of livestock species sold 2015
- Table 58: Value in Tongan pa'anga of each type of livestock species sold 2015
- Table 59: Number of each livestock species lost 2015
- Table 60: Value in Tongan pa'anga of each livestock species lost 2015
- Table 61: Number of households active in livestock and uses the veterinany services 2015
- Table 62: Number of active households who uses the vaccination services by livestock species 2015
- Table 63: Number of active households who uses the artificial insemination services by livestock species 2015
- Table 64: Number of active households who uses the castration services by livestock species 2015
- Table 65: Number of active households who uses each type of fishing 2015
- Table 66: Number of active households and species harvested 2015
- Table 67: Number of fishing households by habitat type 2015
- Table 68: Average number of trips per week bu each type of fishing 2015
- Table 69: Average person hour per trip by each type of fishing 2015
- Table 70: Average value of fish sold by district and type of fishing (Tongan pa'anga) 2015

- Table 71: Season of fishing and time of fishing by number of households 2015
- Table 72: Number of trees of the top 10 trees in town allotment 2015
- Table 73: Number of trees grown in bush allotment as source of food 2015
- Table 74: Number of trees grown for timber and high value wood in bush allotments 2015
- Table 75: Number of trees with a purpose for handicrafts in bush allotments 2015
- Table 76: Number of trees with a purpose for medical in bush allotments 2015
- Table 77: Number of trees with a purpose for other uses in bush allotments 2015
- Table 78: Number of households growing trees with a purpose as source of food in bush allotments 2015
- Table 79: Number of households growing trees with a purpose for timber and high value wood in bush allotments
- Table 80: Number of households growing trees with a purpose for handicrafts in bush allotments
- Table 81: Number of households growing trees with a purpose for medical in bush allotments 2015
- Table 82: Number of households growing trees with a purpose for other uses in bush allotments
- Table 83: Proportion of raw materials for handicraft bought 2015
- Table 84: District by proportion of raw materials for handicraft sold 2015
- Table 85: District by proportion of finished product of handicrafts sold 2015
- Table 86: Total value of raw materials and finished product sold 2015
- Table 87: Number of household engage in group production of handicrafts (katoanga) 2015
- Table 88: Number of household use permanent labourers and number of labourers by gender 2015
- Table 89: Labourers hours work and sum of wages by gender 2015
- Table 90: Other benefits received by labourer 2015
- Table 91: Number of agriculture active households with the proportion of their total income generated from agriculture activity (%) 2015
- Table 92: Total number of agriculture active households with source and purpose of loan 2015
- Table 93: Total number of households by their first choice for the agriculture drawbacks 2015
- Table 94: Total number of households by their second choice of agriculture drawbacks 2015
- Table 95: Total number of households by their third choice of agriculture drawbacks 2015

# 11.2 Statistical tables

Table 1: Total number of agricultural active households by type of holding - 2015

|                     | Ag           | riculture active h |                    |             |                   | eholds   | loraling 2 |       |           | Or          | ganisations |            |            |
|---------------------|--------------|--------------------|--------------------|-------------|-------------------|----------|------------|-------|-----------|-------------|-------------|------------|------------|
| District            | Tatal        | Agriculture active | Non<br>agriculture | Tatal       | المرابات المرابات | Family   | Joint      | Tatal | Daliniaus | Caananatius |             | 0          | Semi-      |
| District            | Total        | households         | households         | Total       | Individual        | Family   | Operation  | Total | Religious | Cooperative | Company     | Government | government |
| TONGA               | 13944        | 13944              | 0                  | 13936       | 13340             | 503      | 93         | 8     | 4         | 0           | 0           | 4          | 0          |
| Tongatapu           | 9963         | 9963               | 0                  | 9958        | 9557              | 341      | 60         | 5     | 3         | 0           | 0           | 2          | 0          |
| Kolofo'ou           | 2271         | 2271               | 0                  | 2271        | 2137              | 115      | 19         | 0     | 0         | 0           | 0           | 0          | 0          |
| Kolomotu'a          | 1863         | 1863               | 0                  | 1863        | 1774              | 56       | 33         | 0     | 0         | 0           | 0           | 0          | 0          |
| Vaini               | 1849         | 1849               | 0                  | 1845        | 1781              | 63       | 1          | 4     | 2         | 0           | 0           | 2          | 0          |
| Tatakamotonga       | 1138         | 1138               | 0                  | 1137        | 1130              | 7        | 0          | 1     | 1         | 0           | •           | 0          | 0          |
| Lapaha              | 1149<br>1133 | 1149               | 0                  | 1149        | 1110              | 38       | 1          | 0     | 0<br>0    | 0           | 0           | 0          | 0          |
| Nukunuku<br>Kolovai | 560          | 1133<br>560        | 0                  | 1133<br>560 | 1078<br>547       | 51<br>11 | 4<br>2     | 0     | 0         | 0           | 0           | 0          | 0          |
|                     |              |                    | 0                  | 2190        |                   |          |            | 1     | 0         | 0           | 0           | 0          | 0          |
| Vava'u<br>Neiafu    | 2191<br>798  | 2191               | -                  | 797         | 2104              | 64<br>39 | 22<br>5    | 1     | 0         | 0           | 0           | 1          | 0          |
| Pangaimotu          | 183          | 798<br>183         | 0                  | 183         | 753<br>182        | 0        | 5<br>1     | 0     | 0         | 0           | 0           | 0          | 0          |
| Hahake              | 323          | 323                | 0                  | 323         | 314               | 9        | 0          | 0     | 0         | 0           | 0           | 0          | 0          |
| Leimatu'a           | 396          | 396                | 0                  | 396         | 380               | 8        | 8          | 0     | 0         | 0           | 0           | 0          | 0          |
| Hihifo              | 340          | 340                | 0                  | 340         | 327               | 5        | 8          | 0     | 0         | 0           | 0           | 0          | 0          |
| Motu                | 151          | 151                | 0                  | 151         | 148               | 3        | 0          | 0     | 0         | 0           | 0           | 0          | 0          |
|                     | 916          | 916                | 0                  | 915         | 865               | 47       | 3          | 1     | 0         | 0           | 0           |            | 0          |
| Ha'apai             |              |                    |                    |             |                   |          |            | '     |           |             |             | 1          | -          |
| Pangai Hp           | 330          | 330                | 0                  | 329         | 299               | 28       | 2          |       | 0         | 0           | 0           | 1          | 0          |
| Foa                 | 192          | 192                | 0                  | 192         | 186               | 6        | 0          | 0     | 0         | 0           | 0           | 0          | 0          |
| Lulunga             | 124          | 124                | 0                  | 124         | 117               | 7        | 0          | 0     | 0         | 0           | 0           | 0          | 0          |
| Mu'omu'a            | 91           | 91                 | 0                  | 91          | 87                | 3        | 1          | 0     | 0         | 0           | 0           | 0          | 0          |
| Ha'ano              | 82           | 82                 | 0                  | 82          | 81                | 1        | 0          | 0     | 0         | 0           | 0           | 0          | 0          |
| Uiha                | 97           | 97                 | 0                  | 97          | 95                | 2        | 0          | 0     | 0         | 0           | 0           | 0          | 0          |
| 'Eua                | 620          | 620                | 0                  | 619         | 583               | 33       | 3          | 1     | 1         | 0           | 0           | 0          | 0          |
| 'Eua Motu'a         | 347          | 347                | 0                  | 346         | 344               | 2        | 0          | 1     | 1         | 0           | 0           | 0          | 0          |
| 'Eua Fo'ou          | 273          | 273                | 0                  | 273         | 239               | 31       | 3          | 0     | 0         | 0           | 0           | 0          | 0          |
| Niuas               | 254          | 254                | 0                  | 254         | 231               | 18       | 5          | 0     | 0         | 0           | 0           | 0          | 0          |
| Niuatoputapu        | 152          | 152                | 0                  | 152         | 143               | 9        | 0          | 0     | 0         | 0           | 0           | 0          | 0          |
| Niuafo'ou           | 102          | 102                | 0                  | 102         | 88                | 9        | 5          | 0     | 0         | 0           | 0           | 0          | 0          |

Table 2: Total number of agricultural active households in cropping - 2015

|               |        | Crop        | oping               |            |
|---------------|--------|-------------|---------------------|------------|
| District      | TOTAL  | Subsistence | Semi<br>subsistence | Commercial |
| TONGA         | 10,296 | 3,849       | 6,358               | 89         |
| Tongatapu     | 6,677  | 2,331       | 4,272               | 74         |
| Kolofo'ou     | 635    | 269         | 361                 | 5          |
| Kolomotu'a    | 894    | 405         | 485                 | 4          |
| Vaini         | 1,636  | 708         | 913                 | 15         |
| Tatakamotonga | 964    | 344         | 600                 | 20         |
| Lapaha        | 931    | 226         | 693                 | 12         |
| Nukunuku      | 1,065  | 265         | 790                 | 10         |
| Kolovai       | 552    | 114         | 430                 | 8          |
| Vava'u        | 2,006  | 1,052       | 946                 | 8          |
| Neiafu        | 321    | 116         | 203                 | 2          |
| Pangaimotu    | 143    | 92          | 51                  | 0          |
| Hahake        | 374    | 269         | 105                 | 0          |
| Leimatu'a     | 516    | 291         | 223                 | 2          |
| Hihifo        | 496    | 213         | 279                 | 4          |
| Motu          | 156    | 71          | 85                  | 0          |
| Ha'apai       | 824    | 280         | 543                 | 1          |
| Pangai Hp     | 229    | 57          | 172                 | 0          |
| Foa           | 186    | 71          | 115                 | 0          |
| Lulunga       | 131    | 35          | 95                  | 1          |
| Mu'omu'a      | 89     | 29          | 60                  | 0          |
| Ha'ano        | 77     | 42          | 35                  | 0          |
| Uiha          | 112    | 46          | 66                  | 0          |
| 'Eua          | 514    | 91          | 421                 | 2          |
| 'Eua Motu'a   | 289    | 75          | 212                 | 2          |
| 'Eua Fo'ou    | 225    | 16          | 209                 | 0          |
| Niuas         | 275    | 95          | 176                 | 4          |
| Niuatoputapu  | 179    | 54          | 121                 | 4          |
| Niuafo'ou     | 96     | 41          | 55                  | 0          |

Table 3: Total number of agricultural active households in livestock - 2015

|               |        | Live        | stock               |            |
|---------------|--------|-------------|---------------------|------------|
| District      | TOTAL  | Subsistence | Semi<br>subsistence | Commercial |
| TONGA         | 12,859 | 3,443       | 9,257               | 159        |
| Tongatapu     | 9,077  | 2,730       | 6,286               | 61         |
| Kolofo'ou     | 2,108  | 662         | 1,442               | 4          |
| Kolomotu'a    | 1,624  | 481         | 1,135               | 8          |
| Vaini         | 1,673  | 519         | 1,142               | 12         |
| Tatakamotonga | 1,060  | 321         | 727                 | 12         |
| Lapaha        | 1,072  | 268         | 795                 | 9          |
| Nukunuku      | 1,025  | 338         | 679                 | 8          |
| Kolovai       | 515    | 141         | 366                 | 8          |
| Vava'u        | 2,080  | 400         | 1,638               | 42         |
| Neiafu        | 774    | 136         | 630                 | 8          |
| Pangaimotu    | 172    | 36          | 135                 | 1          |
| Hahake        | 311    | 62          | 240                 | 9          |
| Leimatu'a     | 371    | 79          | 283                 | 9          |
| Hihifo        | 322    | 75          | 241                 | 6          |
| Motu          | 130    | 12          | 109                 | 9          |
| Ha'apai       | 869    | 171         | 668                 | 30         |
| Pangai Hp     | 319    | 62          | 251                 | 6          |
| Foa           | 182    | 41          | 136                 | 5          |
| Lulunga       | 118    | 21          | 89                  | 8          |
| Mu'omu'a      | 80     | 22          | 54                  | 4          |
| Ha'ano        | 78     | 11          | 63                  | 4          |
| Uiha          | 92     | 14          | 75                  | 3          |
| 'Eua          | 598    | 107         | 476                 | 15         |
| 'Eua Motu'a   | 333    | 55          | 269                 | 9          |
| 'Eua Fo'ou    | 265    | 52          | 207                 | 6          |
| Niuas         | 235    | 35          | 189                 | 11         |
| Niuatoputapu  | 137    | 16          | 115                 | 6          |
| Niuafo'ou     | 98     | 19          | 74                  | 5          |

Table 4: Total number of agricultural active households in fisheries - 2015

|               |       | Fish        | eries               |            |
|---------------|-------|-------------|---------------------|------------|
| District      | TOTAL | Subsistence | Semi<br>subsistence | Commercial |
| TONGA         | 2,360 | 1,267       | 997                 | 96         |
| Tongatapu     | 980   | 376         | 520                 | 84         |
| Kolofo'ou     | 286   | 96          | 145                 | 45         |
| Kolomotu'a    | 96    | 33          | 58                  | 5          |
| Vaini         | 137   | 63          | 59                  | 15         |
| Tatakamotonga | 74    | 54          | 17                  | 3          |
| Lapaha        | 202   | 64          | 127                 | 11         |
| Nukunuku      | 79    | 23          | 52                  | 4          |
| Kolovai       | 106   | 43          | 62                  | 1          |
| Vava'u        | 835   | 590         | 236                 | 9          |
| Neiafu        | 214   | 160         | 53                  | 1          |
| Pangaimotu    | 101   | 63          | 35                  | 3          |
| Hahake        | 166   | 119         | 46                  | 1          |
| Leimatu'a     | 123   | 99          | 23                  | 1          |
| Hihifo        | 143   | 101         | 42                  | 0          |
| Motu          | 88    | 48          | 37                  | 3          |
| Ha'apai       | 317   | 149         | 165                 | 3          |
| Pangai Hp     | 83    | 50          | 32                  | 1          |
| Foa           | 69    | 34          | 35                  | 0          |
| Lulunga       | 54    | 28          | 26                  | 0          |
| Mu'omu'a      | 38    | 9           | 27                  | 2          |
| Ha'ano        | 45    | 19          | 26                  | 0          |
| Uiha          | 28    | 9           | 19                  | 0          |
| 'Eua          | 69    | 28          | 41                  | 0          |
| 'Eua Motu'a   | 36    | 11          | 25                  | 0          |
| 'Eua Fo'ou    | 33    | 17          | 16                  | 0          |
| Niuas         | 159   | 124         | 35                  | 0          |
| Niuatoputapu  | 94    | 63          | 31                  | 0          |
| Niuafo'ou     | 65    | 61          | 4                   | 0          |

Table 5: Total number of agricultural active households in handicrafts - 2015

|               |       | Hai         | ndicraft            |            |
|---------------|-------|-------------|---------------------|------------|
| District      | TOTAL | Subsistence | Semi<br>subsistence | Commercial |
| TONGA         | 6,151 | 2,655       | 3,230               | 266        |
| Tongatapu     | 3,481 | 1,345       | 1,945               | 191        |
| Kolofo'ou     | 605   | 220         | 312                 | 73         |
| Kolomotu'a    | 642   | 287         | 345                 | 10         |
| Vaini         | 700   | 222         | 430                 | 48         |
| Tatakamotonga | 300   | 109         | 172                 | 19         |
| Lapaha        | 618   | 332         | 256                 | 30         |
| Nukunuku      | 449   | 117         | 327                 | 5          |
| Kolovai       | 167   | 58          | 103                 | 6          |
| Vava'u        | 1,376 | 835         | 502                 | 39         |
| Neiafu        | 309   | 221         | 86                  | 2          |
| Pangaimotu    | 140   | 95          | 40                  | 5          |
| Hahake        | 254   | 142         | 109                 | 3          |
| Leimatu'a     | 286   | 172         | 109                 | 5          |
| Hihifo        | 279   | 136         | 119                 | 24         |
| Motu          | 108   | 69          | 39                  | 0          |
| Ha'apai       | 687   | 265         | 405                 | 17         |
| Pangai Hp     | 228   | 92          | 126                 | 10         |
| Foa           | 144   | 48          | 95                  | 1          |
| Lulunga       | 93    | 37          | 55                  | 1          |
| Mu'omu'a      | 74    | 31          | 41                  | 2          |
| Ha'ano        | 69    | 23          | 46                  | 0          |
| Uiha          | 79    | 34          | 42                  | 3          |
| 'Eua          | 396   | 137         | 244                 | 15         |
| 'Eua Motu'a   | 273   | 87          | 175                 | 11         |
| 'Eua Fo'ou    | 123   | 50          | 69                  | 4          |
| Niuas         | 211   | 73          | 134                 | 4          |
| Niuatoputapu  | 127   | 49          | 76                  | 2          |
| Niuafo'ou     | 84    | 24          | 58                  | 2          |

Table 6: Total number of agricultural active households in forestry - 2015

|               |       | For         | estry               |            |
|---------------|-------|-------------|---------------------|------------|
| District      | Total | Subsistence | Semi<br>Subsistence | Commercial |
| TONGA         | 2,469 | 577         | 1,548               | 344        |
| Tongatapu     | 1,070 | 296         | 663                 | 111        |
| Kolofo'ou     | 88    | 25          | 57                  | 6          |
| Kolomotu'a    | 79    | 39          | 32                  | 8          |
| Vaini         | 325   | 58          | 223                 | 44         |
| Tatakamotonga | 187   | 44          | 128                 | 15         |
| Lapaha        | 179   | 42          | 106                 | 31         |
| Nukunuku      | 157   | 68          | 82                  | 7          |
| Kolovai       | 55    | 20          | 35                  | 0          |
| Vava'u        | 953   | 154         | 577                 | 222        |
| Neiafu        | 110   | 70          | 38                  | 2          |
| Pangaimotu    | 74    | 0           | 36                  | 38         |
| Hahake        | 206   | 16          | 136                 | 54         |
| Leimatu'a     | 241   | 27          | 148                 | 66         |
| Hihifo        | 283   | 36          | 191                 | 56         |
| Motu          | 39    | 5           | 28                  | 6          |
| Ha'apai       | 10    | 1           | 9                   | 0          |
| Pangai Hp     | 0     | 0           | 0                   | 0          |
| Foa           | 10    | 1           | 9                   | 0          |
| Lulunga       | 0     | 0           | 0                   | 0          |
| Mu'omu'a      | 0     | 0           | 0                   | 0          |
| Ha'ano        | 0     | 0           | 0                   | 0          |
| Uiha          | 0     | 0           | 0                   | 0          |
| 'Eua          | 395   | 112         | 280                 | 3          |
| 'Eua Motu'a   | 193   | 101         | 90                  | 2          |
| 'Eua Fo'ou    | 202   | 11          | 190                 | 1          |
| Niuas         | 41    | 14          | 19                  | 8          |
| Niuatoputapu  | 18    | 2           | 9                   | 7          |
| Niuafo'ou     | 23    | 12          | 10                  | 1          |

Table 7: Total agriculture land area – bush and town allotments (acres) - 2015

| Table 7. Total ag |                               |         |                |                | <u> </u>       | e Land Area |                                |                                   |   |
|-------------------|-------------------------------|---------|----------------|----------------|----------------|-------------|--------------------------------|-----------------------------------|---|
|                   |                               |         | Bush           | allotment a    | griculture     | Land area ( | acres)                         |                                   | Town allotment                          |
|                   | Total<br>Agricult<br>ure land | Total   | Perennial crop | Annual<br>crop | Animal<br>yard | Pasture     | Fallow<br>less than<br>5 years | Fallow 5<br>years<br>and<br>above | agricultu<br>re Land<br>area<br>(acres) |
| District          | (acres)                       | (Acres) | (Acres)        | (Acres)        | (Acres)        | (Acres)     | (Acres)                        | (Acres)                           | (Acres)                                 |
| TONGA             | 66,406                        | 66,202  | 3,207          | 23,999         | 421            | 4,858       | 25,445                         | 8,272                             | 204                                     |
| Tongatapu         | 42,663                        | 42,545  | 1,163          | 18,148         | 176            | 3,885       | 16,006                         | 3,166                             | 118                                     |
| Kolofo'ou         | 3,999                         | 3,975   | 81             | 1,617          | 19             | 533         | 1,411                          | 314                               | 24                                      |
| Kolomotu'a        | 4,066                         | 4,055   | 62             | 2,023          | 37             | 329         | 1,325                          | 280                               | 11                                      |
| Vaini             | 9,679                         | 9,657   | 251            | 3,792          | 17             | 674         | 4,071                          | 853                               | 22                                      |
| Tatakamotonga     | 7,772                         | 7,751   | 235            | 2,465          | 8              | 1,490       | 2,273                          | 1,281                             | 21                                      |
| Lapaha            | 7,596                         | 7,580   | 376            | 2,630          | 36             | 444         | 3,926                          | 169                               | 17                                      |
| Nukunuku          | 6,030                         | 6,014   | 114            | 3,675          | 49             | 206         | 1,804                          | 167                               | 16                                      |
| Kolovai           | 3,520                         | 3,513   | 44             | 1,947          | 12             | 210         | 1,195                          | 105                               | 7                                       |
| Vava'u            | 11,540                        | 11,513  | 1,343          | 2,424          | 76             | 571         | 4,636                          | 2,463                             | 28                                      |
| Neiafu            | 1,680                         | 1,662   | 155            | 574            | 5              | 136         | 586                            | 207                               | 17                                      |
| Pangaimotu        | 1,103                         | 1,102   | 36             | 164            | 0              | 87          | 426                            | 389                               | 1                                       |
| Hahake            | 2,032                         | 2,030   | 87             | 330            | 46             | 141         | 910                            | 516                               | 2                                       |
| Leimatu'a         | 3,135                         | 3,132   | 379            | 545            | 24             | 118         | 1,159                          | 908                               | 3                                       |
| Hihifo            | 2,481                         | 2,477   | 611            | 595            | -              | 90          | 891                            | 290                               | 4                                       |
| Motu              | 1,110                         | 1,109   | 76             | 215            | 1              | -           | 665                            | 152                               | 1                                       |
| Ha'apai           | 4,521                         | 4,507   | 158            | 1,643          | 9              | 43          | 2,277                          | 378                               | 14                                      |
| Pangai Hp         | 1,831                         | 1,824   | 15             | 607            | 7              | 16          | 926                            | 253                               | 7                                       |
| Foa               | 853                           | 850     | 99             | 294            | 2              | 24          | 430                            | 1                                 | 4                                       |
| Lulunga           | 466                           | 465     | 14             | 273            | -              | -           | 165                            | 13                                | 1                                       |
| Mu'omu'a          | 600                           | 600     | 15             | 172            | -              | -           | 329                            | 84                                | 1                                       |
| Ha'ano            | 182                           | 181     | 13             | 94             | -              | -           | 73                             | 1                                 | 1                                       |
| Uiha              | 589                           | 588     | 2              | 203            | -              | 3           | 353                            | 27                                | 1                                       |
| 'Eua              | 4,993                         | 4,964   | 443            | 1,160          | 159            | 351         | 2,114                          | 737                               | 29                                      |
| 'Eua Motu'a       | 2,977                         | 2,968   | 195            | 572            | 100            | 315         | 1,251                          | 535                               | 9                                       |
| 'Eua Fo'ou        | 2,016                         | 1,996   | 248            | 587            | 59             | 36          | 863                            | 203                               | 20                                      |
| Niuas             | 2,688                         | 2,674   | 100            | 624            | 2              | 8           | 412                            | 1,527                             | 14                                      |
| Niuatoputapu      | 1,576                         | 1,573   | 63             | 475            | 2              | 8           | 362                            | 663                               | 2                                       |
| Niuafo'ou         | 1,112                         | 1,101   | 37             | 149            |                |             | 50                             | 865                               | 12                                      |

Table 8: Total land area cultivated in acres by five most common annual crops (acres) - 2015

|               |                      | Тор       | o 5 Annual Crop         | DS .                        |                              |
|---------------|----------------------|-----------|-------------------------|-----------------------------|------------------------------|
| District      | Cassava<br>(Manioke) | Yam (Ufi) | Yautia (Talo<br>Futuna) | Sweet<br>potato<br>(Kumala) | Swam taro<br>(Talo<br>Tonga) |
| TONGA         | 10,207               | 5,315     | 2,565                   | 1,901                       | 1,627                        |
| Tongatapu     | 8,160                | 4,248     | 1,956                   | 1,408                       | 1,216                        |
| Kolofo'ou     | 890                  | 353       | 181                     | 84                          | 183                          |
| Kolomotu'a    | 844                  | 426       | 222                     | 99                          | 215                          |
| Vaini         | 1,809                | 726       | 356                     | 301                         | 301                          |
| Tatakamotonga | 945                  | 699       | 233                     | 222                         | 78                           |
| Lapaha        | 917                  | 1,023     | 267                     | 235                         | 48                           |
| Nukunuku      | 1,727                | 673       | 545                     | 264                         | 280                          |
| Kolovai       | 1,028                | 348       | 153                     | 203                         | 111                          |
| Vava'u        | 800                  | 585       | 248                     | 154                         | 130                          |
| Neiafu        | 162                  | 165       | 47                      | 32                          | 37                           |
| Pangaimotu    | 77                   | 30        | 14                      | 12                          | 4                            |
| Hahake        | 115                  | 134       | 21                      | 11                          | 8                            |
| Leimatu'a     | 149                  | 110       | 60                      | 55                          | 32                           |
| Hihifo        | 209                  | 98        | 94                      | 28                          | 46                           |
| Motu          | 88                   | 49        | 12                      | 16                          | 4                            |
| Ha'apai       | 815                  | 197       | 136                     | 127                         | 70                           |
| Pangai Hp     | 316                  | 63        | 60                      | 57                          | 22                           |
| Foa           | 141                  | 27        | 28                      | 24                          | 10                           |
| Lulunga       | 128                  | 53        | 16                      | 4                           | 20                           |
| Mu'omu'a      | 83                   | 24        | 12                      | 20                          | 2                            |
| Ha'ano        | 59                   | 8         | 4                       | 12                          | 1                            |
| Uiha          | 89                   | 22        | 16                      | 11                          | 15                           |
| 'Eua          | 291                  | 163       | 161                     | 166                         | 155                          |
| 'Eua Motu'a   | 159                  | 86        | 67                      | 95                          | 64                           |
| 'Eua Fo'ou    | 132                  | 77        | 94                      | 71                          | 92                           |
| Niuas         | 142                  | 121       | 65                      | 46                          | 56                           |
| Niuatoputapu  | 121                  | 82        | 48                      | 28                          | 44                           |
| Niuafo'ou     | 21                   | 40        | 16                      | 18                          | 12                           |

Table 9: Total land area cultivated in acres by five most common perennial crops (acres) - 2015

|               |       | Тор                           | 5 Perrenial Cr | ops                  |                       |
|---------------|-------|-------------------------------|----------------|----------------------|-----------------------|
| District      | Kava  | Paper<br>mullberry<br>(Hiapo) | Vanilla        | Pineapple<br>(Faina) | Pandanus<br>(Louakau) |
| TONGA         | 1,257 | 757                           | 632            | 454                  | 77                    |
| Tongatapu     | 141   | 587                           | 159            | 208                  | 9                     |
| Kolofo'ou     | 20    | 20                            | 12             | 19                   | 0                     |
| Kolomotu'a    | 17    | 12                            | 14             | 16                   | 1                     |
| Vaini         | 30    | 76                            | 15             | 80                   | 6                     |
| Tatakamotonga | 6     | 174                           | 26             | 38                   | 1                     |
| Lapaha        | 21    | 253                           | 67             | 19                   | -                     |
| Nukunuku      | 42    | 28                            | 14             | 18                   | 1                     |
| Kolovai       | 6     | 24                            | 12             | 19                   | 1                     |
| Vava'u        | 805   | 5                             | 341            | 226                  | 8                     |
| Neiafu        | 93    | 1                             | 36             | 28                   | -                     |
| Pangaimotu    | 3     | -                             | 20             | 14                   | -                     |
| Hahake        | 45    | 1                             | 23             | 19                   | 0                     |
| Leimatu'a     | 278   | -                             | 76             | 54                   | 0                     |
| Hihifo        | 361   | 1                             | 155            | 91                   | 8                     |
| Motu          | 25    | 1                             | 31             | 21                   | -                     |
| Ha'apai       | 7     | 92                            | 6              | 7                    | 23                    |
| Pangai Hp     | -     | 10                            | 1              | -                    | -                     |
| Foa           | -     | 80                            | 3              | 2                    | 8                     |
| Lulunga       | 6     | 2                             | -              | 3                    | 2                     |
| Mu'omu'a      | -     | -                             | 3              | 2                    | 10                    |
| Ha'ano        | -     | -                             | -              | 1                    | 2                     |
| Uiha          | 1     | -                             | 1              | 0                    | -                     |
| 'Eua          | 249   | 73                            | 104            | 9                    | 1                     |
| 'Eua Motu'a   | 106   | 55                            | 25             | 2                    | 1                     |
| 'Eua Fo'ou    | 143   | 18                            | 79             | 8                    | -                     |
| Niuas         | 55    | 2                             | 22             | 3                    | 37                    |
| Niuatoputapu  | 14    | 2                             | -              | 2                    | 32                    |
| Niuafo'ou     | 41    |                               | 22             | 1                    | 5                     |

Table 10: Total number of livestock by species type - 2015

|               | Livestock Species |                 |         |       |       |       |         |       |
|---------------|-------------------|-----------------|---------|-------|-------|-------|---------|-------|
| District      | Beef cattle       | Dairy<br>cattle | Pig     | Horse | Sheep | Goat  | Chicken | Duck  |
| TONGA         | 16,755            | 2,007           | 110,310 | 1,942 | 1,240 | 1,744 | 92,071  | 2,705 |
| Tongatapu     | 8,847             | 1,052           | 60,047  | 396   | 653   | 419   | 55,756  | 2,565 |
| Kolofo'ou     | 822               | 168             | 8,845   | 17    | 25    | 32    | 9,776   | 217   |
| Kolomotu'a    | 934               | 113             | 10,177  | 48    | 45    | 95    | 11,554  | 374   |
| Vaini         | 1,408             | 221             | 10,201  | 71    | 152   | 100   | 13,032  | 422   |
| Tatakamotonga | 2,574             | 342             | 8,768   | 107   | 289   | 39    | 7,450   | 405   |
| Lapaha        | 1,534             | 121             | 10,376  | 76    | 26    | 28    | 5,133   | 247   |
| Nukunuku      | 925               | 60              | 6,692   | 51    | 78    | 46    | 5,614   | 407   |
| Kolovai       | 650               | 27              | 4,988   | 26    | 38    | 79    | 3,197   | 493   |
| Vava'u        | 5,130             | 582             | 25,019  | 690   | 283   | 613   | 17,629  | 39    |
| Neiafu        | 1,743             | 526             | 8,001   | 67    | 87    | 259   | 5,137   | 11    |
| Pangaimotu    | 688               | -               | 1,726   | 76    | 8     | 25    | 1,614   | -     |
| Hahake        | 821               | 1               | 4,419   | 125   | 38    | 64    | 3,727   | 12    |
| Leimatu'a     | 1,177             | 10              | 4,661   | 163   | 124   | 22    | 3,034   | 11    |
| Hihifo        | 574               | 43              | 3,676   | 212   | 10    | 68    | 2,633   | 1     |
| Motu          | 127               | 2               | 2,536   | 47    | 16    | 175   | 1,484   | 4     |
| Ha'apai       | 1,318             | 229             | 11,749  | 424   | 9     | 269   | 9,805   | 21    |
| Pangai Hp     | 644               | 197             | 3,452   | 195   | 4     | 80    | 3,273   | 15    |
| Foa           | 503               | -               | 2,076   | 100   | -     | 68    | 1,495   | 4     |
| Lulunga       | 62                | 3               | 2,289   | 1     | -     | 37    | 1,996   | -     |
| Mu'omu'a      | 29                | 23              | 1,198   | 66    | -     | -     | 1,044   | 2     |
| Ha'ano        | 23                | -               | 1,248   | 57    | -     | 41    | 771     | -     |
| Uiha          | 57                | 6               | 1,486   | 5     | 5     | 43    | 1,226   | -     |
| 'Eua          | 1,411             | 144             | 8,434   | 261   | 266   | 329   | 5,170   | 77    |
| 'Eua Motu'a   | 814               | 111             | 5,181   | 178   | 204   | 251   | 2,868   | 30    |
| 'Eua Fo'ou    | 597               | 33              | 3,253   | 83    | 62    | 78    | 2,302   | 47    |
| Niuas         | 49                | -               | 5,061   | 171   | 29    | 114   | 3,711   | 3     |
| Niuatoputapu  | 7                 | -               | 2,341   | 72    | 26    | 85    | 2,091   | -     |
| Niuafo'ou     | 42                | -               | 2,720   | 99    | 3     | 29    | 1,620   | 3     |

Table 11: Total nos. of households engaged in fishing of five main species - 2015

|               | Species         |                     |           |                |         |               |  |
|---------------|-----------------|---------------------|-----------|----------------|---------|---------------|--|
| District      | Reef<br>finfish | Tuna & pelagic fish | Shellfish | Sea<br>cucmber | Lobster | Other species |  |
| TONGA         | 1,386           | 936                 | 710       | 527            | 504     | 1904          |  |
| Tongatapu     | 570             | 326                 | 241       | 131            | 142     | 679           |  |
| Kolofo'ou     | 179             | 85                  | 97        | 25             | 18      | 233           |  |
| Kolomotu'a    | 59              | 21                  | 9         | 5              | 10      | 83            |  |
| Vaini         | 109             | 26                  | 10        | 3              | 11      | 66            |  |
| Tatakamotonga | 59              | 14                  | 24        | 1              | 32      | 38            |  |
| Lapaha        | 98              | 106                 | 39        | 52             | 14      | 82            |  |
| Nukunuku      | 31              | 35                  | 29        | 26             | 26      | 89            |  |
| Kolovai       | 35              | 39                  | 33        | 19             | 31      | 88            |  |
| Vava'u        | 465             | 352                 | 352       | 325            | 229     | 947           |  |
| Neiafu        | 95              | 132                 | 132       | 101            | 113     | 223           |  |
| Pangaimotu    | 60              | 43                  | 28        | 38             | 11      | 143           |  |
| Hahake        | 105             | 29                  | 65        | 62             | 30      | 178           |  |
| Leimatu'a     | 61              | 34                  | 58        | 43             | 18      | 156           |  |
| Hihifo        | 88              | 69                  | 55        | 39             | 27      | 178           |  |
| Motu          | 56              | 45                  | 14        | 42             | 30      | 69            |  |
| Ha'apai       | 190             | 207                 | 93        | 57             | 112     | 205           |  |
| Pangai Hp     | 40              | 41                  | 29        | 20             | 30      | 62            |  |
| Foa           | 43              | 53                  | 10        | 12             | 15      | 33            |  |
| Lulunga       | 43              | 40                  | 21        | 12             | 21      | 50            |  |
| Mu'omu'a      | 23              | 27                  | 17        | 5              | 22      | 29            |  |
| Ha'ano        | 25              | 25                  | 8         | 8              | 10      | 13            |  |
| Uiha          | 16              | 21                  | 8         | -              | 14      | 18            |  |
| 'Eua          | 31              | 35                  | 7         | 6              | 16      | 46            |  |
| 'Eua Motu'a   | 13              | 22                  | 4         | 5              | 9       | 24            |  |
| 'Eua Fo'ou    | 18              | 13                  | 3         | 1              | 7       | 22            |  |
| Niuas         | 130             | 16                  | 17        | 8              | 5       | 27            |  |
| Niuatoputapu  | 69              | 13                  | 16        | 8              | 3       | 20            |  |
| Niuafo'ou     | 61              | 3                   | 1         | -              | 2       | 7             |  |

Table12: Total number of households engaged in handicraft making by proportion sold - 2015

|               |       | Proporti | on of handic | rafts sold | -         |
|---------------|-------|----------|--------------|------------|-----------|
| District      |       |          |              |            |           |
|               | None  | 1 - 25%  | 26 - 50%     | 51 - 75%   | 76 - 100% |
| TONGA         | 2,655 | 1,435    | 1,193        | 602        | 266       |
| Tongatapu     | 1,345 | 794      | 767          | 384        | 191       |
| Kolofo'ou     | 220   | 98       | 120          | 94         | 73        |
| Kolomotu'a    | 287   | 191      | 114          | 40         | 10        |
| Vaini         | 222   | 136      | 182          | 112        | 48        |
| Tatakamotonga | 109   | 68       | 83           | 21         | 19        |
| Lapaha        | 332   | 89       | 113          | 54         | 30        |
| Nukunuku      | 117   | 154      | 121          | 52         | 5         |
| Kolovai       | 58    | 58       | 34           | 11         | 6         |
| Vava'u        | 835   | 297      | 148          | 57         | 39        |
| Neiafu        | 221   | 54       | 24           | 8          | 2         |
| Pangaimotu    | 95    | 29       | 8            | 3          | 5         |
| Hahake        | 142   | 57       | 45           | 7          | 3         |
| Leimatu'a     | 172   | 79       | 22           | 8          | 5         |
| Hihifo        | 136   | 51       | 37           | 31         | 24        |
| Motu          | 69    | 27       | 12           | -          | -         |
| Ha'apai       | 265   | 171      | 123          | 111        | 17        |
| Pangai Hp     | 92    | 80       | 35           | 11         | 10        |
| Foa           | 48    | 16       | 25           | 54         | 1         |
| Lulunga       | 37    | 25       | 18           | 12         | 1         |
| Mu'omu'a      | 31    | 16       | 15           | 10         | 2         |
| Ha'ano        | 23    | 5        | 20           | 21         | -         |
| Uiha          | 34    | 29       | 10           | 3          | 3         |
| 'Eua          | 137   | 112      | 103          | 29         | 15        |
| 'Eua Motu'a   | 87    | 84       | 69           | 22         | 11        |
| 'Eua Fo'ou    | 50    | 28       | 34           | 7          | 4         |
| Niuas         | 73    | 61       | 52           | 21         | 4         |
| Niuatoputapu  | 49    | 48       | 26           | 2          | 2         |
| Niuafo'ou     | 24    | 13       | 26           | 19         | 2         |

Table13: Number of households and number of parcels (town/bush allotment) - 2015

| Table 13. Number of flous | Number of Ho<br>Allotn | ouseholds in |        | cels in Allotment |
|---------------------------|------------------------|--------------|--------|-------------------|
| District                  | Town                   | Bush         | Town   | Bush              |
| TONGA                     | 16,032                 | 8,708        | 17,307 | 12,195            |
| Tongatapu                 | 11,832                 | 5,538        | 12,502 | 7,563             |
| Kolofo'ou                 | 2,804                  | 629          | 2,973  | 758               |
| Kolomotu'a                | 2,497                  | 804          | 2,547  | 1,030             |
| Vaini                     | 2,165                  | 1,191        | 2,317  | 1,839             |
| Tatakamotonga             | 1,246                  | 829          | 1,304  | 1,141             |
| Lapaha                    | 1,229                  | 821          | 1,316  | 1,056             |
| Nukunuku                  | 1,251                  | 820          | 1,321  | 1,133             |
| Kolovai                   | 640                    | 444          | 724    | 606               |
| Vava'u                    | 2,360                  | 1,624        | 2,598  | 2,462             |
| Neiafu                    | 955                    | 348          | 993    | 396               |
| Pangaimotu                | 183                    | 152          | 209    | 210               |
| Hahake                    | 327                    | 300          | 371    | 485               |
| Leimatu'a                 | 399                    | 361          | 450    | 621               |
| Hihifo                    | 343                    | 319          | 390    | 559               |
| Motu                      | 153                    | 144          | 185    | 191               |
| Ha'apai                   | 931                    | 789          | 1,055  | 1,029             |
| Pangai Hp                 | 341                    | 265          | 392    | 337               |
| Foa                       | 193                    | 164          | 212    | 219               |
| Lulunga                   | 126                    | 114          | 139    | 144               |
| Mu'omu'a                  | 92                     | 85           | 108    | 109               |
| Ha'ano                    | 82                     | 71           | 88     | 77                |
| Uiha                      | 97                     | 90           | 116    | 143               |
| 'Eua                      | 643                    | 533          | 827    | 794               |
| 'Eua Motu'a               | 357                    | 300          | 458    | 470               |
| 'Eua Fo'ou                | 286                    | 233          | 369    | 324               |
| Niuas                     | 266                    | 224          | 325    | 347               |
| Niuatoputapu              | 160                    | 134          | 201    | 206               |
| Niuafo'ou                 | 106                    | 90           | 124    | 141               |

Table14: Number of town allotment parcels by land tenure at village level - 2015

|                        |        | Land t | enure (No.) - Par | cels               |        |
|------------------------|--------|--------|-------------------|--------------------|--------|
| Village                | Total  | Owned  | Short-term lease  | Long-term<br>lease | Others |
| TONGA                  | 17,307 | 12,015 | 383               | 494                | 4,415  |
| Tongatapu              | 12,497 | 8,253  | 243               | 298                | 3,703  |
| Kolofo'ou District     | 2,940  | 1,990  | 82                | 107                | 761    |
| Kolofo'ou              | 1,340  | 862    | 47                | 68                 | 363    |
| Ma'ufanga              | 1,143  | 786    | 23                | 28                 | 306    |
| Nukunukumotu           | 10     | 7      | _                 | _                  | 3      |
| 'Oneata                | -      | -      | _                 | _                  |        |
| Popua                  | 338    | 251    | 12                | 9                  | 66     |
| Tukutonga              | 107    | 84     | _                 | 1                  | 22     |
| Pangaimotu             | 1      | -      | _                 | _                  | 1      |
| Fafaa                  | 1      | -      | -                 | 1                  |        |
| 'Onevai                | -      | -      | _                 | _                  |        |
| Ata                    | -      | -      | -                 | _                  |        |
| Velitoa Hahake         | -      | -      | _                 | _                  |        |
| Velitoa Hihifo         | -      | -      | -                 | _                  |        |
| Kolomotu'a District    | 2,556  | 1,760  | 104               | 78                 | 614    |
| Kolomotu'a             | 1,299  | 855    | 67                | 42                 | 335    |
| Haveluloto             | 461    | 328    | 11                | 13                 | 109    |
| Tofoa                  | 520    | 346    | 17                | 20                 | 137    |
| Hofoa                  | 124    | 105    | 4                 | -                  | 15     |
| Puke                   | 118    | 103    | 2                 | 2                  | 11     |
| Sia'atoutai            | 34     | 23     | 3                 | 1                  | 7      |
| Vaini District         | 2,308  | 1,346  | 23                | 35                 | 904    |
| Vaini                  | 631    | 307    | 2                 | 10                 | 312    |
| Malapo                 | 122    | 52     | -                 | 2                  | 68     |
| Longoteme              | 113    | 44     | -                 | 1                  | 68     |
| Folaha                 | 168    | 67     | -                 | 2                  | 99     |
| Nukuhetulu             | 66     | 27     | -                 | -                  | 39     |
| Veitongo               | 211    | 105    | 1                 | 6                  | 99     |
| Ha'ateiho              | 466    | 329    | 4                 | 8                  | 125    |
| Pea                    | 343    | 240    | 16                | 5                  | 82     |
| Tokomololo             | 188    | 175    | -                 | 1                  | 12     |
| Tatakamotonga District | 1,334  | 920    | 4                 | 7                  | 403    |
| Tatakamotonga          | 321    | 214    | -                 | 1                  | 106    |
| Holonga                | 106    | 69     | -                 | -                  | 37     |
| Pelehake               | 141    | 100    | -                 | -                  | 41     |
| Fua'amotu              | 342    | 203    | 1                 | -                  | 138    |
| Nakolo                 | 85     | 72     | -                 | -                  | 13     |
| Ha'asini/Hamula        | 154    | 123    | -                 | 1                  | 30     |

|                   |       | Land tenure (No.) - Parcels |                     |                 |        |  |  |  |  |
|-------------------|-------|-----------------------------|---------------------|-----------------|--------|--|--|--|--|
| Village           | Total | Owned                       | Short-term<br>lease | Long-term lease | Others |  |  |  |  |
| Lavengatonga      | 82    | 61                          | 2                   | 2               | 17     |  |  |  |  |
| Haveluliku        | 32    | 24                          | 1                   | 1               | 6      |  |  |  |  |
| Fatumu            | 71    | 54                          | -                   | 2               | 15     |  |  |  |  |
| Lapaha District   | 1,320 | 717                         | 10                  | 7               | 586    |  |  |  |  |
| Lapaha            | 365   | 219                         | 4                   | 2               | 140    |  |  |  |  |
| Talasiu           | 53    | 37                          | 2                   | -               | 14     |  |  |  |  |
| Hoi               | 79    | 50                          | 1                   | 1               | 27     |  |  |  |  |
| Nukuleka          | 56    | 25                          | -                   | -               | 31     |  |  |  |  |
| Makaunga          | 69    | 31                          | 2                   | -               | 36     |  |  |  |  |
| Talafo'ou         | 71    | 53                          | -                   | -               | 18     |  |  |  |  |
| Manuka            | 50    | 25                          | -                   | 1               | 24     |  |  |  |  |
| Navutoka          | 125   | 64                          | -                   | 1               | 60     |  |  |  |  |
| Kolonga           | 235   | 109                         | -                   | -               | 126    |  |  |  |  |
| Afa               | 74    | 31                          | -                   | 2               | 41     |  |  |  |  |
| Niutoua           | 127   | 66                          | -                   | _               | 61     |  |  |  |  |
| 'Eueiki           | 16    | 7                           | 1                   | _               | 8      |  |  |  |  |
| Fukave            | -     | -                           | -                   | _               | -      |  |  |  |  |
| Nukunuku District | 1,314 | 972                         | 12                  | 46              | 284    |  |  |  |  |
| Nukunuku          | 346   | 250                         | 7                   | 28              | 61     |  |  |  |  |
| Matahau           | 96    | 75                          | -                   | 5               | 16     |  |  |  |  |
| Matafonua         | 38    | 23                          | -                   | 2               | 13     |  |  |  |  |
| Fatai             | 54    | 31                          | 3                   | 1               | 19     |  |  |  |  |
| Lakepa            | 44    | 35                          | 1                   | _               | 8      |  |  |  |  |
| Vaotu'u           | 82    | 58                          | -<br>-              | 5               | 19     |  |  |  |  |
| 'Utulau           | 122   | 78                          | -                   | -               | 44     |  |  |  |  |
| Ha'alalo          | 83    | 59                          | -                   | 1               | 23     |  |  |  |  |
| Ha'akame          | 104   | 78                          | 1                   | 2               | 23     |  |  |  |  |
| Houma             | 345   | 285                         | -<br>-              | 2               | 58     |  |  |  |  |
| Kolovai District  | 725   | 548                         | 8                   | 18              | 151    |  |  |  |  |
| Kolovai           | 132   | 84                          | 5                   | 9               | 34     |  |  |  |  |
| Te'ekiu           | 104   | 82                          | -                   | 2               | 20     |  |  |  |  |
| Masilamea         | 37    | 29                          | -                   | _               | 8      |  |  |  |  |
| Fahefa            | 88    | 61                          | 2                   | 1               | 24     |  |  |  |  |
| Ha'utu            | 39    | 28                          | _<br>1              | 1               | 9      |  |  |  |  |
| Kala'au           | 25    | 18                          | ·<br>-              | ·<br>-          | 7      |  |  |  |  |
| Fo'ui             | 82    | 70                          | -                   | 2               | 10     |  |  |  |  |
| Ha'avakatolo      | 43    | 35                          | -                   | -               | 8      |  |  |  |  |
| 'Ahau             | 55    | 46                          | -                   | _               | 9      |  |  |  |  |
| Kanokupolu        | 52    | 42                          | _                   | 2               | 8      |  |  |  |  |
| Ha'atafu          | 43    | 34                          | _                   | 1               | 8      |  |  |  |  |

|                     | Land tenure (No.) - Parcels |       |            |           |        |  |  |
|---------------------|-----------------------------|-------|------------|-----------|--------|--|--|
|                     | Total                       | Owned | Short-term | Long-term |        |  |  |
| Village             |                             |       | lease      | lease     | Others |  |  |
| 'Atataa             | 25                          | 19    | -          | -         | 6      |  |  |
| Vava'u              | 2,600                       | 1,980 | 104        | 136       | 380    |  |  |
| Neiafu District     | 1,001                       | 717   | 36         | 88        | 160    |  |  |
| Neiafu              | 691                         | 471   | 30         | 75        | 115    |  |  |
| Fungamisi           | 105                         | 91    | -          | 4         | 10     |  |  |
| Falaleu             | 74                          | 54    | 3          | 8         | 9      |  |  |
| Makave              | 51                          | 39    | 2          | -         | 10     |  |  |
| Toula               | 19                          | 12    | -          | -         | 7      |  |  |
| 'Utui               | 47                          | 38    | 1          | 1         | 7      |  |  |
| Ofu                 | 13                          | 11    | -          | -         | 2      |  |  |
| Okoa                | -                           | -     | -          | -         | -      |  |  |
| Olo'ua              | 1                           | 1     | -          | -         | -      |  |  |
| Kenutu              | -                           | -     | -          | -         | -      |  |  |
| Pangaimotu Distirct | 206                         | 158   | 16         | 5         | 27     |  |  |
| Pangaimotu          | 103                         | 78    | 12         | 1         | 12     |  |  |
| 'Utulei             | 26                          | 22    | 2          | 2         | -      |  |  |
| Nga'unoho           | 26                          | 18    | 1          | -         | 7      |  |  |
| 'Utungake           | 51                          | 40    | 1          | 2         | 8      |  |  |
| Tapana              | -                           | -     | -          | -         | -      |  |  |
| Hahake Distict      | 372                         | 306   | 10         | 13        | 43     |  |  |
| Ha'alaufuli         | 79                          | 65    | 2          | -         | 12     |  |  |
| Ha'akio             | 26                          | 19    | 1          | 3         | 3      |  |  |
| Houma               | 29                          | 19    | 2          | 2         | 6      |  |  |
| Mangia              | 16                          | 12    | -          | 3         | 1      |  |  |
| Ta'anea             | 97                          | 89    | 1          | 1         | 6      |  |  |
| Tu'anekivale        | 76                          | 60    | 3          | 2         | 11     |  |  |
| Koloa               | 30                          | 24    | 1          | 2         | 3      |  |  |
| Holeva              | 19                          | 18    | -          | -         | 1      |  |  |
| Leimatu'a Distict   | 447                         | 353   | 18         | 9         | 67     |  |  |
| Leimatu'a           | 197                         | 159   | 11         | 2         | 25     |  |  |
| Holonga             | 72                          | 50    | 3          | 1         | 18     |  |  |
| Feletoa             | 60                          | 44    | 2          | 3         | 11     |  |  |
| Mataika             | 118                         | 100   | 2          | 3         | 13     |  |  |
| Hihifo              | 393                         | 323   | 12         | 7         | 51     |  |  |
| Longomapu           | 112                         | 86    | 3          | 2         | 21     |  |  |
| Taoa                | 95                          | 85    | 3          | 1         | 6      |  |  |
| Tefisi              | 105                         | 90    | 1          | 4         | 10     |  |  |
| Vaimalo             | 19                          | 15    | 2          | -         | 2      |  |  |
| Tu'anuku            | 62                          | 47    | 3          | -         | 12     |  |  |
| Motu Distict        | 181                         | 123   | 12         | 14        | 32     |  |  |

|                    | Land tenure (No.) - Parcels |       |            |           |        |  |  |  |
|--------------------|-----------------------------|-------|------------|-----------|--------|--|--|--|
| Williams           | Total                       | Owned | Short-term | Long-term | Oth    |  |  |  |
| Village            | 9                           | 6     | lease      | lease 2   | Others |  |  |  |
| Kapa               | 24                          | 19    | 1          |           | -      |  |  |  |
| Falevai            | 18                          | 14    | -          | 4         | 1      |  |  |  |
| 'Otea              | 8                           | 3     | 1          | 1         | 2      |  |  |  |
| Lape               | 17                          | 13    | 1          | 1         | 3      |  |  |  |
| Matamaka           | 30                          | 26    | 2          | -         | 2      |  |  |  |
| Nuapapu            | 19                          | 10    | -          | 2         | 2      |  |  |  |
| Ovaka              | 16                          | 8     | 1          | 1         | 7      |  |  |  |
| Taunga             | 40                          | 24    | -          | 1         | 7      |  |  |  |
| Hunga              | 40                          | 24    | 6          | 2         | 8      |  |  |  |
| Foeata             | _                           | -     | -          | -         | -      |  |  |  |
| Vaka'eitu          | -                           | -     | -          | -         | -      |  |  |  |
| Mounu              | -                           | -     | -          | -         | -      |  |  |  |
| 'Eu'eiki           | -                           | -     | -          | -         | -      |  |  |  |
| Mala               | -                           | -     | -          | -         | -      |  |  |  |
| Fofoa              | -                           | -     | -          | -         | -      |  |  |  |
| Ha'apai            | 1,054                       | 865   | 32         | 38        | 119    |  |  |  |
| Pangai Hp District | 388                         | 321   | -          | 12        | 55     |  |  |  |
| Pangai             | 187                         | 152   | -          | 9         | 26     |  |  |  |
| Hihifo             | 140                         | 120   | -          | 3         | 17     |  |  |  |
| Holopeka           | 23                          | 19    | -          | -         | 4      |  |  |  |
| Koulo              | 38                          | 30    | -          | -         | 8      |  |  |  |
| Foa District       | 211                         | 169   | 19         | 3         | 20     |  |  |  |
| Fangale'ounga      | 24                          | 20    | 3          | -         | 1      |  |  |  |
| Fotua              | 38                          | 26    | 3          | 1         | 8      |  |  |  |
| Lotofoa            | 67                          | 51    | 7          | 1         | 8      |  |  |  |
| Faleloa            | 58                          | 49    | 6          | 1         | 2      |  |  |  |
| Ha'afakahenga      | 13                          | 13    | -          | -         | -      |  |  |  |
| Ha'ateiho Si'i     | 11                          | 10    | -          | -         | 1      |  |  |  |
| Lulunga District   | 141                         | 109   | 3          | 7         | 22     |  |  |  |
| Ha'afeva           | 35                          | 25    | 1          | 2         | 7      |  |  |  |
| Tungua             | 28                          | 19    | 1          | 1         | 7      |  |  |  |
| Fotuha'a           | 18                          | 15    | -          | 2         | 1      |  |  |  |
| 'O'ua              | 19                          | 17    | -          | 1         | 1      |  |  |  |
| Matuku             | 14                          | 11    | 1          | 1         | 1      |  |  |  |
| Kotu               | 27                          | 22    | -          | -         | 5      |  |  |  |
| Mu'omu'a District  | 108                         | 92    | -          | 7         | 9      |  |  |  |
| Nomuka             | 80                          | 72    | -          | 4         | 4      |  |  |  |
| Mango              | 8                           | 7     | -          | 1         | -      |  |  |  |
| Fonoifua           | 20                          | 13    | -          | 2         | 5      |  |  |  |
| Nomukeiki          | _                           | -     | _          | -         | -      |  |  |  |

|                       | Land tenure (No.) - Parcels |       |            |           |        |  |
|-----------------------|-----------------------------|-------|------------|-----------|--------|--|
|                       | Total                       | Owned | Short-term | Long-term |        |  |
| Village               | 88                          | 69    | lease      | lease     | Others |  |
| Ha'ano District       | 17                          | 13    | 10         | 4         | 5      |  |
| Fakakai               |                             |       | 3          | -         | 1      |  |
| Pukotala              | 23                          | 18    | 3          | 1         | 1      |  |
| Ha'ano                | 21                          | 17    | 1          | 2         | 1      |  |
| Muitoa                | 8                           | 6     | 2          | -         | -      |  |
| Mo'unga'one           | 19                          | 15    | 1          | 1         | 2      |  |
| 'Uiha District        | 118                         | 105   | -          | 5         | 8      |  |
| 'Uiha                 | 62                          | 57    | -          | -         | 5      |  |
| Felemea               | 28                          | 25    | -          | 2         | 1      |  |
| Lofanga Island        | 28                          | 23    | -          | 3         | 2      |  |
| Tofua Island          | -                           | -     | -          | -         | -      |  |
| 'Eua                  | 832                         | 710   | 4          | 22        | 96     |  |
| 'Eua Motu'a District  | 463                         | 393   | 2          | 15        | 53     |  |
| 'Ohonua               | 247                         | 192   | 2          | 14        | 39     |  |
| Tufuvai               | 49                          | 46    | -          | 1         | 2      |  |
| Pangai                | 49                          | 47    | -          | -         | 2      |  |
| Houma                 | 46                          | 44    | -          | -         | 2      |  |
| Ha'atu'a              | 72                          | 64    | -          | -         | 8      |  |
| Ta'anga               | -                           | -     | -          | -         | -      |  |
| 'Eua Fo'ou District   | 369                         | 317   | 2          | 7         | 43     |  |
| Angaha                | 59                          | 57    | -          | -         | 2      |  |
| Futu                  | 44                          | 43    | -          | 1         | -      |  |
| 'Esia                 | 40                          | 35    | -          | 1         | 4      |  |
| Sapa'ata              | 31                          | 27    | -          | 2         | 2      |  |
| Fata'ulua             | 42                          | 41    | -          | _         | 1      |  |
| Mu'a                  | 33                          | 25    | 1          | _         | 7      |  |
| Tongamama'o           | 23                          | 23    | ·<br>-     | _         | -      |  |
| Petani                | 48                          | 23    | _          | 3         | 22     |  |
| Mata'aho              | 49                          | 43    | 1          | -         | 5      |  |
| Niuas                 | 324                         | 207   |            | _         | 117    |  |
| Niuatoputapu District | 200                         | 120   | _          | _         | 80     |  |
| Hihifo                | 85                          | 44    | _          | _         | 41     |  |
| Vaipoa                | 51                          | 28    | _          | _         | 23     |  |
| Falehau               | 55                          | 42    | _          | _         | 13     |  |
| Tafahi Island         | 9                           | 6     | -          | -         | 3      |  |
| Niuafo'ou District    | 124                         | 87    | -          | -         | 37     |  |
| 'Esia                 | 32                          | 27    | -          | -         |        |  |
|                       | 19                          | 12    | -          | -         | 5      |  |
| Kolofo'ou             | 24                          | 14    | -          | -         | 7      |  |
| Sapa'ata              | 14                          | 10    | -          | -         | 10     |  |
| Fata'ulua             | 14                          | 10    | -          | -         | 4      |  |

|             |       | Land tenure (No.) - Parcels |                     |                    |        |  |  |  |
|-------------|-------|-----------------------------|---------------------|--------------------|--------|--|--|--|
| Village     | Total | Owned                       | Short-term<br>lease | Long-term<br>lease | Others |  |  |  |
| Mata'aho    | 7     | 5                           | -                   | -                  | 2      |  |  |  |
| Mu'a        | 6     | 5                           | -                   | -                  | 1      |  |  |  |
| Tongamama'o | 8     | 3                           | -                   | -                  | 5      |  |  |  |
| Petani      | 14    | 11                          | -                   | -                  | 3      |  |  |  |

Table15: Total area of town allotment by land tenure by villages (square meters) - 2015

|                        | Land tenure (sq. meters) |            |                     |                    |           |  |  |
|------------------------|--------------------------|------------|---------------------|--------------------|-----------|--|--|
| Village                | Total                    | Owned      | Short-term<br>lease | Long-term<br>lease | Others    |  |  |
| TONGA                  | 17,408,362               | 12,164,093 | 365,524             | 554,337            | 4,324,408 |  |  |
| Tongatapu              | 12,292,316               | 8,194,402  | 217,478             | 331,888            | 3,548,548 |  |  |
| Kolofo'ou district     | 2,718,507                | 1,789,446  | 90,397              | 87,418             | 751,246   |  |  |
| Kolofo'ou              | 1,267,059                | 821,054    | 66,321              | 50,032             | 329,652   |  |  |
| Ma'ufanga              | 966,889                  | 697,075    | 15,665              | 18,456             | 235,693   |  |  |
| Nukunukumotu           | 7,090                    | 4,050      | -                   | -                  | 3,040     |  |  |
| 'Oneata                | -                        | -          | -                   | -                  | -         |  |  |
| Popua                  | 312,812                  | 218,639    | 8,411               | 10,904             | 74,858    |  |  |
| Tukutonga              | 59,553                   | 48,628     | -                   | 26                 | 10,899    |  |  |
| Pangaimotu             | 97,104                   | -          | -                   | -                  | 97,104    |  |  |
| Fafaa                  | 8,000                    | -          | -                   | 8,000              | -         |  |  |
| 'Onevai                | -                        | -          | -                   | -                  | -         |  |  |
| Ata                    | -                        | -          | -                   | -                  | -         |  |  |
| Velitoa Hahake         | -                        | -          | -                   | -                  | -         |  |  |
| Velitoa Hihifo         | -                        | -          | -                   | -                  | -         |  |  |
| Kolomotu'a district    | 2,208,634                | 1,570,348  | 78,530              | 65,636             | 494,120   |  |  |
| Kolomotu'a             | 1,105,357                | 785,669    | 47,911              | 35,415             | 236,362   |  |  |
| Haveluloto             | 349,434                  | 257,312    | 8,012               | 8,662              | 75,448    |  |  |
| Tofoa                  | 517,179                  | 333,534    | 13,488              | 19,279             | 150,878   |  |  |
| Hofoa                  | 99,951                   | 84,207     | 3,800               | -                  | 11,944    |  |  |
| Puke                   | 107,179                  | 90,724     | 2,280               | 1,520              | 12,655    |  |  |
| Sia'atoutai            | 29,534                   | 18,902     | 3,039               | 760                | 6,833     |  |  |
| Vaini district         | 2,580,134                | 1,528,004  | 18,436              | 106,836            | 926,858   |  |  |
| Vaini                  | 744,089                  | 369,677    | 4,552               | 82,066             | 287,794   |  |  |
| Malapo                 | 144,073                  | 56,879     | -                   | 2,783              | 84,411    |  |  |
| Longoteme              | 113,122                  | 42,810     | -                   | 861                | 69,451    |  |  |
| Folaha                 | 176,529                  | 79,810     | -                   | 1,772              | 94,947    |  |  |
| Nukuhetulu             | 61,785                   | 26,080     | -                   | -                  | 35,705    |  |  |
| Veitongo               | 231,075                  | 91,602     | 1,520               | 7,295              | 130,658   |  |  |
| Ha'ateiho              | 551,774                  | 419,222    | 3,074               | 7,354              | 122,124   |  |  |
| Pea                    | 338,665                  | 248,735    | 9,290               | 3,945              | 76,695    |  |  |
| Tokomololo             | 219,022                  | 193,189    | -                   | 760                | 25,073    |  |  |
| Tatakamotonga district | 1,355,158                | 1,027,970  | 2,392               | 3,956              | 320,840   |  |  |
| Tatakamotonga          | 356,678                  | 253,860    | -                   | 36                 | 102,782   |  |  |
| Holonga                | 120,278                  | 85,052     | -                   | -                  | 35,226    |  |  |
| Pelehake               | 142,796                  | 116,331    | -                   | -                  | 26,465    |  |  |
| Fua'amotu              | 305,985                  | 220,031    | 112                 | -                  | 85,842    |  |  |
| Nakolo                 | 85,956                   | 76,696     | -                   | -                  | 9,260     |  |  |
| Ha'asini/Hamula        | 150,833                  | 124,777    | -                   | 60                 | 25,996    |  |  |

|                   |           | Land t  | enure (sq. meters)  |                    |         |
|-------------------|-----------|---------|---------------------|--------------------|---------|
| Village           | Total     | Owned   | Short-term<br>lease | Long-term<br>lease | Others  |
| Lavengatonga      | 73,991    | 57,470  | 1,520               | 1,520              | 13,481  |
| Haveluliku        | 34,775    | 26,841  | 760                 | 760                | 6,414   |
| Fatumu            | 83,866    | 66,912  | -                   | 1,580              | 15,374  |
| Lapaha District   | 1,446,352 | 779,619 | 9,282               | 5,541              | 651,910 |
| Lapaha            | 435,404   | 239,779 | 3,004               | 1,520              | 191,101 |
| Talasiu           | 57,370    | 40,002  | 2,379               | -                  | 14,989  |
| Hoi               | 89,824    | 60,604  | 760                 | 506                | 27,954  |
| Nukuleka          | 54,343    | 24,716  | -                   | -                  | 29,627  |
| Makaunga          | 68,940    | 33,238  | 2,379               | -                  | 33,323  |
| Talafo'ou         | 80,820    | 64,269  | -                   | -                  | 16,551  |
| Manuka            | 46,698    | 21,631  | -                   | 1,619              | 23,448  |
| Navutoka          | 122,171   | 65,983  | -                   | 60                 | 56,128  |
| Kolonga           | 259,153   | 120,726 | -                   | -                  | 138,427 |
| Afa               | 78,084    | 33,503  | -                   | 1,836              | 42,745  |
| Niutoua           | 140,625   | 69,848  | -                   | · -                | 70,777  |
| 'Eueiki           | 12,920    | 5,320   | 760                 | -                  | 6,840   |
| Fukave            | -         | ,<br>-  | -                   | -                  | -       |
| Nukunuku District | 1,233,572 | 913,324 | 11,601              | 53,421             | 255,226 |
| Nukunuku          | 333,226   | 230,903 | 5,674               | 38,700             | 57,949  |
| Matahau           | 83,177    | 64,598  | -                   | 4,304              | 14,275  |
| Matafonua         | 50,150    | 32,702  | -                   | 2,404              | 15,044  |
| Fatai             | 55,423    | 35,608  | 3,546               | 1,520              | 14,749  |
| Lakepa            | 57,584    | 47,583  | 1,621               | -                  | 8,380   |
| Vaotu'u           | 71,791    | 52,290  | -                   | 3,800              | 15,701  |
| 'Utulau           | 114,035   | 73,536  | -                   | · -                | 40,499  |
| Ha'alalo          | 73,934    | 50,460  | -                   | 1,520              | 21,954  |
| Ha'akame          | 88,538    | 67,166  | 760                 | 393                | 20,219  |
| Houma             | 305,714   | 258,478 | -                   | 780                | 46,456  |
| Kolovai District  | 749,959   | 585,691 | 6,840               | 9,080              | 148,348 |
| Kolovai           | 163,825   | 118,170 | 3,800               | 6,193              | 35,662  |
| Te'ekiu           | 99,275    | 79,783  | -                   | 758                | 18,734  |
| Masilamea         | 32,746    | 25,569  | -                   | -                  | 7,177   |
| Fahefa            | 83,654    | 57,168  | 2,280               | 760                | 23,446  |
| Ha'utu            | 39,820    | 31,061  | 760                 | 505                | 7,494   |
| Kala'au           | 28,247    | 21,233  | -                   | -                  | 7,014   |
| Fo'ui             | 81,851    | 70,031  | -                   | 70                 | 11,750  |
| Ha'avakatolo      | 55,995    | 45,919  | -                   | -                  | 10,076  |
| 'Ahau             | 51,913    | 43,912  | -                   | -                  | 8,001   |
| Kanokupolu        | 50,837    | 43,969  | -                   | 34                 | 6,834   |
| Ha'atafu          | 35,406    | 28,566  | -                   | 760                | 6,080   |

|                     |           |           | Short-term | Long-term |         |
|---------------------|-----------|-----------|------------|-----------|---------|
| Village             | Total     | Owned     | lease      | lease     | Others  |
| 'Atataa             | 26,390    | 20,310    | -          | -         | 6,080   |
| Vava'u              | 2,802,058 | 2,135,082 | 109,981    | 168,874   | 388,121 |
| Neiafu District     | 1,175,852 | 836,900   | 54,660     | 107,934   | 176,358 |
| Neiafu              | 848,852   | 582,581   | 43,528     | 88,196    | 134,547 |
| Fungamisi           | 128,289   | 111,077   | -          | 6,326     | 10,886  |
| Falaleu             | 80,505    | 58,733    | 2,280      | 12,652    | 6,840   |
| Makave              | 52,689    | 34,217    | 8,092      | -         | 10,380  |
| Toula               | 18,372    | 12,292    | -          | -         | 6,080   |
| 'Utui               | 35,745    | 28,880    | 760        | 760       | 5,345   |
| Ofu                 | 10,640    | 8,360     | -          | -         | 2,280   |
| Okoa                | -         | -         | -          | -         | -       |
| Olo'ua              | 760       | 760       | -          | -         | -       |
| Kenutu              | -         | -         | -          | -         | -       |
| Pangaimotu Distirct | 192,890   | 143,254   | 13,680     | 11,892    | 24,064  |
| Pangaimotu          | 92,201    | 70,669    | 10,640     | 1,520     | 9,372   |
| 'Utulei             | 30,231    | 19,859    | 1,520      | 8,852     | -       |
| Nga'unoho           | 23,047    | 15,195    | 760        | -         | 7,092   |
| 'Utungake           | 47,411    | 37,531    | 760        | 1,520     | 7,600   |
| Tapana              | -         | -         | -          | -         |         |
| Hahake Distict      | 356,637   | 292,130   | 7,848      | 17,770    | 38,889  |
| Ha'alaufuli         | 71,720    | 59,820    | 1,520      | -         | 10,380  |
| Ha'akio             | 27,185    | 20,097    | 760        | 2,280     | 4,048   |
| Houma               | 26,075    | 17,469    | 1,266      | 1,772     | 5,568   |
| Mangia              | 20,730    | 11,139    | -          | 8,831     | 760     |
| Ta'anea             | 92,956    | 87,297    | 760        | 279       | 4,620   |
| Tu'anekivale        | 69,075    | 53,743    | 2,531      | 2,328     | 10,473  |
| Koloa               | 29,879    | 24,308    | 1,011      | 2,280     | 2,280   |
| Holeva              | 19,017    | 18,257    | -          | -         | 760     |
| Leimatu'a Distict   | 416,066   | 330,085   | 14,541     | 8,612     | 62,828  |
| Leimatu'a           | 171,469   | 134,994   | 8,360      | 3,292     | 24,823  |
| Holonga             | 61,818    | 43,836    | 2,280      | 760       | 14,942  |
| Feletoa             | 55,679    | 39,976    | 1,520      | 2,280     | 11,903  |
| Mataika             | 127,100   | 111,279   | 2,381      | 2,280     | 11,160  |
| Hihifo              | 476,876   | 401,514   | 9,372      | 11,266    | 54,724  |
| Longomapu           | 108,323   | 82,232    | 2,280      | 3,040     | 20,771  |
| Таоа                | 147,745   | 133,321   | 2,532      | 4,046     | 7,846   |
| Tefisi              | 148,066   | 131,228   | 760        | 4,180     | 11,898  |
| Vaimalo             | 14,994    | 11,954    | 1,520      | -,-55     | 1,520   |
| Tu'anuku            | 57,748    | 42,779    | 2,280      | -         | 12,689  |
| Motu Distict        | 183,737   | 131,199   | 9,880      | 11,400    | 31,258  |

|                    |           | Land t  | enure (sq. meters) |           |         |
|--------------------|-----------|---------|--------------------|-----------|---------|
|                    |           |         | Short-term         | Long-term |         |
| Village            | Total     | Owned   | lease              | lease     | Others  |
| Кара               | 7,600     | 5,320   | 760                | 1,520     | -       |
| Falevai            | 24,566    | 20,766  | -                  | 3,040     | 760     |
| 'Otea              | 18,486    | 15,446  | 760                | 760       | 1,520   |
| Lape               | 7,600     | 3,800   | 760                | 760       | 2,280   |
| Matamaka           | 15,960    | 11,400  | 1,520              | -         | 3,040   |
| Nuapapu            | 27,360    | 24,320  | -                  | 1,520     | 1,520   |
| Ovaka              | 17,890    | 8,770   | 760                | 1,520     | 6,840   |
| Taunga             | 15,200    | 6,840   | -                  | 760       | 7,600   |
| Hunga              | 49,075    | 34,537  | 5,320              | 1,520     | 7,698   |
| Foeata             | -         | -       | -                  | -         | -       |
| Vaka'eitu          | -         | -       | -                  | -         | -       |
| Mounu              | -         | -       | -                  | -         | -       |
| 'Eu'eiki           | -         | -       | -                  | -         | -       |
| Mala               | -         | -       | -                  | -         | -       |
| Fofoa              | -         | -       | -                  | -         | -       |
| Ha'apai            | 1,121,018 | 922,646 | 34,523             | 34,997    | 128,852 |
| Pangai Hp District | 442,611   | 358,175 | -                  | 10,047    | 74,389  |
| Pangai             | 240,989   | 184,578 | -                  | 7,767     | 48,644  |
| Hihifo             | 140,813   | 124,222 | -                  | 2,280     | 14,311  |
| Holopeka           | 20,011    | 16,099  | -                  | -         | 3,912   |
| Koulo              | 40,798    | 33,276  | -                  | -         | 7,522   |
| Foa District       | 234,427   | 194,311 | 20,855             | 5,957     | 13,304  |
| Fangale'ounga      | 21,271    | 17,979  | 2,532              | -         | 760     |
| Fotua              | 68,817    | 58,693  | 2,531              | 1,011     | 6,582   |
| Lotofoa            | 61,860    | 47,917  | 9,361              | 900       | 3,682   |
| Faleloa            | 63,483    | 51,486  | 6,431              | 4,046     | 1,520   |
| Ha'afakahenga      | 10,384    | 10,384  | -                  | -         | -       |
| Ha'ateiho Si'i     | 8,612     | 7,852   | -                  | -         | 760     |
| Lulunga District   | 123,149   | 92,640  | 2,782              | 6,073     | 21,654  |
| Ha'afeva           | 29,347    | 21,373  | 760                | 2,022     | 5,192   |
| Tungua             | 27,862    | 15,960  | 1,011              | 1,011     | 9,880   |
| Fotuha'a           | 13,680    | 11,400  | -                  | 1,520     | 760     |
| 'O'ua              | 18,827    | 17,307  | -                  | 760       | 760     |
| Matuku             | 10,891    | 8,360   | 1,011              | 760       | 760     |
| Kotu               | 22,542    | 18,240  | -                  | -         | 4,302   |
| Mu'omu'a District  | 99,188    | 86,015  | -                  | 6,080     | 7,093   |
| Nomuka             | 77,097    | 70,004  | -                  | 3,800     | 3,293   |
| Mango              | 6,840     | 6,080   | -                  | 760       | -       |
| Fonoifua           | 15,251    | 9,931   | -                  | 1,520     | 3,800   |
| Nomukeiki          | _         | -       | -                  | -         | · -     |

|                       |         | Land    | tenure (sq. meters) | 1         |         |
|-----------------------|---------|---------|---------------------|-----------|---------|
|                       |         |         | Short-term          | Long-term |         |
| Village               | Total   | Owned   | lease               | lease     | Others  |
| Ha'ano District       | 70,166  | 52,440  | 10,886              | 3,040     | 3,800   |
| Fakakai               | 12,920  | 9,880   | 2,280               | -         | 760     |
| Pukotala              | 17,480  | 13,680  | 2,280               | 760       | 760     |
| Ha'ano                | 19,246  | 12,920  | 4,046               | 1,520     | 760     |
| Muitoa                | 6,080   | 4,560   | 1,520               | -         | -       |
| Mo'unga'one           | 14,440  | 11,400  | 760                 | 760       | 1,520   |
| 'Uiha District        | 151,477 | 139,065 | -                   | 3,800     | 8,612   |
| 'Uiha                 | 72,281  | 65,949  | -                   | -         | 6,332   |
| Felemea               | 24,035  | 21,755  | -                   | 1,520     | 760     |
| Lofanga Island        | 55,161  | 51,361  | -                   | 2,280     | 1,520   |
| Tofua Island          | -       | -       | -                   | -         | -       |
| 'Eua                  | 730,624 | 624,449 | 3,542               | 18,578    | 84,055  |
| 'Eua Motu'a District  | 377,506 | 320,916 | 1,520               | 11,498    | 43,572  |
| 'Ohonua               | 194,130 | 150,510 | 1,520               | 10,688    | 31,412  |
| Tufuvai               | 53,375  | 49,525  | -                   | 810       | 3,040   |
| Pangai                | 38,760  | 37,240  | -                   | -         | 1,520   |
| Houma                 | 35,310  | 33,790  | -                   | -         | 1,520   |
| Ha'atu'a              | 55,931  | 49,851  | -                   | -         | 6,080   |
| Ta'anga               | -       | -       | -                   | -         | -       |
| 'Eua Fo'ou District   | 353,118 | 303,533 | 2,022               | 7,080     | 40,483  |
| Angaha                | 52,880  | 50,858  | -                   | -         | 2,022   |
| Futu                  | 38,058  | 37,047  | -                   | 1,011     | -       |
| 'Esia                 | 35,811  | 31,508  | -                   | 1,011     | 3,292   |
| Sapa'ata              | 52,670  | 49,128  | -                   | 2,022     | 1,520   |
| Fata'ulua             | 32,923  | 32,163  | -                   | -         | 760     |
| Mu'a                  | 32,610  | 24,773  | 1,011               | -         | 6,826   |
| Tongamama'o           | 17,530  | 17,530  | -                   | -         | -       |
| Petani                | 48,324  | 23,276  | -                   | 3,036     | 22,012  |
| Mata'aho              | 42,312  | 37,250  | 1,011               | -         | 4,051   |
| Niuas                 | 462,346 | 287,514 | -                   | -         | 174,832 |
| Niuatoputapu District | 262,741 | 142,399 | -                   | -         | 120,342 |
| Hihifo                | 118,027 | 50,450  | -                   | -         | 67,577  |
| Vaipoa                | 69,885  | 36,608  | -                   | -         | 33,277  |
| Falehau               | 66,726  | 50,781  | -                   | -         | 15,945  |
| Tafahi Island         | 8,103   | 4,560   | -                   | -         | 3,543   |
| Niuafo'ou District    | 199,605 | 145,115 | -                   | -         | 54,490  |
| 'Esia                 | 50,246  | 48,556  | -                   | -         | 1,690   |
| Kolofo'ou             | 43,680  | 18,789  | -                   | -         | 24,891  |
| Sapa'ata              | 34,216  | 24,995  | -                   | -         | 9,221   |
| Fata'ulua             | 24,456  | 19,795  | -                   | -         | 4,661   |

|             |        | Land tenure (sq. meters) |                     |                    |        |  |  |  |
|-------------|--------|--------------------------|---------------------|--------------------|--------|--|--|--|
| Village     | Total  | Owned                    | Short-term<br>lease | Long-term<br>lease | Others |  |  |  |
| Mata'aho    | 9,423  | 7,042                    | -                   | -                  | 2,381  |  |  |  |
| Mu'a        | 8,663  | 7,903                    | -                   | -                  | 760    |  |  |  |
| Tongamama'o | 13,368 | 4,762                    | -                   | -                  | 8,606  |  |  |  |
| Petani      | 15,553 | 13,273                   | -                   | -                  | 2,280  |  |  |  |

Table16: Number of town allotment parcels by land use and by village - 2015

|                        | No Parcels |                            |                         |             |        |  |  |
|------------------------|------------|----------------------------|-------------------------|-------------|--------|--|--|
| Village                | Total      | Total residential building | Total kitchen<br>garden | Animal yard | Other  |  |  |
| TONGA                  | 17,307     | 17,295                     | 2,888                   | 8,088       | 16,673 |  |  |
| Tongatapu              | 12,497     | 12,487                     | 1,429                   | 5,629       | 11,905 |  |  |
| Kolofo'ou District     | 2,940      | 2,934                      | 309                     | 1,026       | 2,72   |  |  |
| Kolofo'ou              | 1,340      | 1,337                      | 66                      | 295         | 1,177  |  |  |
| Ma'ufanga              | 1,143      | 1,140                      | 154                     | 480         | 1,094  |  |  |
| Nukunukumotu           | 10         | 10                         | -                       | 2           | 1      |  |  |
| 'Oneata                | -          | -                          | -                       | -           |        |  |  |
| Popua                  | 338        | 338                        | 79                      | 192         | 33     |  |  |
| Tukutonga              | 107        | 107                        | 10                      | 57          | 10     |  |  |
| Pangaimotu             | 1          | 1                          | -                       | -           |        |  |  |
| Fafaa                  | 1          | 1                          | -                       | -           |        |  |  |
| 'Onevai                | -          | -                          | -                       | -           |        |  |  |
| Ata                    | -          | -                          | -                       | -           |        |  |  |
| Velitoa Hahake         | -          | -                          | -                       | -           |        |  |  |
| Velitoa Hihifo         | -          | -                          | -                       | -           |        |  |  |
| Kolomotu'a District    | 2,556      | 2,553                      | 391                     | 801         | 2,41   |  |  |
| Kolomotu'a             | 1,299      | 1,296                      | 324                     | 415         | 1,21   |  |  |
| Haveluloto             | 461        | 461                        | 12                      | 85          | 43     |  |  |
| Tofoa                  | 520        | 520                        | 38                      | 159         | 49     |  |  |
| Hofoa                  | 124        | 124                        | 6                       | 51          | 12     |  |  |
| Puke                   | 118        | 118                        | 9                       | 75          | 11     |  |  |
| Sia'atoutai            | 34         | 34                         | 2                       | 16          | 3      |  |  |
| Vaini District         | 2,308      | 2,308                      | 241                     | 1,001       | 2,23   |  |  |
| Vaini                  | 631        | 631                        | 29                      | 225         | 60     |  |  |
| Malapo                 | 122        | 122                        | 17                      | 74          | 11     |  |  |
| Longoteme              | 113        | 113                        | 9                       | 64          | 11     |  |  |
| Folaha                 | 168        | 168                        | 6                       | 86          | 16     |  |  |
| Nukuhetulu             | 66         | 66                         | 1                       | 40          | 6      |  |  |
| Veitongo               | 211        | 211                        | 6                       | 96          | 20     |  |  |
| Ha'ateiho              | 466        | 466                        | 76                      | 200         | 45     |  |  |
| Pea                    | 343        | 343                        | 92                      | 141         | 33     |  |  |
| Tokomololo             | 188        | 188                        | 5                       | 75          | 18     |  |  |
| Tatakamotonga District | 1,334      | 1,333                      | 107                     | 769         | 1,20   |  |  |
| Tatakamotonga          | 321        | 320                        | 17                      | 150         | 30     |  |  |
| Holonga                | 106        | 106                        | 21                      | 59          | 10     |  |  |
| Pelehake               | 141        | 141                        | 5                       | 82          | 12     |  |  |
| Fua'amotu              | 342        | 342                        | 30                      | 207         | 27     |  |  |
| Nakolo                 | 85         | 85                         | -                       | 48          | 7      |  |  |
| Ha'asini/Hamula        | 154        | 154                        | 10                      | 89          | 14     |  |  |

|                   | No Parcels |                   |               |             |       |  |
|-------------------|------------|-------------------|---------------|-------------|-------|--|
|                   |            | Total residential | Total kitchen |             |       |  |
| Village           | Total      | building          | garden        | Animal yard | Other |  |
| Lavengatonga      | 82         | 82                | 15            | 52          | 80    |  |
| Haveluliku        | 32         | 32                | 5             | 23          | 31    |  |
| Fatumu            | 71         | 71                | 4             | 59          | 65    |  |
| Lapaha District   | 1,320      | 1,320             | 81            | 839         | 1,307 |  |
| Lapaha            | 365        | 365               | 43            | 223         | 361   |  |
| Talasiu           | 53         | 53                | 8             | 24          | 53    |  |
| Hoi               | 79         | 79                | 3             | 49          | 79    |  |
| Nukuleka          | 56         | 56                | 3             | 40          | 56    |  |
| Makaunga          | 69         | 69                | -             | 49          | 67    |  |
| Talafo'ou         | 71         | 71                | 11            | 48          | 71    |  |
| Manuka            | 50         | 50                | 2             | 32          | 50    |  |
| Navutoka          | 125        | 125               | 2             | 79          | 124   |  |
| Kolonga           | 235        | 235               | 6             | 158         | 230   |  |
| Afa               | 74         | 74                | 1             | 40          | 73    |  |
| Niutoua           | 127        | 127               | 2             | 84          | 127   |  |
| 'Eueiki           | 16         | 16                | -             | 13          | 16    |  |
| Fukave            | -          | -                 | -             | -           | -     |  |
| Nukunuku District | 1,314      | 1,314             | 167           | 729         | 1,301 |  |
| Nukunuku          | 346        | 346               | 32            | 211         | 341   |  |
| Matahau           | 96         | 96                | 1             | 56          | 96    |  |
| Matafonua         | 38         | 38                | 4             | 28          | 38    |  |
| Fatai             | 54         | 54                | 2             | 29          | 54    |  |
| Lakepa            | 44         | 44                | 1             | 25          | 43    |  |
| Vaotu'u           | 82         | 82                | 1             | 52          | 82    |  |
| 'Utulau           | 122        | 122               | 2             | 68          | 121   |  |
| Ha'alalo          | 83         | 83                | 12            | 27          | 82    |  |
| Ha'akame          | 104        | 104               | 36            | 53          | 102   |  |
| Houma             | 345        | 345               | 76            | 180         | 342   |  |
| Kolovai District  | 725        | 725               | 133           | 464         | 716   |  |
| Kolovai           | 132        | 132               | 19            | 83          | 129   |  |
| Te'ekiu           | 104        | 104               | 25            | 72          | 103   |  |
| Masilamea         | 37         | 37                | 7             | 23          | 36    |  |
| Fahefa            | 88         | 88                | 22            | 54          | 88    |  |
| Ha'utu            | 39         | 39                | 5             | 16          | 39    |  |
| Kala'au           | 25         | 25                | 4             | 17          | 25    |  |
| Fo'ui             | 82         | 82                | 15            | 48          | 80    |  |
| Ha'avakatolo      | 43         | 43                | 11            | 36          | 43    |  |
| 'Ahau             | 55         | 55                | 7             | 36          | 55    |  |
| Kanokupolu        | 52         | 52                | 10            | 31          | 50    |  |
| Ha'atafu          | 43         | 43                | 4             | 27          | 43    |  |

|                     | No Parcels |                   |               |             |       |  |
|---------------------|------------|-------------------|---------------|-------------|-------|--|
|                     |            | Total residential | Total kitchen |             |       |  |
| Village             | Total      | building          | garden        | Animal yard | Other |  |
| 'Atataa             | 25         | 25                | 4             | 21          | 25    |  |
| Vava'u              | 2,600      | 2,600             | 847           | 1,056       | 2,580 |  |
| Neiafu District     | 1,001      | 1,001             | 470           | 346         | 984   |  |
| Neiafu              | 691        | 691               | 320           | 215         | 674   |  |
| Fungamisi           | 105        | 105               | 61            | 47          | 105   |  |
| Falaleu             | 74         | 74                | 43            | 29          | 74    |  |
| Makave              | 51         | 51                | 23            | 24          | 51    |  |
| Toula               | 19         | 19                | 3             | 5           | 19    |  |
| 'Utui               | 47         | 47                | 20            | 21          | 47    |  |
| Ofu                 | 13         | 13                | -             | 5           | 13    |  |
| Okoa                | -          | -                 | -             | -           | -     |  |
| Olo'ua              | 1          | 1                 | -             | -           | 1     |  |
| Kenutu              | -          | -                 | -             | -           | -     |  |
| Pangaimotu Distirct | 206        | 206               | 73            | 77          | 206   |  |
| Pangaimotu          | 103        | 103               | 34            | 57          | 103   |  |
| 'Utulei             | 26         | 26                | 10            | 6           | 26    |  |
| Nga'unoho           | 26         | 26                | 10            | 3           | 26    |  |
| 'Utungake           | 51         | 51                | 19            | 11          | 51    |  |
| Tapana              | -          | -                 | -             | -           | -     |  |
| Hahake Distict      | 372        | 372               | 129           | 223         | 371   |  |
| Ha'alaufuli         | 79         | 79                | 21            | 38          | 79    |  |
| Ha'akio             | 26         | 26                | 21            | 19          | 26    |  |
| Houma               | 29         | 29                | 20            | 25          | 29    |  |
| Mangia              | 16         | 16                | 8             | 10          | 16    |  |
| Ta'anea             | 97         | 97                | 19            | 63          | 96    |  |
| Tu'anekivale        | 76         | 76                | 20            | 46          | 76    |  |
| Koloa               | 30         | 30                | 16            | 15          | 30    |  |
| Holeva              | 19         | 19                | 4             | 7           | 19    |  |
| Leimatu'a Distict   | 447        | 447               | 105           | 209         | 445   |  |
| Leimatu'a           | 197        | 197               | 39            | 77          | 197   |  |
| Holonga             | 72         | 72                | 19            | 48          | 71    |  |
| Feletoa             | 60         | 60                | 24            | 28          | 60    |  |
| Mataika             | 118        | 118               | 23            | 56          | 117   |  |
| Hihifo              | 393        | 393               | 58            | 152         | 393   |  |
| Longomapu           | 112        | 112               | 18            | 32          | 112   |  |
| Таоа                | 95         | 95                | 12            | 37          | 95    |  |
| Tefisi              | 105        | 105               | 17            | 46          | 105   |  |
| Vaimalo             | 19         | 19                | 2             | 4           | 19    |  |
| Tu'anuku            | 62         | 62                | 9             | 33          | 62    |  |
| Motu Distict        | 181        | 181               | 12            | 49          | 181   |  |

|                    | No Parcels |                            |                         |             |       |  |
|--------------------|------------|----------------------------|-------------------------|-------------|-------|--|
| Village            | Total      | Total residential building | Total kitchen<br>garden | Animal yard | Other |  |
| Кара               | 9          | 9                          | 4                       | -           | 9     |  |
| Falevai            | 24         | 24                         | 1                       | 2           | 24    |  |
| 'Otea              | 18         | 18                         | -                       | 6           | 18    |  |
| Lape               | 8          | 8                          | -                       | 2           | 8     |  |
| Matamaka           | 17         | 17                         | -                       | 7           | 17    |  |
| Nuapapu            | 30         | 30                         | -                       | 9           | 30    |  |
| Ovaka              | 19         | 19                         | -                       | 6           | 19    |  |
| Taunga             | 16         | 16                         | 5                       | 2           | 16    |  |
| Hunga              | 40         | 40                         | 2                       | 15          | 40    |  |
| Foeata             | -          | -                          | -                       | -           | -     |  |
| Vaka'eitu          | -          | -                          | -                       | -           | -     |  |
| Mounu              | -          | -                          | -                       | -           | -     |  |
| 'Eu'eiki           | -          | -                          | -                       | -           | -     |  |
| Mala               | -          | -                          | -                       | -           | -     |  |
| Fofoa              | -          | -                          | -                       | -           | -     |  |
| Ha'apai            | 1,054      | 1,052                      | 148                     | 646         | 1,043 |  |
| Pangai Hp District | 388        | 387                        | 107                     | 243         | 381   |  |
| Pangai             | 187        | 187                        | 52                      | 119         | 182   |  |
| Hihifo             | 140        | 140                        | 46                      | 78          | 139   |  |
| Holopeka           | 23         | 22                         | 3                       | 15          | 22    |  |
| Koulo              | 38         | 38                         | 6                       | 31          | 38    |  |
| Foa District       | 211        | 210                        | 26                      | 120         | 207   |  |
| Fangale'ounga      | 24         | 23                         | 3                       | 13          | 24    |  |
| Fotua              | 38         | 38                         | 4                       | 23          | 38    |  |
| Lotofoa            | 67         | 67                         | 17                      | 43          | 63    |  |
| Faleloa            | 58         | 58                         | 1                       | 27          | 58    |  |
| Ha'afakahenga      | 13         | 13                         | 1                       | 8           | 13    |  |
| Ha'ateiho Si'i     | 11         | 11                         | -                       | 6           | 11    |  |
| Lulunga District   | 141        | 141                        | 2                       | 94          | 141   |  |
| Ha'afeva           | 35         | 35                         | 1                       | 25          | 35    |  |
| Tungua             | 28         | 28                         | -                       | 12          | 28    |  |
| Fotuha'a           | 18         | 18                         | -                       | 15          | 18    |  |
| 'O'ua              | 19         | 19                         | -                       | 11          | 19    |  |
| Matuku             | 14         | 14                         | -                       | 12          | 14    |  |
| Kotu               | 27         | 27                         | 1                       | 19          | 27    |  |
| Mu'omu'a District  | 108        | 108                        | 3                       | 54          | 108   |  |
| Nomuka             | 80         | 80                         | -                       | 45          | 80    |  |
| Mango              | 8          | 8                          | 1                       | 5           | 8     |  |
| Fonoifua           | 20         | 20                         | 2                       | 4           | 20    |  |
| Nomukeiki          | -          | -                          | -                       | -           | -     |  |

|                       | No Parcels |                   |               |             |       |  |
|-----------------------|------------|-------------------|---------------|-------------|-------|--|
|                       |            | Total residential | Total kitchen |             |       |  |
| Village               | Total      | building          | garden        | Animal yard | Other |  |
| Ha'ano District       | 88         | 88                | 3             | 52          | 88    |  |
| Fakakai               | 17         | 17                | -             | 10          | 17    |  |
| Pukotala              | 23         | 23                | -             | 14          | 23    |  |
| Ha'ano                | 21         | 21                | 1             | 13          | 21    |  |
| Muitoa                | 8          | 8                 | 2             | 6           | 8     |  |
| Mo'unga'one           | 19         | 19                | -             | 9           | 19    |  |
| 'Uiha District        | 118        | 118               | 7             | 83          | 118   |  |
| 'Uiha                 | 62         | 62                | 3             | 43          | 62    |  |
| Felemea               | 28         | 28                | 2             | 19          | 28    |  |
| Lofanga Island        | 28         | 28                | 2             | 21          | 28    |  |
| Tofua Island          | -          | -                 | -             | -           | -     |  |
| 'Eua                  | 832        | 832               | 290           | 620         | 829   |  |
| 'Eua Motu'a District  | 463        | 463               | 156           | 298         | 463   |  |
| 'Ohonua               | 247        | 247               | 59            | 161         | 247   |  |
| Tufuvai               | 49         | 49                | 18            | 19          | 49    |  |
| Pangai                | 49         | 49                | 11            | 39          | 49    |  |
| Houma                 | 46         | 46                | 42            | 44          | 46    |  |
| Ha'atu'a              | 72         | 72                | 26            | 35          | 72    |  |
| Ta'anga               | -          | -                 | -             | -           | -     |  |
| 'Eua Fo'ou District   | 369        | 369               | 134           | 322         | 366   |  |
| Angaha                | 59         | 59                | 9             | 49          | 57    |  |
| Futu                  | 44         | 44                | 21            | 40          | 43    |  |
| 'Esia                 | 40         | 40                | 11            | 27          | 40    |  |
| Sapa'ata              | 31         | 31                | 14            | 25          | 31    |  |
| Fata'ulua             | 42         | 42                | 32            | 39          | 42    |  |
| Mu'a                  | 33         | 33                | 11            | 33          | 33    |  |
| Tongamama'o           | 23         | 23                | 22            | 23          | 23    |  |
| Petani                | 48         | 48                | 7             | 40          | 48    |  |
| Mata'aho              | 49         | 49                | 7             | 46          | 49    |  |
| Niuas                 | 324        | 324               | 174           | 137         | 316   |  |
| Niuatoputapu District | 200        | 200               | 96            | 90          | 195   |  |
| Hihifo                | 85         | 85                | 24            | 25          | 81    |  |
| Vaipoa                | 51         | 51                | 26            | 27          | 50    |  |
| Falehau               | 55         | 55                | 44            | 36          | 55    |  |
| Tafahi Island         | 9          | 9                 | 2             | 2           | 9     |  |
| Niuafo'ou District    | 124        | 124               | -<br>78       | 47          | 121   |  |
| 'Esia                 | 32         | 32                | 20            | 6           | 29    |  |
| Kolofo'ou             | 19         | 19                | 12            | 4           | 19    |  |
| Sapa'ata              | 24         | 24                | 13            | 8           | 24    |  |
| Fata'ulua             | 14         | 14                | 13            | 11          | 14    |  |

|             |       | No Parcels                 |                         |             |       |  |  |  |
|-------------|-------|----------------------------|-------------------------|-------------|-------|--|--|--|
| Village     | Total | Total residential building | Total kitchen<br>garden | Animal yard | Other |  |  |  |
| Mata'aho    | 7     | 7                          | 5                       | 6           | 7     |  |  |  |
| Mu'a        | 6     | 6                          | 5                       | 3           | 6     |  |  |  |
| Tongamama'o | 8     | 8                          | 5                       | 3           | 8     |  |  |  |
| Petani      | 14    | 14                         | 5                       | 6           | 14    |  |  |  |

Table17: Area of town allotment by land use and by villages (sq.meters) - 2015

| Table17: Area of town | allotment by I | and use and b | y villages (sq.i | meters) - 2015 |            |
|-----------------------|----------------|---------------|------------------|----------------|------------|
|                       |                | Total         |                  |                |            |
|                       | Total Town     | residential   | Total town       | Total town     |            |
|                       | Allotment      | buildning     | home             | animal yard    | Total town |
| Village               | area (m²)      | (m²)          | garden (m²)      | (m²)           | other (m²) |
| TONGA                 | 17,408,362     | 2,115,424     | 409,698          | 414,990        | 14,468,250 |
| Tongatapu             | 12,298,297     | 1,385,890     | 204,523          | 274,152        | 10,433,732 |
| Kolofo'ou             | 1,274,224      | 180,704       | 9,638            | 7,749          | 1,076,133  |
| Ma'ufanga             | 972,827        | 131,403       | 37,353           | 13,226         | 790,845    |
| Nukunukumotu          | 7,090          | 685           | 0                | 50             | 6,355      |
| Oneata Island         | 0              | 0             | 0                | 0              | 0          |
| Popua                 | 323,490        | 38,024        | 21,487           | 5,616          | 258,363    |
| Tukutonga             | 64,164         | 6,110         | 416              | 1,092          | 56,546     |
| Pangaimotu            | 97,104         | 951           | 0                | 0              | 96,153     |
| Fafaa Island          | 8,000          | 448           | 0                | 0              | 7,552      |
| Onevai Island         | 0              | 0             | 0                | 0              | 0          |
| Ataa Island           | 0              | 0             | 0                | 0              | 0          |
| Velitoa Hahake        | 0              | 0             | 0                | 0              | 0          |
| Velitoa Hihifo        | 0              | 0             | 0                | 0              | 0          |
| Kolomotu'a            | 1,111,382      | 158,440       | 8,912            | 9,999          | 934,031    |
| Haveluloto            | 350,702        | 61,542        | 265              | 1,448          | 287,447    |
| Tofoa                 | 515,979        | 58,299        | 9,441            | 3,669          | 444,570    |
| Hofoa                 | 95,390         | 8,882         | 380              | 1,874          | 84,254     |
| Puke                  | 101,865        | 8,633         | 5,379            | 3,803          | 84,050     |
| Sia'atoutai           | 27,762         | 2,234         | 103              | 538            | 24,887     |
| Vaini                 | 751,188        | 68,674        | 8,724            | 7,709          | 666,081    |
| Malapo                | 155,851        | 17,878        | 5,761            | 5,157          | 127,055    |
| Longoteme             | 116,922        | 10,622        | 1,823            | 1,913          | 102,564    |
| Folaha                | 168,577        | 15,120        | 3,282            | 3,149          | 147,026    |
| Nukuhetulu            | 63,305         | 5,015         | 100              | 1,070          | 57,120     |
| Veitongo              | 231,210        | 20,582        | 721              | 3,355          | 206,552    |
| Ha'ateiho             | 551,323        | 51,036        | 6,300            | 23,646         | 470,341    |
| Pea                   | 352,152        | 35,078        | 5,591            | 4,360          | 307,123    |
| Tokomololo            | 198,032        | 17,531        | 3,056            | 3,125          | 174,320    |
| Tatakamotonga         | 352,723        | 38,164        | 7,182            | 8,330          | 299,047    |
| Holonga               | 107,237        | 11,033        | 7,048            | 2,701          | 86,455     |
| Pelehake              | 141,276        | 15,537        | 1,115            | 6,096          | 118,528    |
| Fua'amotu             | 301,933        | 42,494        | 4,343            | 19,248         | 235,848    |
| Nakolo                | 85,956         | 8,494         | 0                | 3,444          | 74,018     |
| Ha'asini/Hamula       | 148,453        | 20,665        | 2,264            | 6,071          | 119,453    |
| Lavengatonga          | 72,979         | 12,022        | 3,822            | 3,509          | 53,626     |
| Haveluliku            | 34,775         | ,<br>7,944    | 717              | 1,581          | 24,533     |
| Fatumu                | 82,248         | 14,135        | 3,100            | 5,357          | 59,656     |

|              |            | Total             |             |                   |            |
|--------------|------------|-------------------|-------------|-------------------|------------|
|              | Total Town | residential       | Total town  | Total town        |            |
|              | Allotment  | buildning         | home        | animal yard       | Total town |
| Village      | area (m²)  | (m <sup>2</sup> ) | garden (m²) | (m <sup>2</sup> ) | other (m²) |
| Lapaha       | 437,629    | 38,516            | 14,077      | 9,239             | 375,797    |
| Talasiu      | 56,610     | 3,600             | 1,952       | 1,162             | 49,896     |
| Hoi          | 89,824     | 6,023             | 85          | 1,318             | 82,398     |
| Nukuleka     | 54,343     | 4,343             | 760         | 3,386             | 45,854     |
| Makaunga     | 68,180     | 8,816             | 0           | 3,045             | 56,319     |
| Talafo'ou    | 80,060     | 4,639             | 1,668       | 3,276             | 70,477     |
| Manuka       | 48,218     | 4,116             | 111         | 1,214             | 42,777     |
| Navutoka     | 122,171    | 10,805            | 50          | 3,279             | 108,037    |
| Kolonga      | 254,494    | 17,706            | 763         | 13,998            | 222,027    |
| Afa          | 78,084     | 5,500             | 24          | 1,710             | 70,850     |
| Niutoa       | 139,865    | 10,656            | 513         | 3,635             | 125,061    |
| Eueiki       | 12,920     | 853               | 0           | 1,551             | 10,516     |
| Fukave       | 0          | 0                 | 0           | 0                 | 0          |
| Nukunuku     | 332,308    | 27,446            | 2,574       | 21,047            | 281,241    |
| Matahau      | 83,177     | 7,971             | 300         | 3,881             | 71,025     |
| Matafonua    | 50,150     | 3,849             | 1,106       | 3,617             | 41,578     |
| Fatai        | 54,663     | 6,789             | 56          | 3,488             | 44,330     |
| Lakepa       | 57,584     | 8,679             | 200         | 4,667             | 44,038     |
| Vaotu'u      | 71,791     | 7,472             | 21          | 3,339             | 60,959     |
| Utulau       | 114,486    | 8,694             | 59          | 1,518             | 104,215    |
| Ha'alalo     | 73,075     | 7,273             | 1,018       | 1,508             | 63,276     |
| Ha'akame     | 90,818     | 30,362            | 4,887       | 5,346             | 50,223     |
| Houma        | 312,653    | 32,046            | 3,158       | 3,791             | 273,658    |
| Kolovai      | 166,105    | 12,773            | 4,953       | 5,618             | 142,761    |
| Te'ekiu      | 97,755     | 8,102             | 1,825       | 2,170             | 85,658     |
| Masilamea    | 35,026     | 3,700             | 153         | 301               | 30,872     |
| Fahefa       | 81,374     | 6,134             | 2,049       | 1,569             | 71,622     |
| Ha'utu       | 41,216     | 2,319             | 674         | 1,079             | 37,144     |
| Kala'au      | 28,247     | 1,890             | 906         | 245               | 25,206     |
| Fo'ui        | 86,508     | 7,436             | 198         | 762               | 78,112     |
| Ha'avakatolo | 55,995     | 3,858             | 996         | 2,487             | 48,654     |
| Ahau         | 52,673     | 5,565             | 55          | 590               | 46,463     |
| Kanokupolu   | 44,759     | 3,808             | 199         | 462               | 40,290     |
| Ha'atafu     | 33,027     | 2,742             | 27          | 466               | 29,792     |
| Atataa       | 26,390     | 3,030             | 783         | 503               | 22,074     |
| VAVAU        | 2,802,304  | 490,061           | 58,781      | 53,217            | 2,200,245  |
| Neiafu       | 897,432    | 259,697           | 33,751      | 17,095            | 586,889    |
| Makave       | 89,064     | 26,628            | 4,297       | 1,953             | 56,186     |
| Toula        | 76,705     | 24,554            | 4,040       | 1,456             | 46,655     |

|                  |            | Total       |             |             |            |
|------------------|------------|-------------|-------------|-------------|------------|
|                  | Total Town | residential | Total town  | Total town  |            |
|                  | Allotment  | buildning   | home        | animal yard | Total town |
| Village          | area (m²)  | (m²)        | garden (m²) | (m²)        | other (m²) |
| Utui             | 52,180     | 10,906      | 1,859       | 1,519       | 37,896     |
| Ofu Island       | 17,612     | 4,612       | 29          | 492         | 12,479     |
| Okoa             | 35,745     | 13,583      | 1,408       | 1,253       | 19,501     |
| Ua Island        | 9,880      | 1,309       | 0           | 297         | 8,274      |
| Kenutu Island    | 0          | 0           | 0           | 0           | 0          |
| Pangaimotu       | 94,984     | 8,339       | 446         | 1,455       | 84,744     |
| Utulei           | 30,231     | 2,222       | 165         | 83          | 27,761     |
| Nga'unoho        | 23,047     | 2,272       | 180         | 68          | 20,527     |
| Utungake         | 48,171     | 4,361       | 341         | 145         | 43,324     |
| Tapa Island      | 0          | 0           | 0           | 0           | 0          |
| Ha'alaufuli      | 73,240     | 6,731       | 118         | 1,168       | 65,223     |
| Ha'akio          | 26,425     | 1,736       | 380         | 1,332       | 22,977     |
| Houma            | 25,315     | 2,387       | 196         | 478         | 22,254     |
| Mangia           | 20,730     | 1,200       | 135         | 211         | 19,184     |
| Ta'anea          | 90,425     | 10,877      | 303         | 3,073       | 76,172     |
| Tu'anekivale     | 70,595     | 5,655       | 103         | 1,573       | 63,264     |
| Koloa            | 29,119     | 2,404       | 257         | 308         | 26,150     |
| Holeva           | 19,017     | 1,581       | 63          | 267         | 17,106     |
| Leimatu'a        | 171,469    | 16,098      | 1,354       | 1,559       | 152,458    |
| Holonga          | 62,578     | 5,865       | 352         | 2,000       | 54,361     |
| Feletoa          | 57,450     | 4,866       | 806         | 1,205       | 50,573     |
| Mataika          | 126,340    | 7,406       | 1,381       | 2,074       | 115,479    |
| Longomapu        | 108,323    | 8,215       | 1,789       | 1,059       | 97,260     |
| Taoa             | 146,225    | 8,612       | 319         | 6,643       | 130,651    |
| Tefisi           | 148,826    | 6,857       | 2,833       | 1,653       | 137,483    |
| Vaimalo          | 14,994     | 1,052       | 20          | 70          | 13,852     |
| Tu'anuku         | 56,228     | 4,676       | 1,113       | 670         | 49,769     |
| Кара             | 11,400     | 3,004       | 702         | 54          | 7,640      |
| Falevai          | 19,760     | 8,664       | 0           | 11          | 11,085     |
| Otea             | 16,720     | 3,053       | 0           | 487         | 13,180     |
| Lape Island      | 6,080      | 1,448       | 0           | 11          | 4,621      |
| Matamaka         | 19,760     | 2,439       | 0           | 243         | 17,078     |
| Nuapapu          | 25,080     | 4,570       | 0           | 222         | 20,288     |
| Ovaka Island     | 18,650     | 3,237       | 0           | 244         | 15,169     |
| Taunga Island    | 15,200     | 1,668       | 40          | 282         | 13,210     |
| Hunga            | 47,304     | 7,277       | 1           | 504         | 39,522     |
| Foeata Island    | 0          | 0           | 0           | 0           | 0          |
| Vaka'eitu Island | 0          | 0           | 0           | 0           | 0          |
| Mounu Island     | 0          | 0           | 0           | 0           | 0          |

|                  |            | Total       |             |             |            |
|------------------|------------|-------------|-------------|-------------|------------|
|                  | Total Town | residential | Total town  | Total town  |            |
|                  | Allotment  | buildning   | home        | animal yard | Total town |
| Village          | area (m²)  | (m²)        | garden (m²) | (m²)        | other (m²) |
| 'Eiki Island     | 0          | 0           | 0           | 0           | 0          |
| Mala Island      | 0          | 0           | 0           | 0           | 0          |
| Fofoa Island     | 0          | 0           | 0           | 0           | 0          |
| HA'APAI          | 1,119,351  | 69,214      | 31,046      | 26,566      | 992,525    |
| Pangai           | 283,025    | 13,382      | 16,733      | 3,140       | 249,770    |
| Hihifo           | 143,382    | 8,601       | 2,059       | 3,461       | 129,261    |
| Holopeka         | 20,771     | 970         | 52          | 422         | 19,327     |
| Koulo            | 41,558     | 1,956       | 1,041       | 1,581       | 36,980     |
| Fangale'ounga    | 22,031     | 1,942       | 828         | 668         | 18,593     |
| Fotua            | 36,449     | 1,855       | 4,590       | 1,015       | 28,989     |
| Lotofoa          | 61,860     | 5,364       | 2,607       | 2,549       | 51,340     |
| Faleloa          | 62,723     | 4,033       | 48          | 1,407       | 57,235     |
| Ha'afakahenga    | 10,384     | 837         | 332         | 465         | 8,750      |
| Ha'ateiho Si'i   | 10,132     | 829         | 0           | 262         | 9,041      |
| Ha'afeva Island  | 29,347     | 1,969       | 50          | 1,229       | 26,099     |
| Tungua Island    | 27,862     | 1,516       | 0           | 526         | 25,820     |
| Fotuha'a Island  | 13,680     | 948         | 0           | 622         | 12,110     |
| O'ua Island      | 14,781     | 1,158       | 0           | 588         | 13,035     |
| Matuku Island    | 9,371      | 701         | 0           | 537         | 8,133      |
| Kotu Island      | 23,302     | 1,587       | 0           | 763         | 20,952     |
| Nomuka Island    | 77,097     | 6,439       | 0           | 1,127       | 69,531     |
| Mango Island     | 6,840      | 409         | 7           | 106         | 6,318      |
| Fonoifua Island  | 15,251     | 657         | 760         | 114         | 13,720     |
| Nomukeiki Island | 0          | 0           | 0           | 0           | 0          |
| Fakakai          | 12,920     | 726         | 0           | 391         | 11,803     |
| Pukotala         | 17,480     | 1,012       | 0           | 699         | 15,769     |
| Ha'ano           | 19,246     | 1,082       | 280         | 994         | 16,890     |
| Muitoa           | 6,080      | 273         | 320         | 277         | 5,210      |
| Mo'unga'one Isla | 14,440     | 940         | 0           | 765         | 12,735     |
| Uiha             | 60,143     | 6,361       | 1,271       | 1,543       | 50,968     |
| Felemea          | 24,035     | 1,921       | 34          | 658         | 21,422     |
| Lofanga Island   | 55,161     | 1,746       | 34          | 657         | 52,724     |
| Tofua Island     | 0          | 0           | 0           | 0           | 0          |
| EUA              | 724,544    | 126,830     | 62,896      | 55,540      | 479,278    |
| Ohonua           | 195,700    | 21,393      | 5,715       | 8,310       | 160,282    |
| Tufuvai          | 51,805     | 3,549       | 4,923       | 814         | 42,519     |
| Pangai           | 37,240     | 2,306       | 3,800       | 1,863       | 29,271     |
| Houma            | 33,790     | 2,774       | 6,142       | 1,466       | 23,408     |
| Ha' atu'a        | 53,400     | 4,398       | 3,361       | 974         | 44,667     |

|               |            | Total       |             |             |            |
|---------------|------------|-------------|-------------|-------------|------------|
|               | Total Town | residential | Total town  | Total town  |            |
|               | Allotment  | buildning   | home        | animal yard | Total town |
| Village       | area (m²)  | (m²)        | garden (m²) | (m²)        | other (m²) |
| Ta'anga       | 0          | 0           | 0           | 0           | 0          |
| Angaha        | 51,360     | 18,526      | 1,324       | 6,670       | 24,840     |
| Futu          | 39,069     | 10,509      | 7,570       | 5,182       | 15,808     |
| Esia          | 38,643     | 7,281       | 7,041       | 2,967       | 21,354     |
| Sapa'ata      | 51,659     | 6,717       | 5,564       | 2,685       | 36,693     |
| Fata'ulua     | 31,102     | 7,100       | 6,148       | 4,106       | 13,748     |
| Mu'a          | 31,090     | 10,180      | 4,040       | 5,209       | 11,661     |
| Tongamama'o   | 18,340     | 3,555       | 2,902       | 1,870       | 10,013     |
| Petani        | 48,324     | 12,613      | 2,682       | 5,865       | 27,164     |
| Mata'aho      | 43,022     | 15,929      | 1,684       | 7,559       | 17,850     |
| NIUAS         | 463,866    | 43,429      | 52,452      | 5,515       | 362,470    |
| Hihfo         | 117,519    | 8,440       | 4,090       | 938         | 104,051    |
| Vaipoa        | 69,534     | 9,441       | 1,659       | 743         | 57,691     |
| Falehau       | 69,865     | 13,233      | 1,527       | 728         | 54,377     |
| Tafahi Island | 7,343      | 861         | 40          | 50          | 6,392      |
| Esia          | 50,246     | 3,128       | 13,839      | 340         | 32,939     |
| Kolofo'ou     | 43,680     | 2,312       | 10,279      | 200         | 30,889     |
| Sapa'ata      | 34,216     | 2,481       | 6,946       | 660         | 24,129     |
| Fata'ulua     | 24,456     | 1,128       | 5,271       | 830         | 17,227     |
| Mata'aho      | 9,423      | 402         | 3,136       | 306         | 5,579      |
| Mu'a          | 8,663      | 579         | 818         | 200         | 7,066      |
| Tongamama'o   | 13,368     | 566         | 2,433       | 190         | 10,179     |
| Petani        | 15,553     | 858         | 2,414       | 330         | 11,951     |

Table 18. Total number of households with bush allotment and number of parcels by location of households - 2015

| 2015          |            |  |       |                               |           |        |  |  |  |  |
|---------------|------------|--|-------|-------------------------------|-----------|--------|--|--|--|--|
|               | Total      | Owned bush<br>allotment (Number<br>of parcels) | Witho | Without owned allotment (No.) |           |        |  |  |  |  |
|               | households |  |       | Short-                        |           |        |  |  |  |  |
|               | with bush  |  |       | term                          | Long-term |        |  |  |  |  |
| District      | allotment  | Owned  | Total | lease                         | lease     | Others |  |  |  |  |
| TONGA         | 8,708      | 5,454  | 6,741 | 676                           | 537       | 5,528  |  |  |  |  |
| Tongatapu     | 5,538      | 2,820  | 4,743 | 293                           | 277       | 4,173  |  |  |  |  |
| Kolofo'ou     | 629        | 270  | 488   | 21                            | 32        | 435    |  |  |  |  |
| Kolomotu'a    | 804        | 371  | 659   | 64                            | 29        | 566    |  |  |  |  |
| Vaini         | 1,191      | 444  | 1,395 | 60                            | 95        | 1,240  |  |  |  |  |
| Tatakamotonga | 829        | 493  | 648   | 7                             | 6         | 635    |  |  |  |  |
| Lapaha        | 821        | 415  | 641   | 3                             | 28        | 610    |  |  |  |  |
| Nukunuku      | 820        | 482  | 651   | 99                            | 56        | 496    |  |  |  |  |
| Kolovai       | 444        | 345  | 261   | 39                            | 31        | 191    |  |  |  |  |
| Vava'u        | 1,624      | 1,148  | 1,314 | 327                           | 145       | 842    |  |  |  |  |
| Neiafu        | 348        | 197  | 199   | 21                            | 49        | 129    |  |  |  |  |
| Pangaimotu    | 152        | 116  | 94    | 19                            | 9         | 66     |  |  |  |  |
| Hahake        | 300        | 230  | 255   | 116                           | 28        | 111    |  |  |  |  |
| Leimatu'a     | 361        | 265  | 356   | 52                            | 20        | 284    |  |  |  |  |
| Hihifo        | 319        | 247  | 312   | 83                            | 16        | 213    |  |  |  |  |
| Motu          | 144        | 93   | 98    | 36                            | 23        | 39     |  |  |  |  |
| Ha'apai       | 789        | 703  | 326   | 45                            | 53        | 228    |  |  |  |  |
| Pangai Hp     | 265        | 223  | 114   | 1                             | 12        | 101    |  |  |  |  |
| Foa           | 164        | 133  | 86    | 27                            | 1         | 58     |  |  |  |  |
| Lulunga       | 114        | 103  | 41    | 4                             | 8         | 29     |  |  |  |  |
| Mu'omu'a      | 85         | 87   | 22    | 0                             | 7         | 15     |  |  |  |  |
| Ha'ano        | 71         | 55   | 22    | 13                            | 4         | 5      |  |  |  |  |
| Uiha          | 90         | 102  | 41    | 0                             | 21        | 20     |  |  |  |  |
| 'Eua          | 533        | 629  | 165   | 10                            | 62        | 93     |  |  |  |  |
| 'Eua Motu'a   | 300        | 363  | 107   | 3                             | 57        | 47     |  |  |  |  |
| 'Eua Fo'ou    | 233        | 266  | 58    | 7                             | 5         | 46     |  |  |  |  |
| Niuas         | 224        | 154  | 193   | 1                             | 0         | 192    |  |  |  |  |
| Niuatoputapu  | 134        | 86   | 120   | 1                             | 0         | 119    |  |  |  |  |
| Niuafo'ou     | 90         | 68   | 73    | 0                             | 0         | 73     |  |  |  |  |

Table 19: Total number of households with bush allotment and area in acres by location of households - 2015

|               |                  | Owned bush |        |               |               |        |
|---------------|------------------|------------|--------|---------------|---------------|--------|
|               |                  | allotment  |        |               |               |        |
|               |                  | (Acres)    | Withou | ut owned allo | tment (Acres) |        |
|               | Total households |            |        | Short-        |               |        |
|               | with bush        |            |        | term          | Long-term     |        |
| District      | allotment        | Owned      | Total  | lease         | lease         | Others |
| TONGA         | 8,708            | 37,178     | 32,872 | 2,356         | 3,983         | 26,533 |
| Tongatapu     | 5,538            | 19,968     | 23,985 | 1,319         | 2,432         | 20,233 |
| Kolofo'ou     | 629              | 1,739      | 2,571  | 102           | 363           | 2,107  |
| Kolomotu'a    | 804              | 2,082      | 2,345  | 116           | 253           | 1,976  |
| Vaini         | 1,191            | 3,141      | 6,657  | 308           | 847           | 5,502  |
| Tatakamotonga | 829              | 4 120      | 2 926  | 47            | 72            | 2 707  |
| Tatakamotonga | 821              | 4,120      | 3,826  | 20            | 197           | 3,707  |
| Lapaha        |                  | 3,367      | 4,350  |               |               | 4,134  |
| Nukunuku      | 820              | 3,303      | 2,825  | 516           | 420           | 1,888  |
| Kolovai       | 444              | 2,216      | 1,412  | 211           | 281           | 920    |
| Vava'u        | 1,624            | 8,301      | 5,030  | 837           | 901           | 3,292  |
| Neiafu        | 348              | 1,185      | 917    | 65            | 205           | 647    |
| Pangaimotu    | 152              | 878        | 383    | 146           | 67            | 170    |
| Hahake        | 300              | 1,563      | 692    | 138           | 182           | 372    |
| Leimatu'a     | 361              | 2,145      | 1,466  | 210           | 123           | 1,133  |
| Hihifo        | 319              | 1,884      | 1,070  | 138           | 200           | 732    |
| Motu          | 144              | 644        | 501    | 140           | 124           | 237    |
| Ha'apai       | 789              | 3,298      | 1,408  | 138           | 197           | 1,072  |
| Pangai Hp     | 265              | 1,272      | 612    | 2             | 47            | 564    |
| Foa           | 164              | 576        | 307    | 89            | 3             | 216    |
| Lulunga       | 114              | 362        | 162    | 18            | 27            | 117    |
| Mu'omu'a      | 85               | 501        | 103    | 0             | 19            | 84     |
| Ha'ano        | 71               | 161        | 47     | 30            | 6             | 11     |
| Uiha          | 90               | 426        | 178    | 0             | 96            | 82     |
| 'Eua          | 533              | 4,304      | 1,037  | 57            | 452           | 528    |
| 'Eua Motu'a   | 300              | 2,592      | 693    | 20            | 415           | 258    |
| 'Eua Fo'ou    | 233              | 1,712      | 344    | 37            | 37            | 270    |
| Niuas         | 224              | 1,308      | 1,412  | 4             | 0             | 1,408  |
| Niuatoputapu  | 134              | 726        | 886    | 4             | 0             | 882    |
| Niuafo'ou     | 90               | 582        | 527    | 0             | 0             | 527    |

Table 20: Area of bush allotment in acres by the location of the bush allotment -2015

| Table 20: Area of bus | Total             | in acres by | the locatio     | ii oi tile bus  | sii allotillell    | 1-2013           |                   |                |
|-----------------------|-------------------|-------------|-----------------|-----------------|--------------------|------------------|-------------------|----------------|
|                       | acres -           | Perennial   | Annual          | Animal          |                    | Farm             |                   |                |
| Village               | bush<br>Allotment | crop        | crop<br>(acres) | Yard<br>(acres) | Pasture<br>(acres) | building (acres) | Fallow<br>(acres) | Otherp (acres) |
|                       |                   | (acres)     |                 |                 |                    |                  |                   |                |
| TONGA                 | 70,050            | 3,207       | 23,999          | 421             | 4,858              | 194              | 33,717            | 3654           |
| Kolofo'ou             | 50                | 0           | 23              | 0               | 0                  | 0                | 27                | 0              |
| Ma'ufanga             | 121               | 9           | 42              | 6               | 0                  | 0                | 39                | 25             |
| Nukunukumotu          | 32                | 4           | 7               | 0               | 0                  | 0                | 8                 | 14             |
| Oneata Island         | 0                 | 0           | 0               | 0               | 0                  | 0                | 0                 | 0              |
| Popua                 | 65                | 3           | 11              | 0               | 16                 | 0                | 17                | 18             |
| Tukutonga             | 0                 | 0           | 0               | 0               | 0                  | 0                | 0                 | 0              |
| Pangaimotu            | 1                 | 1           | 0               | 0               | 0                  | 0                | 0                 | 0              |
| Fafaa Island          | 0                 | 0           | 0               | 0               | 0                  | 0                | 0                 | 0              |
| Onevai Island         | 0                 | 0           | 0               | 0               | 0                  | 0                | 0                 | 0              |
| Ataa Island           | 0                 | 0           | 0               | 0               | 0                  | 0                | 0                 | 0              |
| Velitoa Hahake        | 0                 | 0           | 0               | 0               | 0                  | 0                | 0                 | 0              |
| Velitoa Hihifo        | 0                 | 0           | 0               | 0               | 0                  | 0                | 0                 | 0              |
| Kolomotu'a            | 265               | 5           | 107             | 0               | 11                 | 4                | 128               | 11             |
| Haveluloto            | 113               | 1           | 72              | 0               | 14                 | 0                | 25                | 1              |
| Tofoa                 | 235               | 2           | 119             | 0               | 17                 | 0                | 82                | 15             |
| Hofoa                 | 568               | 6           | 351             | 0               | 10                 | 1                | 189               | 12             |
| Puke                  | 656               | 13          | 300             | 0               | 20                 | 2                | 290               | 32             |
| Sia'atoutai           | 627               | 3           | 286             | 11              | 60                 | 38               | 171               | 57             |
| Vaini                 | 4,683             | 80          | 1,690           | 3               | 319                | 19               | 2,439             | 133            |
| Malapo                | 639               | 12          | 186             | 25              | 116                | 5                | 288               | 8              |
| Longoteme             | 1,196             | 48          | 252             | 0               | 25                 | 0                | 856               | 14             |
| Folaha                | 922               | 36          | 202             | 9               | 68                 | 0                | 593               | 13             |
| Nukuhetulu            | 221               | 2           | 53              | 0               | 0                  | 0                | 166               | 0              |
| Veitongo              | 927               | 21          | 373             | 0               | 40                 | 8                | 478               | 7              |
| Ha'ateiho             | 1,591             | 16          | 952             | 8               | 128                | 2                | 424               | 60             |
| Pea                   | 1,541             | 60          | 856             | 5               | 112                | 0                | 458               | 51             |
| Tokomololo            | 989               | 7           | 620             | 0               | 34                 | 0                | 312               | 16             |
| Tatakamotonga         | 1,576             | 15          | 561             | 0               | 221                | 3                | 754               | 23             |
| Holonga               | 362               | 18          | 64              | 1               | 66                 | 0                | 213               | 1              |

|                 | Takal            |           |         |         |         |          |         |         |
|-----------------|------------------|-----------|---------|---------|---------|----------|---------|---------|
|                 | Total<br>acres - | Perennial | Annual  | Animal  |         | Farm     |         |         |
|                 | bush             | crop      | crop    | Yard    | Pasture | building | Fallow  | Otherp  |
| Village         | Allotment        | (acres)   | (acres) | (acres) | (acres) | (acres)  | (acres) | (acres) |
| Pelehake        | 1,320            | 32        | 416     | 1       | 227     | 0        | 629     | 14      |
| Fua'amotu       | 2,847            | 47        | 880     | 1       | 935     | 9        | 829     | 147     |
| Nakolo          | 500              | 17        | 161     | 1       | 42      | 0        | 277     | 2       |
| Ha'asini/Hamula | 932              | 58        | 291     | 1       | 96      | 16       | 454     | 16      |
| Lavengatonga    | 695              | 44        | 175     | 5       | 20      | 0        | 436     | 15      |
| Haveluliku      | 211              | 7         | 64      | 0       | 40      | 0        | 98      | 2       |
| Fatumu          | 629              | 16        | 193     | 0       | 60      | 0        | 298     | 63      |
| Lapaha          | 2,395            | 146       | 728     | 0       | 134     | 10       | 1,282   | 96      |
| Talasiu         | 152              | 7         | 78      | 0       | 0       | 0        | 65      | 2       |
| Hoi             | 741              | 28        | 288     | 6       | 20      | 0        | 393     | 6       |
| Nukuleka        | 183              | 16        | 63      | 0       | 12      | 0        | 93      | 0       |
| Makaunga        | 361              | 2         | 113     | 0       | 40      | 0        | 205     | 0       |
| Talafo'ou       | 334              | 3         | 148     | 0       | 58      | 8        | 118     | 0       |
| Manuka          | 59               | 4         | 17      | 0       | 2       | 0        | 36      | 0       |
| Navutoka        | 814              | 39        | 292     | 0       | 77      | 0        | 395     | 13      |
| Kolonga         | 1,751            | 54        | 686     | 20      | 152     | 0        | 828     | 12      |
| Afa             | 407              | 29        | 97      | 0       | 0       | 0        | 280     | 1       |
| Niutoa          | 948              | 58        | 234     | 10      | 36      | 0        | 611     | 0       |
| Eueiki          | 79               | 7         | 19      | 0       | 0       | 0        | 54      | 0       |
| Fukave          | 0                | 0         | 0       | 0       | 0       | 0        | 0       | 0       |
| Nukunuku        | 1,126            | 45        | 621     | 1       | 71      | 0        | 360     | 29      |
| Matahau         | 714              | 8         | 438     | 0       | 20      | 0        | 228     | 20      |
| Matafonua       | 128              | 5         | 16      | 43      | 19      | 0        | 45      | 0       |
| Fatai           | 330              | 1         | 95      | 0       | 47      | 0        | 172     | 15      |
| Lakepa          | 323              | 18        | 128     | 5       | 20      | 0        | 150     | 3       |
| Vaotu'u         | 815              | 9         | 452     | 0       | 26      | 12       | 311     | 5       |
| Utulau          | 921              | 6         | 552     | 0       | 51      | 1        | 251     | 59      |
| Ha'alalo        | 377              | 8         | 275     | 0       | 4       | 0        | 90      | 1       |
| Ha'akame        | 423              | 6         | 257     | 0       | 24      | 1        | 117     | 20      |
| Houma           | 2,044            | 16        | 1,204   | 1       | 77      | 1        | 667     | 78      |
| Kolovai         | 493              | 8         | 233     | 9       | 38      | 0        | 201     | 4       |

|               | T. 1 . 1         |           |         |         |         |          |         |         |
|---------------|------------------|-----------|---------|---------|---------|----------|---------|---------|
|               | Total<br>acres - | Perennial | Annual  | Animal  |         | Farm     |         |         |
|               | bush             | crop      | crop    | Yard    | Pasture | building | Fallow  | Otherp  |
| Village       | Allotment        | (acres)   | (acres) | (acres) | (acres) | (acres)  | (acres) | (acres) |
| Te'ekiu       | 568              | 26        | 295     | 4       | 53      | 0        | 161     | 30      |
| Masilamea     | 301              | 2         | 124     | 1       | 16      | 0        | 141     | 17      |
| Fahefa        | 679              | 9         | 330     | 1       | 82      | 0        | 251     | 7       |
| Ha'utu        | 219              | 3         | 111     | 0       | 3       | 0        | 102     | 0       |
| Kala'au       | 222              | 0         | 120     | 0       | 8       | 0        | 58      | 36      |
| Fo'ui         | 683              | 4         | 420     | 0       | 52      | 8        | 176     | 24      |
| Ha'avakatolo  | 170              | 0         | 56      | 0       | 16      | 0        | 95      | 4       |
| Ahau          | 221              | 4         | 157     | 0       | 24      | 0        | 30      | 6       |
| Kanokupolu    | 160              | 1         | 79      | 0       | 15      | 0        | 57      | 8       |
| Ha'atafu      | 171              | 2         | 94      | 0       | 0       | 0        | 72      | 3       |
| Atataa        | 86               | 1         | 34      | 0       | 0       | 0        | 47      | 3       |
| Neiafu        | 314              | 16        | 81      | 1       | 5       | 0        | 151     | 60      |
| Fungamisi     | 149              | 11        | 50      | 0       | 16      | 0        | 24      | 50      |
| Falaleu       | 74               | 6         | 33      | 1       | 2       | 0        | 18      | 15      |
| Makave        | 188              | 5         | 77      | 0       | 15      | 0        | 55      | 36      |
| Toula         | 119              | 1         | 36      | 0       | 0       | 0        | 82      | 0       |
| Utui          | 102              | 5         | 29      | 0       | 10      | 0        | 24      | 34      |
| Ofu Island    | 69               | 1         | 14      | 2       | 0       | 0        | 52      | 0       |
| Okoa Island   | 16               | 1         | 2       | 0       | 0       | 0        | 4       | 10      |
| Olo'ua Island | 2                | 0         | 1       | 0       | 0       | 0        | 0       | 1       |
| Kenutu Island | 0                | 0         | 0       | 0       | 0       | 0        | 0       | 0       |
| Pangaimotu    | 777              | 20        | 120     | 0       | 55      | 4        | 466     | 112     |
| Utulei        | 231              | 2         | 30      | 0       | 4       | 0        | 143     | 52      |
| Nga'unoho     | 137              | 4         | 9       | 0       | 0       | 0        | 117     | 7       |
| Utungake      | 232              | 11        | 32      | 0       | 36      | 0        | 134     | 19      |
| Tapan Island  | 0                | 0         | 0       | 0       | 0       | 0        | 0       | 0       |
| Ha'alaufuli   | 542              | 19        | 76      | 0       | 8       | 8        | 365     | 65      |
| Ha'akio       | 106              | 8         | 19      | 0       | 24      | 0        | 50      | 4       |
| Houma         | 148              | 10        | 15      | 9       | 0       | 0        | 110     | 3       |
| Mangia        | 180              | 15        | 26      | 1       | 40      | 1        | 75      | 22      |
| Ta'anea       | 628              | 14        | 88      | 24      | 74      | 0        | 361     | 68      |

|                  | Takal            |           |         |         |         |          |         |         |
|------------------|------------------|-----------|---------|---------|---------|----------|---------|---------|
|                  | Total<br>acres - | Perennial | Annual  | Animal  |         | Farm     |         |         |
|                  | bush             | crop      | crop    | Yard    | Pasture | building | Fallow  | Otherp  |
| Village          | Allotment        | (acres)   | (acres) | (acres) | (acres) | (acres)  | (acres) | (acres) |
| Tu'anekivale     | 513              | 3         | 57      | 6       | 31      | 0        | 366     | 50      |
| Koloa            | 122              | 5         | 21      | 6       | 2       | 8        | 75      | 4       |
| Holeva           | 85               | 13        | 31      | 0       | 0       | 0        | 36      | 6       |
| Leimatu'a        | 2,077            | 310       | 419     | 16      | 32      | 0        | 1,086   | 214     |
| Holonga          | 756              | 21        | 75      | 1       | 56      | 0        | 520     | 83      |
| Feletoa          | 376              | 35        | 52      | 4       | 35      | 0        | 222     | 28      |
| Mataika          | 747              | 48        | 97      | 4       | 20      | 0        | 342     | 237     |
| Longomapu        | 814              | 186       | 202     | 0       | 12      | 0        | 333     | 81      |
| Taoa             | 692              | 121       | 103     | 0       | 0       | 0        | 330     | 138     |
| Tefisi           | 1,060            | 214       | 255     | 0       | 19      | 0        | 391     | 181     |
| Vaimalo          | 158              | 42        | 37      | 0       | 0       | 0        | 61      | 18      |
| Tu'anuku         | 692              | 124       | 118     | 0       | 68      | 0        | 254     | 128     |
| Кара             | 87               | 5         | 7       | 0       | 0       | 0        | 66      | 8       |
| Falevai          | 175              | 20        | 45      | 0       | 0       | 0        | 98      | 12      |
| Otea             | 139              | 12        | 26      | 0       | 0       | 0        | 93      | 8       |
| Lape Island      | 48               | 0         | 9       | 0       | 0       | 0        | 39      | 0       |
| Matamaka         | 93               | 5         | 19      | 0       | 0       | 0        | 62      | 6       |
| Nuapapu          | 197              | 18        | 44      | 1       | 0       | 0        | 121     | 14      |
| Ovaka Island     | 132              | 1         | 22      | 0       | 3       | 0        | 96      | 10      |
| Taunga Island    | 65               | 0         | 6       | 0       | 0       | 0        | 50      | 8       |
| Hunga            | 316              | 17        | 43      | 0       | 0       | 0        | 248     | 8       |
| Foeata Island    | 0                | 0         | 0       | 0       | 0       | 0        | 0       | 0       |
| Vaka'eitu Island | 0                | 0         | 0       | 0       | 0       | 0        | 0       | 0       |
| Mounu Island     | 0                | 0         | 0       | 0       | 0       | 0        | 0       | 0       |
| 'Eu'eiki Island  | 6                | 0         | 0       | 0       | 0       | 0        | 6       | 0       |
| Mala Island      | 0                | 0         | 0       | 0       | 0       | 0        | 0       | 0       |
| Fofoa Island     | 4                | 0         | 2       | 0       | 0       | 0        | 2       | 0       |
| Pangai           | 778              | 4         | 223     | 5       | 11      | 14       | 501     | 21      |
| Hihifo           | 705              | 1         | 281     | 2       | 7       | 1        | 399     | 14      |
| Holopeka         | 121              | 0         | 33      | 1       | 0       | 1        | 87      | 0       |
| Koulo            | 176              | 4         | 52      | 0       | 0       | 0        | 119     | 1       |

|                  | Total     |           |         |         |         |          |         |         |
|------------------|-----------|-----------|---------|---------|---------|----------|---------|---------|
|                  | acres -   | Perennial | Annual  | Animal  |         | Farm     |         |         |
|                  | bush      | crop      | crop    | Yard    | Pasture | building | Fallow  | Otherp  |
| Village          | Allotment | (acres)   | (acres) | (acres) | (acres) | (acres)  | (acres) | (acres) |
| Fangale'ounga    | 95        | 6         | 26      | 0       | 0       | 0        | 60      | 3       |
| Fotua            | 144       | 17        | 50      | 0       | 7       | 0        | 71      | 0       |
| Lotofoa          | 274       | 38        | 48      | 0       | 1       | 2        | 168     | 18      |
| Faleloa          | 298       | 26        | 134     | 1       | 16      | 0        | 110     | 10      |
| Ha'afakahenga    | 43        | 10        | 10      | 0       | 0       | 0        | 23      | 0       |
| Ha'ateiho Si'i   | 77        | 10        | 29      | 0       | 0       | 0        | 32      | 7       |
| Ha'afeva Island  | 158       | 1         | 82      | 0       | 0       | 0        | 53      | 21      |
| Tungua Island    | 121       | 1         | 57      | 0       | 0       | 0        | 51      | 12      |
| Fotuha'a Island  | 77        | 2         | 50      | 0       | 0       | 0        | 18      | 8       |
| O'ua Island      | 93        | 3         | 37      | 0       | 0       | 0        | 39      | 14      |
| Matuku Island    | 29        | 0         | 16      | 0       | 0       | 0        | 13      | 0       |
| Kotu Island      | 46        | 4         | 28      | 0       | 0       | 0        | 9       | 4       |
| Nomuka Island    | 474       | 9         | 152     | 0       | 0       | 0        | 309     | 4       |
| Mango Island     | 29        | 2         | 11      | 0       | 0       | 0        | 17      | 0       |
| Fonoifua Island  | 93        | 3         | 17      | 0       | 0       | 0        | 72      | 0       |
| Nomukeiki Island | 0         | 0         | 0       | 0       | 0       | 0        | 0       | 0       |
| Fakakai          | 66        | 11        | 25      | 0       | 0       | 0        | 16      | 14      |
| Pukotala         | 29        | 0         | 19      | 0       | 0       | 0        | 10      | 0       |
| Ha'ano           | 26        | 0         | 15      | 0       | 0       | 0        | 11      | 0       |
| Muitoa           | 12        | 2         | 7       | 0       | 0       | 0        | 3       | 0       |
| Mo'unga'one Isla | 75        | 2         | 23      | 0       | 0       | 0        | 38      | 14      |
| Uiha             | 348       | 2         | 103     | 0       | 3       | 0        | 225     | 16      |
| Felemea          | 109       | 0         | 47      | 0       | 0       | 0        | 62      | 0       |
| Lofanga Island   | 196       | 0         | 57      | 0       | 0       | 0        | 140     | 0       |
| Tofua Island     | 8         | 5         | 3       | 0       | 0       | 0        | 0       | 0       |
| Ohonua           | 1,126     | 119       | 208     | 26      | 101     | 2        | 595     | 76      |
| Tufuvai          | 270       | 15        | 40      | 9       | 5       | 0        | 172     | 30      |
| Pangai           | 239       | 1         | 39      | 2       | 3       | 0        | 180     | 14      |
| Houma            | 719       | 53        | 142     | 54      | 102     | 0        | 313     | 56      |
| Ha' atu'a        | 1,414     | 110       | 284     | 23      | 65      | 10       | 803     | 119     |
| Ta'anga          | 205       | 13        | 33      | 0       | 47      | 0        | 93      | 20      |

|               | Total<br>acres -  | Perennial       | Annual          | Animal          |                    | Farm                |                   |                   |
|---------------|-------------------|-----------------|-----------------|-----------------|--------------------|---------------------|-------------------|-------------------|
| Village       | bush<br>Allotment | crop<br>(acres) | crop<br>(acres) | Yard<br>(acres) | Pasture<br>(acres) | building<br>(acres) | Fallow<br>(acres) | Otherp<br>(acres) |
| Angaha        | 163               | 9               | 31              | 0               | 15                 | 0                   | 84                | 24                |
| Futu          | 232               | 13              | 58              | 17              | 1                  | 0                   | 127               | 17                |
| Esia          | 109               | 21              | 38              | 2               | 10                 | 0                   | 39                | 0                 |
| Sapa'ata      | 24                | 3               | 6               | 0               | 0                  | 0                   | 15                | 0                 |
| Fata'ulua     | 216               | 40              | 49              | 0               | 0                  | 0                   | 124               | 3                 |
| Mu'a          | 168               | 12              | 54              | 23              | 0                  | 0                   | 79                | 0                 |
| Tongamama'o   | 100               | 6               | 22              | 3               | 0                  | 0                   | 70                | 0                 |
| Petani        | 234               | 24              | 70              | 0               | 0                  | 0                   | 140               | 0                 |
| Mata'aho      | 136               | 12              | 74              | 0               | 0                  | 0                   | 47                | 3                 |
| Hihfo         | 568               | 27              | 145             | 0               | 8                  | 0                   | 362               | 26                |
| Vaipoa        | 379               | 13              | 106             | 2               | 0                  | 0                   | 245               | 13                |
| Falehau       | 613               | 14              | 210             | 0               | 0                  | 0                   | 390               | 0                 |
| Tafahi Island | 52                | 10              | 15              | 0               | 0                  | 0                   | 28                | 0                 |
| Esia          | 302               | 14              | 45              | 0               | 0                  | 0                   | 243               | 0                 |
| Kolofo'ou     | 72                | 2               | 8               | 0               | 0                  | 0                   | 63                | 0                 |
| Sapa'ata      | 120               | 5               | 24              | 0               | 0                  | 0                   | 91                | 0                 |
| Fata'ulua     | 80                | 4               | 11              | 0               | 0                  | 0                   | 66                | 0                 |
| Mata'aho      | 64                | 4               | 20              | 0               | 0                  | 0                   | 33                | 8                 |
| Mu'a          | 114               | 2               | 10              | 0               | 0                  | 0                   | 103               | 0                 |
| Tongamama'o   | 76                | 2               | 15              | 0               | 0                  | 0                   | 60                | 0                 |
| Petani        | 280               | 6               | 17              | 0               | 0                  | 0                   | 257               | 0                 |

Table 21: Gender of head of agriculture active households - 2015

| Table 21: Gender of nead of |        |            |        |        | of Agricultura | l Active |
|-----------------------------|--------|------------|--------|--------|----------------|----------|
|                             | Hea    | d of house | hold   |        | Households     |          |
| District                    | Total  | Male       | Female | Total  | Male           | Female   |
| TONGA                       | 16,112 | 12,849     | 3,263  | 13,936 | 11,290         | 2,646    |
| Tongatapu                   | 11,908 | 9,347      | 2,561  | 9,958  | 7,951          | 2,007    |
| Kolofo'ou                   | 2,805  | 2,155      | 650    | 2,271  | 1,769          | 502      |
| Kolomotu'a                  | 2,578  | 1,988      | 590    | 1,863  | 1,469          | 394      |
| Vaini                       | 2,161  | 1,723      | 438    | 1,845  | 1,482          | 363      |
| Tatakamotonga               | 1,244  | 990        | 254    | 1,137  | 920            | 217      |
| Lapaha                      | 1,229  | 986        | 243    | 1,149  | 933            | 216      |
| Nukunuku                    | 1,251  | 990        | 261    | 1,133  | 914            | 219      |
| Kolovai                     | 640    | 515        | 125    | 560    | 464            | 96       |
| Vava'u                      | 2,359  | 1,979      | 380    | 2,190  | 1,857          | 333      |
| Neiafu                      | 954    | 788        | 166    | 797    | 672            | 125      |
| Pangaimotu                  | 183    | 143        | 40     | 183    | 143            | 40       |
| Hahake                      | 327    | 266        | 61     | 323    | 264            | 59       |
| Leimatu'a                   | 399    | 342        | 57     | 396    | 340            | 56       |
| Hihifo                      | 343    | 296        | 47     | 340    | 295            | 45       |
| Motu                        | 153    | 144        | 9      | 151    | 143            | 8        |
| Ha'apai                     | 932    | 780        | 152    | 915    | 769            | 146      |
| Pangai Hp                   | 340    | 275        | 65     | 329    | 267            | 62       |
| Foa                         | 194    | 155        | 39     | 192    | 155            | 37       |
| Lulunga                     | 126    | 115        | 11     | 124    | 113            | 11       |
| Mu'omu'a                    | 92     | 80         | 12     | 91     | 79             | 12       |
| Ha'ano                      | 83     | 72         | 11     | 82     | 72             | 10       |
| Uiha                        | 97     | 83         | 14     | 97     | 83             | 14       |
| 'Eua                        | 643    | 506        | 137    | 619    | 491            | 128      |
| 'Eua Motu'a                 | 357    | 293        | 64     | 346    | 286            | 60       |
| 'Eua Fo'ou                  | 286    | 213        | 73     | 273    | 205            | 68       |
| Niuas                       | 270    | 237        | 33     | 254    | 222            | 32       |
| Niuatoputapu                | 164    | 145        | 19     | 152    | 133            | 19       |
| Niuafo'ou                   | 106    | 92         | 14     | 102    | 89             | 13       |

Table 22: Relation of members to head of agricultural active households - 2015

| Table 22: Relation |                    |                   |                  |                       |          |                | d of Househ    | nolds           |                      |                 |           |                |
|--------------------|--------------------|-------------------|------------------|-----------------------|----------|----------------|----------------|-----------------|----------------------|-----------------|-----------|----------------|
|                    |                    | lland of          |                  | Biological            | Adopted  | Broth          |                | Paren           | Parent               | Child of spouse | Other     | No             |
| District           | Total              | Head of household | Chausa           | born son and          | son or   | er /<br>Sister | Grandchi<br>Id | t of            | of                   | (step child)    | relatives | relation       |
| District TONGA     | -                  |                   | Spouse           | daughter <b>34214</b> | daughter | 1427           |                | head <b>542</b> | spouse<br><b>368</b> |                 | 8426      | l .            |
|                    | <b>82353</b> 60537 | 13936             | <b>9819</b> 6901 |                       | 1303     |                | 11258          |                 |                      | 347             | 6798      | <b>713</b> 634 |
| Tongatapu          |                    | 9958              |                  | 25089                 | 826      | 1106           | 8365           | 378             | 259                  | 223             |           |                |
| Kolofo'ou          | 14073              | 2271              | 1504             | 5497                  | 210      | 323            | 2013           | 83              | 49                   | 52              | 1904      | 167            |
| Kolomotu'a         | 11469              | 1863              | 1294             | 4561                  | 135      | 252            | 1596           | 88              | 54                   | 33              | 1451      | 142            |
| Vaini              | 11564              | 1845              | 1277             | 4815                  | 150      | 231            | 1504           | 83              | 75<br>45             | 59              | 1417      | 108            |
| Tatakamotonga      | 6793               | 1137              | 814              | 2856                  | 122      | 94             | 1035           | 23              | 15                   | 28              | 598       | 71             |
| Lapaha             | 6727               | 1149              | 811              | 3077                  | 59       | 67             | 875            | 40              | 18                   | 16              | 579       | 36             |
| Nukunuku           | 6519               | 1133              | 797              | 2853                  | 111      | 84             | 806            | 38              | 38                   | 30              | 545       | 84             |
| Kolovai            | 3392               | 560               | 404              | 1430                  | 39       | 55             | 536            | 23              | 10                   | 5               | 304       | 26             |
| Vava'u             | 11990              | 2190              | 1621             | 5161                  | 235      | 169            | 1591           | 84              | 53                   | 60              | 781       | 45             |
| Neiafu             | 4202               | 797               | 591              | 1829                  | 73       | 64             | 519            | 25              | 18                   | 15              | 241       | 30             |
| Pangaimotu         | 1117               | 183               | 131              | 453                   | 28       | 21             | 210            | 8               | 7                    | 1               | 71        | 4              |
| Hahake             | 1828               | 323               | 241              | 765                   | 44       | 17             | 296            | 15              | 7                    | 10              | 108       | 2              |
| Leimatu'a          | 2202               | 396               | 281              | 954                   | 47       | 22             | 290            | 16              | 17                   | 8               | 168       | 3              |
| Hihifo             | 1924               | 340               | 252              | 844                   | 14       | 43             | 222            | 19              | 3                    | 17              | 165       | 5              |
| Motu               | 717                | 151               | 125              | 316                   | 29       | 2              | 54             | 1               | 1                    | 9               | 28        | 1              |
| Ha'apai            | 4918               | 915               | 666              | 1994                  | 119      | 84             | 570            | 50              | 29                   | 41              | 427       | 23             |
| Pangai Hp          | 1883               | 329               | 234              | 766                   | 67       | 36             | 211            | 18              | 9                    | 21              | 186       | 6              |
| Foa                | 1137               | 192               | 142              | 478                   | 15       | 12             | 155            | 11              | 9                    | 13              | 97        | 13             |
| Lulunga            | 566                | 124               | 95               | 224                   | 10       | 5              | 64             | 1               | 1                    | 2               | 39        | 1              |
| Mu'omu'a           | 493                | 91                | 66               | 204                   | 14       | 9              | 58             | 4               | 3                    | 1               | 43        | 0              |
| Ha'ano             | 384                | 82                | 64               | 160                   | 1        | 11             | 24             | 7               | 4                    | 4               | 24        | 3              |
| Uiha               | 455                | 97                | 65               | 162                   | 12       | 11             | 58             | 9               | 3                    | 0               | 38        | 0              |
| 'Eua               | 3561               | 619               | 441              | 1392                  | 102      | 56             | 560            | 19              | 20                   | 23              | 323       | 6              |
| 'Eua Motu'a        | 1991               | 346               | 261              | 809                   | 61       | 33             | 284            | 14              | 9                    | 8               | 161       | 5              |
| 'Eua Fo'ou         | 1570               | 273               | 180              | 583                   | 41       | 23             | 276            | 5               | 11                   | 15              | 162       | 1              |
| Niuas              | 1347               | 254               | 190              | 578                   | 21       | 12             | 172            | 11              | 7                    | 0               | 97        | 5              |
| Niuatoputapu       | 808                | 152               | 116              | 351                   | 10       | 6              | 111            | 5               | 6                    | 0               | 49        | 2              |
| Niuafo'ou          | 539                | 102               | 74               | 227                   | 11       | 6              | 61             | 6               | 1                    | 0               | 48        | 3              |

Table 23: Number of agricultural active household members by 5 years age group - 2015

|                        |               |                         | 1              |                     | 1                   | 1                   |                     | 1                   |                     |                     | year age            | group - 1           | 100                 | 1                   |                     |                     |                     |                     |                     |                     |                     |                       |                   |
|------------------------|---------------|-------------------------|----------------|---------------------|---------------------|---------------------|---------------------|---------------------|---------------------|---------------------|---------------------|---------------------|---------------------|---------------------|---------------------|---------------------|---------------------|---------------------|---------------------|---------------------|---------------------|-----------------------|-------------------|
| District               | Total         | less<br>than 5<br>years | 5 - 9<br>years | 10 -<br>14<br>years | 15 -<br>19<br>years | 20 -<br>24<br>years | 25 -<br>29<br>years | 30 -<br>34<br>years | 35 -<br>39<br>years | 40 -<br>44<br>years | 45 -<br>49<br>years | 50 -<br>54<br>years | 55 -<br>59<br>years | 60 -<br>64<br>years | 65 -<br>69<br>years | 70 -<br>74<br>years | 75 -<br>79<br>years | 80 -<br>84<br>years | 85 -<br>89<br>years | 90 -<br>94<br>years | 95 -<br>99<br>years | 100<br>+<br>yea<br>rs | Not<br>State<br>d |
| TONGA                  | 82353         | 9328                    | 9921           | 9962                | 8986                | 7063                | 5501                | 4965                | 4441                | 4230                | 4361                | 3411                | 2674                | 2239                | 1873                | 1263                | 1115                | 596                 | 322                 | 82                  | 20                  | 0                     | 0                 |
| Tongatapu              | 60537         | 6909                    | 7168           | 7193                | 6684                | 5490                | 4262                | 3784                | 3331                | 3035                | 3190                | 2409                | 1897                | 1566                | 1297                | 857                 | 766                 | 414                 | 214                 | 58                  | 13                  | 0                     | 0                 |
| Kolofo'ou              | 14073         | 1568                    | 1568           | 1569                | 1541                | 1348                | 1134                | 907                 | 778                 | 677                 | 769                 | 602                 | 433                 | 352                 | 311                 | 201                 | 163                 | 92                  | 44                  | 15                  | 1                   | 0                     | 0                 |
| Kolomotu'a             | 11469         | 1239                    | 1246           | 1307                | 1282                | 1118                | 846                 | 727                 | 641                 | 582                 | 565                 | 488                 | 413                 | 336                 | 243                 | 173                 | 147                 | 69                  | 32                  | 7                   | 8                   | 0                     | 0                 |
| Vaini<br>Tatakamotonga | 11564<br>6793 | 1346<br>803             | 1419<br>869    | 1407<br>821         | 1384<br>708         | 1006<br>609         | 821<br>450          | 704<br>426          | 654<br>371          | 568<br>297          | 593<br>355          | 404<br>267          | 340<br>207          | 288<br>181          | 223<br>164          | 131<br>84           | 146<br>91           | 84<br>51            | 36<br>34            | 8                   | 2                   | 0                     | 0                 |
| Lapaha                 | 6727          | 810                     | 872            | 844                 | 736                 | 600                 | 368                 | 432                 | 356                 | 348                 | 358                 | 256                 | 200                 | 151                 | 135                 | 92                  | 85                  | 49                  | 25                  | 9                   | 1                   | 0                     | 0                 |
| Nukunuku               | 6519          | 755                     | 769            | 818                 | 702                 | 529                 | 436                 | 382                 | 340                 | 383                 | 359                 | 267                 | 207                 | 157                 | 137                 | 106                 | 84                  | 47                  | 31                  | 9                   | 1                   | 0                     | 0                 |
| Kolovai                | 3392          | 388                     | 425            | 427                 | 331                 | 280                 | 207                 | 206                 | 191                 | 180                 | 191                 | 125                 | 97                  | 101                 | 84                  | 70                  | 50                  | 22                  | 12                  | 5                   | 0                   | 0                     | 0                 |
| Vava'u                 | 11990         | 1253                    | 1502           | 1592                | 1350                | 865                 | 637                 | 625                 | 586                 | 674                 | 646                 | 553                 | 418                 | 366                 | 346                 | 199                 | 190                 | 108                 | 63                  | 15                  | 2                   | 0                     | 0                 |
| Neiafu<br>Dangaimetu   | 4202<br>1117  | 392<br>135              | 498            | 525<br>158          | 511                 | 315<br>81           | 247<br>55           | 206<br>49           | 210<br>53           | 228<br>56           | 241<br>62           | 232<br>53           | 159<br>50           | 130                 | 108                 | 76<br>17            | 61<br>14            | 37<br>11            | 20<br>7             | 6<br>1              | 0                   | 0                     | 0                 |
| Pangaimotu             |               |                         | 144            |                     | 116                 |                     |                     |                     |                     |                     |                     |                     |                     | 29                  | 26                  |                     |                     |                     |                     | -                   |                     | ŭ                     |                   |
| Hahake                 | 1828          | 201                     | 230            | 243                 | 209                 | 123                 | 84                  | 87                  | 81                  | 113                 | 114                 | 80                  | 49                  | 55                  | 60                  | 22                  | 36                  | 26                  | 10                  | 3                   | 2                   | 0                     | 0                 |
| Leimatu'a              | 2202          | 277                     | 303            | 287                 | 227                 | 131                 | 117                 | 147                 | 118                 | 130                 | 94                  | 72                  | 75                  | 54                  | 69                  | 35                  | 32                  | 16                  | 16                  | 2                   | 0                   | 0                     | 0                 |
| Hihifo                 | 1924          | 181                     | 242            | 279                 | 218                 | 155                 | 98                  | 99                  | 80                  | 117                 | 89                  | 78                  | 53                  | 70                  | 64                  | 41                  | 37                  | 12                  | 8                   | 3                   | 0                   | 0                     | 0                 |
| Motu                   | 717           | 67                      | 85             | 100                 | 69                  | 60                  | 36                  | 37                  | 44                  | 30                  | 46                  | 38                  | 32                  | 28                  | 19                  | 8                   | 10                  | 6                   | 2                   | 0                   | 0                   | 0                     | 0                 |
| Ha'apai                | 4918          | 609                     | 637            | 559                 | 438                 | 366                 | 330                 | 275                 | 290                 | 262                 | 241                 | 203                 | 179                 | 142                 | 118                 | 118                 | 87                  | 38                  | 20                  | 4                   | 2                   | 0                     | 0                 |
| Pangai Hp              | 1883          | 179                     | 215            | 255                 | 233                 | 163                 | 97                  | 88                  | 103                 | 113                 | 103                 | 78                  | 76                  | 49                  | 35                  | 38                  | 28                  | 16                  | 13                  | 0                   | 1                   | 0                     | 0                 |
| Foa                    | 1137          | 160                     | 138            | 136                 | 100                 | 87                  | 94                  | 67                  | 75                  | 40                  | 46                  | 47                  | 40                  | 31                  | 27                  | 20                  | 23                  | 2                   | 2                   | 2                   | 0                   | 0                     | 0                 |
| Lulunga                | 566           | 81                      | 88             | 35                  | 26                  | 42                  | 42                  | 44                  | 39                  | 33                  | 27                  | 23                  | 20                  | 23                  | 15                  | 16                  | 8                   | 2                   | 1                   | 1                   | 0                   | 0                     | 0                 |
| Mu'omu'a               | 493           | 78                      | 82             | 52                  | 22                  | 26                  | 35                  | 37                  | 29                  | 20                  | 26                  | 16                  | 12                  | 20                  | 15                  | 15                  | 4                   | 2                   | 1                   | 1                   | 0                   | 0                     | 0                 |
| Ha'ano                 | 384           | 49                      | 50             | 42                  | 25                  | 26                  | 29                  | 17                  | 21                  | 24                  | 23                  | 17                  | 15                  | 6                   | 12                  | 11                  | 11                  | 4                   | 2                   | 0                   | 0                   | 0                     | 0                 |
| Uiha                   | 455           | 62                      | 64             | 39                  | 32                  | 22                  | 33                  | 22                  | 23                  | 32                  | 16                  | 22                  | 16                  | 13                  | 14                  | 18                  | 13                  | 12                  | 1                   | 0                   | 1                   | 0                     | 0                 |
| 'Eua                   | 3561          | 409                     | 468            | 460                 | 357                 | 231                 | 191                 | 211                 | 173                 | 194                 | 219                 | 170                 | 126                 | 112                 | 88                  | 58                  | 45                  | 22                  | 20                  | 5                   | 2                   | 0                     | 0                 |
| 'Eua Motu'a            | 1991          | 239                     | 282            | 234                 | 184                 | 120                 | 106                 | 116                 | 116                 | 126                 | 127                 | 78                  | 70                  | 59                  | 44                  | 37                  | 30                  | 12                  | 10                  | 1                   | 0                   | 0                     | 0                 |
| 'Eua Fo'ou             | 1570          | 170                     | 186            | 226                 | 173                 | 111                 | 85                  | 95                  | 57                  | 68                  | 92                  | 92                  | 56                  | 53                  | 44                  | 21                  | 15                  | 10                  | 10                  | 4                   | 2                   | 0                     | 0                 |
| Niuas                  | 1347          | 148                     | 146            | 158                 | 157                 | 111                 | 81                  | 70                  | 61                  | 65                  | 65                  | 76                  | 54                  | 53                  | 24                  | 31                  | 27                  | 14                  | 5                   | 0                   | 1                   | 0                     | 0                 |
| Niuatoputapu           | 808           | 102                     | 89             | 82                  | 84                  | 66                  | 50                  | 54                  | 33                  | 35                  | 33                  | 47                  | 31                  | 38                  | 19                  | 24                  | 10                  | 8                   | 2                   | 0                   | 1                   | 0                     | 0                 |
| Niuafo'ou              | 539           | 46                      | 57             | 76                  | 73                  | 45                  | 31                  | 16                  | 28                  | 30                  | 32                  | 29                  | 23                  | 15                  | 5                   | 7                   | 17                  | 6                   | 3                   | 0                   | 0                   | 0                     | 0                 |

Table 24: Number of agricultural active household members by 5 years age group by gender- 2015

| Table 24. Nu  |       |       |        |       |           |        |       | y · -     | ,      |       | r age grou |        |       |            |        |       |            |        |       |            |        |
|---------------|-------|-------|--------|-------|-----------|--------|-------|-----------|--------|-------|------------|--------|-------|------------|--------|-------|------------|--------|-------|------------|--------|
|               |       | Total |        | le    | ss than 5 | years  |       | 5 - 9 yea | ars    | :     | 10 - 14 ye | ars    | 1     | L5 - 19 ye | ars    | 2     | 20 - 24 ye | ars    | 2     | 25 - 29 ye | ars    |
| District      | Total | Male  | Female | Total | Male      | Female | Total | Male      | Female | Total | Male       | Female | Total | Male       | Female | Total | Male       | Female | Total | Male       | Female |
| TONGA         | 82353 | 41016 | 41337  | 9196  | 4943      | 4385   | 9921  | 5119      | 4802   | 9962  | 5134       | 4828   | 8986  | 4635       | 4351   | 7063  | 3449       | 3614   | 5501  | 2610       | 2891   |
| Tongatapu     | 60537 | 30090 | 30447  | 6861  | 3636      | 3273   | 7168  | 3689      | 3479   | 7193  | 3676       | 3517   | 6684  | 3436       | 3248   | 5490  | 2710       | 2780   | 4262  | 2035       | 2227   |
| Kolofo'ou     | 14073 | 6965  | 7108   | 1557  | 800       | 768    | 1568  | 809       | 759    | 1569  | 783        | 786    | 1541  | 783        | 758    | 1348  | 698        | 650    | 1134  | 542        | 592    |
| Kolomotu'a    | 11469 | 5689  | 5780   | 1221  | 675       | 564    | 1246  | 621       | 625    | 1307  | 657        | 650    | 1282  | 676        | 606    | 1118  | 550        | 568    | 846   | 432        | 414    |
| Vaini         | 11564 | 5723  | 5841   | 1339  | 697       | 649    | 1419  | 730       | 689    | 1407  | 738        | 669    | 1384  | 683        | 701    | 1006  | 498        | 508    | 821   | 395        | 426    |
| Tatakamotonga | 6793  | 3416  | 3377   | 801   | 433       | 370    | 869   | 455       | 414    | 821   | 400        | 421    | 708   | 384        | 324    | 609   | 298        | 311    | 450   | 206        | 244    |
| Lapaha        | 6727  | 3366  | 3361   | 804   | 431       | 379    | 872   | 435       | 437    | 844   | 442        | 402    | 736   | 399        | 337    | 600   | 290        | 310    | 368   | 156        | 212    |
| Nukunuku      | 6519  | 3227  | 3292   | 754   | 397       | 358    | 769   | 399       | 370    | 818   | 440        | 378    | 702   | 343        | 359    | 529   | 243        | 286    | 436   | 207        | 229    |
| Kolovai       | 3392  | 1704  | 1688   | 385   | 203       | 185    | 425   | 240       | 185    | 427   | 216        | 211    | 331   | 168        | 163    | 280   | 133        | 147    | 207   | 97         | 110    |
| Vava'u        | 11990 | 5991  | 5999   | 1240  | 676       | 577    | 1502  | 794       | 708    | 1592  | 844        | 748    | 1350  | 689        | 661    | 865   | 379        | 486    | 637   | 289        | 348    |
| Neiafu        | 4202  | 2052  | 2150   | 391   | 198       | 194    | 498   | 259       | 239    | 525   | 281        | 244    | 511   | 261        | 250    | 315   | 133        | 182    | 247   | 104        | 143    |
| Pangaimotu    | 1117  | 538   | 579    | 135   | 67        | 68     | 144   | 71        | 73     | 158   | 77         | 81     | 116   | 58         | 58     | 81    | 37         | 44     | 55    | 25         | 30     |
| Hahake        | 1828  | 901   | 927    | 194   | 110       | 91     | 230   | 128       | 102    | 243   | 132        | 111    | 209   | 98         | 111    | 123   | 51         | 72     | 84    | 33         | 51     |
| Leimatu'a     | 2202  | 1117  | 1085   | 275   | 161       | 116    | 303   | 158       | 145    | 287   | 160        | 127    | 227   | 109        | 118    | 131   | 53         | 78     | 117   | 52         | 65     |
| Hihifo        | 1924  | 1009  | 915    | 181   | 104       | 77     | 242   | 130       | 112    | 279   | 147        | 132    | 218   | 123        | 95     | 155   | 78         | 77     | 98    | 56         | 42     |
| Motu          | 717   | 374   | 343    | 64    | 36        | 31     | 85    | 48        | 37     | 100   | 47         | 53     | 69    | 40         | 29     | 60    | 27         | 33     | 36    | 19         | 17     |
| Ha'apai       | 4918  | 2464  | 2454   | 567   | 329       | 280    | 637   | 320       | 317    | 559   | 297        | 262    | 438   | 244        | 194    | 366   | 175        | 191    | 330   | 156        | 174    |
| Pangai Hp     | 1883  | 930   | 953    | 164   | 100       | 79     | 215   | 113       | 102    | 255   | 131        | 124    | 233   | 119        | 114    | 163   | 85         | 78     | 97    | 45         | 52     |
| Foa           | 1137  | 555   | 582    | 144   | 82        | 78     | 138   | 67        | 71     | 136   | 72         | 64     | 100   | 57         | 43     | 87    | 34         | 53     | 94    | 44         | 50     |
| Lulunga       | 566   | 301   | 265    | 81    | 43        | 38     | 88    | 41        | 47     | 35    | 19         | 16     | 26    | 20         | 6      | 42    | 22         | 20     | 42    | 21         | 21     |
| Mu'omu'a      | 493   | 242   | 251    | 77    | 38        | 40     | 82    | 38        | 44     | 52    | 25         | 27     | 22    | 14         | 8      | 26    | 10         | 16     | 35    | 18         | 17     |
| Ha'ano        | 384   | 195   | 189    | 45    | 32        | 17     | 50    | 24        | 26     | 42    | 25         | 17     | 25    | 13         | 12     | 26    | 11         | 15     | 29    | 13         | 16     |
| Uiha          | 455   | 241   | 214    | 56    | 34        | 28     | 64    | 37        | 27     | 39    | 25         | 14     | 32    | 21         | 11     | 22    | 13         | 9      | 33    | 15         | 18     |
| 'Eua          | 3561  | 1774  | 1787   | 386   | 215       | 194    | 468   | 246       | 222    | 460   | 225        | 235    | 357   | 182        | 175    | 231   | 122        | 109    | 191   | 98         | 93     |
| 'Eua Motu'a   | 1991  | 1000  | 991    | 222   | 120       | 119    | 282   | 144       | 138    | 234   | 122        | 112    | 184   | 90         | 94     | 120   | 70         | 50     | 106   | 56         | 50     |
| 'Eua Fo'ou    | 1570  | 774   | 796    | 164   | 95        | 75     | 186   | 102       | 84     | 226   | 103        | 123    | 173   | 92         | 81     | 111   | 52         | 59     | 85    | 42         | 43     |
| Niuas         | 1347  | 697   | 650    | 142   | 87        | 61     | 146   | 70        | 76     | 158   | 92         | 66     | 157   | 84         | 73     | 111   | 63         | 48     | 81    | 32         | 49     |
| Niuatoputapu  | 808   | 419   | 389    | 97    | 63        | 39     | 89    | 41        | 48     | 82    | 47         | 35     | 84    | 47         | 37     | 66    | 40         | 26     | 50    | 21         | 29     |
| Niuafo'ou     | 539   | 278   | 261    | 45    | 24        | 22     | 57    | 29        | 28     | 76    | 45         | 31     | 73    | 37         | 36     | 45    | 23         | 22     | 31    | 11         | 20     |

|                        |            |            |            |            |            |            |            |            |            | 5 y        | ear age g  | roup       |            |            |            |            |            |            |            |            |           |
|------------------------|------------|------------|------------|------------|------------|------------|------------|------------|------------|------------|------------|------------|------------|------------|------------|------------|------------|------------|------------|------------|-----------|
|                        |            | 30 - 34 ye |            |            | 35 - 39 ye |            |            | 0 - 44 ye  |            |            | 15 - 49 ye |            |            | 0 - 54 ye  |            |            | 55 - 59 ye |            |            | 60 - 64 ye |           |
| District               | Total      | Male       | Female     
| TONGA                  | 4965       | 2247       | 2718       | 4441       | 2092       | 2349       | 4230       | 2036       | 2194       | 4361       | 2148       | 2213       | 3411       | 1743       | 1668       | 2674       | 1297       | 1377       | 2239       | 1101       | 1138      |
| Tongatapu              | 3784       | 1726       | 2058       | 3331       | 1576       | 1755       | 3035       | 1439       | 1596       | 3190       | 1572       | 1618       | 2409       | 1238       | 1171       | 1897       | 935        | 962        | 1566       | 772        | 794       |
| Kolofo'ou              | 907        | 442        | 465        | 778        | 352        | 426        | 677        | 313        | 364        | 769        | 360        | 409        | 602        | 314        | 288        | 433        | 208        | 225        | 352        | 185        | 167       |
| Kolomotu'a             | 727        | 335        | 392        | 641        | 293        | 348        | 582        | 286        | 296        | 565        | 272        | 293        | 488        | 240        | 248        | 413        | 193        | 220        | 336        | 162        | 174       |
| Vaini<br>Tatakamotonga | 704<br>426 | 296<br>189 | 408<br>237 | 654<br>371 | 315<br>188 | 339<br>183 | 568<br>297 | 265<br>141 | 303<br>156 | 593<br>355 | 309<br>188 | 284<br>167 | 404<br>267 | 199<br>143 | 205<br>124 | 340<br>207 | 185<br>102 | 155<br>105 | 288<br>181 | 146<br>84  | 142<br>97 |
| Lapaha                 | 432        | 201        | 231        | 356        | 175        | 181        | 348        | 163        | 185        | 358        | 170        | 188        | 256        | 140        | 116        | 200        | 102        | 98         | 151        | 76         | 75        |
| Nukunuku               | 382        | 169        | 213        | 340        | 158        | 182        | 383        | 180        | 203        | 359        | 176        | 183        | 267        | 137        | 130        | 207        | 99         | 108        | 157        | 78         | 79        |
| Kolovai                | 206        | 94         | 112        | 191        | 95         | 96         | 180        | 91         | 89         | 191        | 97         | 94         | 125        | 65         | 60         | 97         | 46         | 51         | 101        | 41         | 60        |
| Vava'u                 | 625        | 275        | 350        | 586        | 273        | 313        | 674        | 340        | 334        | 646        | 314        | 332        | 553        | 284        | 269        | 418        | 197        | 221        | 366        | 169        | 197       |
| Neiafu                 | 206        | 89         | 117        | 210        | 87         | 123        | 228        | 116        | 112        | 241        | 115        | 126        | 232        | 123        | 109        | 159        | 74         | 85         | 130        | 59         | 71        |
| Pangaimotu             | 49         | 26         | 23         | 53         | 28         | 25         | 56         | 28         | 28         | 62         | 29         | 33         | 53         | 21         | 32         | 50         | 25         | 25         | 29         | 11         | 18        |
| Hahake                 | 87         | 36         | 51         | 81         | 40         | 41         | 113        | 56         | 57         | 114        | 54         | 60         | 80         | 42         | 38         | 49         | 25         | 24         | 55         | 23         | 32        |
| Leimatu'a              | 147        | 65         | 82         | 118        | 55         | 63         | 130        | 71         | 59         | 94         | 47         | 47         | 72         | 38         | 34         | 75         | 37         | 38         | 54         | 22         | 32        |
| Hihifo                 | 99         | 41         | 58         | 80         | 41         | 39         | 117        | 55         | 62         | 89         | 46         | 43         | 78         | 39         | 39         | 53         | 24         | 29         | 70         | 36         | 34        |
| Motu                   | 37         | 18         | 19         | 44         | 22         | 22         | 30         | 14         | 16         | 46         | 23         | 23         | 38         | 21         | 17         | 32         | 12         | 20         | 28         | 18         | 10        |
| Ha'apai                | 275        | 128        | 147        | 290        | 135        | 155        | 262        | 134        | 128        | 241        | 120        | 121        | 203        | 99         | 104        | 179        | 80         | 99         | 142        | 71         | 71        |
| Pangai Hp              | 88         | 42         | 46         | 103        | 44         | 59         | 113        | 50         | 63         | 103        | 50         | 53         | 78         | 39         | 39         | 76         | 36         | 40         | 49         | 21         | 28        |
| Foa                    | 67         | 30         | 37         | 75         | 38         | 37         | 40         | 22         | 18         | 46         | 21         | 25         | 47         | 20         | 27         | 40         | 17         | 23         | 31         | 15         | 16        |
| Lulunga                | 44         | 22         | 22         | 39         | 19         | 20         | 33         | 19         | 14         | 27         | 14         | 13         | 23         | 15         | 8          | 20         | 10         | 10         | 23         | 12         | 11        |
| Mu'omu'a               | 37         | 19         | 18         | 29         | 12         | 17         | 20         | 14         | 6          | 26         | 13         | 13         | 16         | 7          | 9          | 12         | 1          | 11         | 20         | 13         | 7         |
| Ha'ano                 | 17         | 7          | 10         | 21         | 11         | 10         | 24         | 16         | 8          | 23         | 10         | 13         | 17         | 7          | 10         | 15         | 8          | 7          | 6          | 3          | 3         |
| Uiha                   | 22         | 8          | 14         | 23         | 11         | 12         | 32         | 13         | 19         | 16         | 12         | 4          | 22         | 11         | 11         | 16         | 8          | 8          | 13         | 7          | 6         |
| 'Eua                   | 211        | 85         | 126        | 173        | 82         | 91         | 194        | 92         | 102        | 219        | 110        | 109        | 170        | 84         | 86         | 126        | 54         | 72         | 112        | 63         | 49        |
| 'Eua Motu'a            | 116        | 41         | 75         | 116        | 54         | 62         | 126        | 64         | 62         | 127        | 65         | 62         | 78         | 42         | 36         | 70         | 29         | 41         | 59         | 35         | 24        |
| 'Eua Fo'ou             | 95         | 44         | 51         | 57         | 28         | 29         | 68         | 28         | 40         | 92         | 45         | 47         | 92         | 42         | 50         | 56         | 25         | 31         | 53         | 28         | 25        |
| Niuas                  | 70         | 33         | 37         | 61         | 26         | 35         | 65         | 31         | 34         | 65         | 32         | 33         | 76         | 38         | 38         | 54         | 31         | 23         | 53         | 26         | 27        |
| Niuatoputapu           | 54         | 26         | 28         | 33         | 14         | 19         | 35         | 13         | 22         | 33         | 13         | 20         | 47         | 21         | 26         | 31         | 21         | 10         | 38         | 18         | 20        |
| Niuafo'ou              | 16         | 7          | 9          | 28         | 12         | 16         | 30         | 18         | 12         | 32         | 19         | 13         | 29         | 17         | 12         | 23         | 10         | 13         | 15         | 8          | 7         |

|                     |            |           |            |            |           |          |            |           |          |          |           | 5 year ag | e group  |          |          |        |           |        |          |           |        |       |          |        |
|---------------------|------------|-----------|------------|------------|-----------|----------|------------|-----------|----------|----------|-----------|-----------|----------|----------|----------|--------|-----------|--------|----------|-----------|--------|-------|----------|--------|
|                     |            | 5 - 69 ye |            |            | 0 - 74 ye |          |            | 5 - 79 ye |          |          | 0 - 84 ye | 1         |          | 5 - 89 y | 1        | -      | 0 - 94 ye |        | <b>+</b> | 5 - 99 ye |        |       | 100 + ye |        |
| District            | Total      | Male      | Female     | Total      | Male      | Female   | Total      | Male      | Female   | Total    | Male      | Female    | Total    | Male     | Female   | Total  | Male      | Female | Total    | Male      | Female | Total | Male     | Female |
| TONGA               | 1873       | 911       | 962        | 1263       | 597       | 666      | 1115       | 525       | 590      | 596      | 258       | 338       | 322      | 135      | 187      | 82     | 31        | 51     | 20       | 5         | 15     | 0     | 0        | 0      |
| Tongatapu           | 1297       | 614       | 683        | 857        | 397       | 460      | 766        | 354       | 412      | 414      | 171       | 243       | 214      | 89       | 125      | 58     | 22        | 36     | 13       | 3         | 10     | 0     | 0        | 0      |
| Kolofo'ou           | 311        | 151       | 160        | 201        | 92        | 109      | 163        | 74        | 89       | 92       | 38        | 54        | 44       | 13       | 31       | 15     | 7         | 8      | 1        | 1         | 0      | 0     | 0        | 0      |
| Kolomotu'a<br>Vaini | 243<br>223 | 110<br>95 | 133<br>128 | 173<br>131 | 80<br>59  | 93<br>72 | 147<br>146 | 63<br>65  | 84<br>81 | 69<br>84 | 20<br>36  | 49<br>48  | 32<br>36 | 19<br>11 | 13<br>25 | 7<br>8 | 4<br>0    | 3<br>8 | 8 2      | 1<br>1    | 7<br>1 | 0     | 0        | 0      |
| Tatakamotonga       | 164        | 93<br>77  | 87         | 84         | 43        | 41       | 91         | 49        | 42       | 51       | 22        | 29        | 34       | 12       | 22       | 5      | 2         | 3      | 0        | 0         | 0      | 0     | 0        | 0      |
| Lapaha              | 135        | 67        | 68         | 92         | 42        | 50       | 85         | 35        | 50       | 49       | 26        | 23        | 25       | 11       | 14       | 9      | 5         | 4      | 1        | 0         | 1      | 0     | 0        | 0      |
| Nukunuku            | 137        | 68        | 69         | 106        | 51        | 55       | 84         | 44        | 40       | 47       | 19        | 28        | 31       | 17       | 14       | 9      | 2         | 7      | 1        | 0         | 1      | 0     | 0        | 0      |
| Kolovai             | 84         | 46        | 38         | 70         | 30        | 40       | 50         | 24        | 26       | 22       | 10        | 12        | 12       | 6        | 6        | 5      | 2         | 3      | 0        | 0         | 0      | 0     | 0        | 0      |
| Vava'u              | 346        | 185       | 161        | 199        | 103       | 96       | 190        | 89        | 101      | 108      | 56        | 52        | 63       | 29       | 34       | 15     | 6         | 9      | 2        | 0         | 2      | 0     | 0        | 0      |
| Neiafu              | 108        | 65        | 43         | 76         | 36        | 40       | 61         | 29        | 32       | 37       | 16        | 21        | 20       | 6        | 14       | 6      | 1         | 5      | 0        | 0         | 0      | 0     | 0        | 0      |
| Pangaimotu          | 26         | 14        | 12         | 17         | 9         | 8        | 14         | 2         | 12       | 11       | 4         | 7         | 7        | 5        | 2        | 1      | 1         | 0      | 0        | 0         | 0      | 0     | 0        | 0      |
| Hahake              | 60         | 25        | 35         | 22         | 8         | 14       | 36         | 18        | 18       | 26       | 16        | 10        | 10       | 4        | 6        | 3      | 2         | 1      | 2        | 0         | 2      | 0     | 0        | 0      |
| Leimatu'a           | 69         | 34        | 35         | 35         | 21        | 14       | 32         | 17        | 15       | 16       | 9         | 7         | 16       | 8        | 8        | 2      | 0         | 2      | 0        | 0         | 0      | 0     | 0        | 0      |
| Hihifo              | 64         | 36        | 28         | 41         | 22        | 19       | 37         | 17        | 20       | 12       | 7         | 5         | 8        | 5        | 3        | 3      | 2         | 1      | 0        | 0         | 0      | 0     | 0        | 0      |
| Motu                | 19         | 11        | 8          | 8          | 7         | 1        | 10         | 6         | 4        | 6        | 4         | 2         | 2        | 1        | 1        | 0      | 0         | 0      | 0        | 0         | 0      | 0     | 0        | 0      |
| Ha'apai             | 118        | 56        | 62         | 118        | 52        | 66       | 87         | 47        | 40       | 38       | 16        | 22        | 20       | 5        | 15       | 4      | 0         | 4      | 2        | 0         | 2      | 0     | 0        | 0      |
| Pangai Hp           | 35         | 18        | 17         | 38         | 13        | 25       | 28         | 13        | 15       | 16       | 7         | 9         | 13       | 4        | 9        | 0      | 0         | 0      | 1        | 0         | 1      | 0     | 0        | 0      |
| Foa                 | 27         | 12        | 15         | 20         | 10        | 10       | 23         | 13        | 10       | 2        | 1         | 1         | 2        | 0        | 2        | 2      | 0         | 2      | 0        | 0         | 0      | 0     | 0        | 0      |
| Lulunga             | 15         | 9         | 6          | 16         | 7         | 9        | 8          | 6         | 2        | 2        | 2         | 0         | 1        | 0        | 1        | 1      | 0         | 1      | 0        | 0         | 0      | 0     | 0        | 0      |
| -<br>Mu'omu'a       | 15         | 7         | 8          | 15         | 11        | 4        | 4          | 1         | 3        | 2        | 1         | 1         | 1        | 0        | 1        | 1      | 0         | 1      | 0        | 0         | 0      | 0     | 0        | 0      |
| Ha'ano              | 12         | 6         | 6          | 11         | 2         | 9        | 11         | 7         | 4        | 4        | 0         | 4         | 2        | 0        | 2        | 0      | 0         | 0      | 0        | 0         | 0      | 0     | 0        | 0      |
| Uiha                | 14         | 4         | 10         | 18         | 9         | 9        | 13         | 7         | 6        | 12       | 5         | 7         | 1        | 1        | 0        | 0      | 0         | 0      | 1        | 0         | 1      | 0     | 0        | 0      |
| 'Eua                | 88         | 41        | 47         | 58         | 31        | 27       | 45         | 22        | 23       | 22       | 9         | 13        | 20       | 8        | 12       | 5      | 3         | 2      | 2        | 2         | 0      | 0     | 0        | 0      |
| 'Eua Motu'a         | 44         | 21        | 23         | 37         | 20        | 17       | 30         | 15        | 15       | 12       | 6         | 6         | 10       | 5        | 5        | 1      | 1         | 0      | 0        | 0         | 0      | 0     | 0        | 0      |
| 'Eua Fo'ou          | 44         | 20        | 24         | 21         | 11        | 10       | 15         | 7         | 8        | 10       | 3         | 7         | 10       | 3        | 7        | 4      | 2         | 2      | 2        | 2         | 0      | 0     | 0        | 0      |
| Niuas               | 24         | 15        | 9          | 31         | 14        | 17       | 27         | 13        | 14       | 14       | 6         | 8         | 5        | 4        | 1        | 0      | 0         | 0      | 1        | 0         | 1      | 0     | 0        | 0      |
| Niuatoputapu        | 19         | 12        | 7          | 24         | 12        | 12       | 10         | 5         | 5        | 8        | 3         | 5         | 2        | 2        | 0        | 0      | 0         | 0      | 1        | 0         | 1      | 0     | 0        | 0      |
| Niuafo'ou           | 5          | 3         | 2          | 7          | 2         | 5        | 17         | 8         | 9        | 6        | 3         | 3         | 3        | 2        | 1        | 0      | 0         | 0      | 0        | 0         | 0      | 0     | 0        | 0      |

Table 25: Number of agricultural active household members by education levels - 2015

| Table 25: Number o |              | <u> </u>          | 15011014 111011 | ibers by car |             | Education    | Level      |                     |                     |         |          |
|--------------------|--------------|-------------------|-----------------|--------------|-------------|--------------|------------|---------------------|---------------------|---------|----------|
|                    |              |                   |                 |              |             |              |            | Tertiary -          | Tertiary -          |         |          |
|                    |              |                   | Pre-            | D            | Consider    |              | Post       | first stage of      | second stage        |         |          |
| District           | Total        | No                | primary         | Primary      | Secondary   | Secondary    | secondary  | secondary<br>school | of secondary school | Other   | Not      |
| District TONGA     | Total        | schooling<br>8878 | education       | education    | education   | education 2  | education  |                     | l .                 |         | Stated   |
|                    | 82353        |                   | 1495            | 14132        | 22719       | 25624        | 5674       | <b>2526</b>         | 588                 | 153     | 564      |
| Tongatapu          | 60537        | 6744              | 964             | 10101        | 15209       | 19716        | 4878       | 2130                | 475                 | 111     | 209      |
| Kolofo'ou          | 14073        | 1575              | 171             | 2070         | 3183        | 4660         | 1533       | 661                 | 167                 | 35      | 18       |
| Kolomotu'a         | 11469        | 1173              | 197             | 1674         | 2226        | 4105         | 1376       | 514                 | 105                 | 22      | 77       |
| Vaini              | 11564        | 1317              | 169             | 2049         | 3637        | 3435         | 710        | 167                 | 51                  | 1       | 28       |
| Tatakamotonga      | 6793         | 763               | 144             | 1241         | 1934        | 1924         | 439        | 251                 | 55                  | 35      | 7        |
| Lapaha             | 6727         | 852               | 64              | 1205         | 2035        | 2162         | 280        | 103                 | 3                   | 1       | 22       |
| Nukunuku           | 6519<br>3392 | 699<br>365        | 171<br>48       | 1176<br>686  | 1490<br>704 | 2201<br>1229 | 382<br>158 | 305<br>129          | 61                  | 17<br>0 | 17<br>40 |
| Kolovai<br>Vava'u  | 11990        | 1151              | 263             | 1999         | 4004        | 3655         | 158<br>494 | 247                 | 33<br>87            | 11      | 79       |
| Neiafu             | 4202         | 365               | 69              | 651          | 1321        | 1245         | 309        | 147                 | 59                  | 8       | 28       |
| Pangaimotu         | 1117         | 130               | 19              | 190          | 384         | 343          | 24         | 8                   | 7                   | 0       | 12       |
| Hahake             | 1828         | 147               | 74              | 343          | 523         | 611          | 72         | 32                  | 6                   | 2       | 18       |
| Leimatu'a          | 2202         | 260               | 43              | 389          | 771         | 643          | 50         | 22                  | 11                  | 1       | 12       |
| Hihifo             | 1924         | 171               | 49              | 343          | 789         | 509          | 24         | 31                  | 4                   | 0       | 4        |
| Motu               | 717          | 78                | 9               | 83           | 216         | 304          | 15         | 7                   | 0                   | 0       | 5        |
| Ha'apai            | 4918         | 515               | 126             | 973          | 1644        | 1320         | 145        | 82                  | 10                  | 26      | 77       |
| ·                  | 1883         | 139               | 57              | 305          | 643         | 554          | 106        | 33                  | 3                   | 19      | 24       |
| Pangai Hp          |              |                   |                 |              |             | 365          |            | 23                  |                     | 4       | 17       |
| Foa                | 1137         | 138               | 22              | 213          | 329         |              | 20         |                     | 6                   |         |          |
| Lulunga            | 566          | 76                | 13              | 141          | 214         | 106          | 5          | 2                   | 1                   | 0       | 8        |
| Mu'omu'a           | 493          | 64                | 22              | 112          | 146         | 116          | 5          | 19                  | 0                   | 2       | 7        |
| Ha'ano             | 384          | 53                | 1               | 78           | 166         | 72           | 1          | 3                   | 0                   | 1       | 9        |
| Uiha               | 455          | 45                | 11              | 124          | 146         | 107          | 8          | 2                   | 0                   | 0       | 12       |
| 'Eua               | 3561         | 318               | 120             | 803          | 1363        | 608          | 83         | 54                  | 12                  | 5       | 195      |
| 'Eua Motu'a        | 1991         | 148               | 104             | 408          | 809         | 404          | 48         | 32                  | 12                  | 0       | 26       |
| 'Eua Fo'ou         | 1570         | 170               | 16              | 395          | 554         | 204          | 35         | 22                  | 0                   | 5       | 169      |
| Niuas              | 1347         | 150               | 22              | 256          | 499         | 325          | 74         | 13                  | 4                   | 0       | 4        |
| Niuatoputapu       | 808          | 101               | 17              | 136          | 342         | 169          | 29         | 8                   | 3                   | 0       | 3        |
| Niuafo'ou          | 539          | 49                | 5               | 120          | 157         | 156          | 45         | 5                   | 1                   | 0       | 1        |

Table 26: Number of agricultural active household members by employment status - 2015

|               |       |             |          | Employmen             | t Status              |                            |         |       |
|---------------|-------|-------------|----------|-----------------------|-----------------------|----------------------------|---------|-------|
| District      | Total | Own-account | Employer | Employee - government | Employee -<br>private | Unpaid<br>family<br>worker | Student | Other |
| TONGA         | 53279 | 17666       | 531      | 4199                  | 7213                  | 1919                       | 8201    | 13550 |
| Tongatapu     | 39320 | 11475       | 183      | 3469                  | 6531                  | 1328                       | 6284    | 10050 |
| Kolofo'ou     | 9379  | 1854        | 57       | 1037                  | 2125                  | 25                         | 1496    | 2785  |
| Kolomotu'a    | 7695  | 1373        | 56       | 867                   | 1548                  | 426                        | 1376    | 2049  |
| Vaini         | 7404  | 2193        | 26       | 542                   | 1234                  | 200                        | 1160    | 2049  |
| Tatakamotonga | 4302  | 1345        | 2        | 341                   | 554                   | 4                          | 678     | 1378  |
| Lapaha        | 4207  | 2123        | 25       | 227                   | 349                   | 556                        | 616     | 311   |
| Nukunuku      | 4178  | 1620        | 12       | 308                   | 548                   | 115                        | 621     | 954   |
| Kolovai       | 2155  | 967         | 5        | 147                   | 173                   | 2                          | 337     | 524   |
| Vava'u        | 7656  | 3236        | 92       | 374                   | 487                   | 413                        | 1152    | 1902  |
| Neiafu        | 2788  | 528         | 28       | 220                   | 174                   | 362                        | 476     | 1000  |
| Pangaimotu    | 680   | 322         | 2        | 10                    | 16                    | 0                          | 106     | 224   |
| Hahake        | 1161  | 707         | 0        | 47                    | 35                    | 10                         | 162     | 200   |
| Leimatu'a     | 1337  | 754         | 1        | 43                    | 45                    | 7                          | 166     | 321   |
| Hihifo        | 1222  | 676         | 5        | 38                    | 172                   | 33                         | 181     | 117   |
| Motu          | 468   | 249         | 56       | 16                    | 45                    | 1                          | 61      | 40    |
| Ha'apai       | 3155  | 1587        | 239      | 130                   | 29                    | 11                         | 335     | 824   |
| Pangai Hp     | 1249  | 435         | 153      | 111                   | 24                    | 9                          | 220     | 297   |
| Foa           | 719   | 347         | 8        | 2                     | 2                     | 1                          | 66      | 293   |
| Lulunga       | 362   | 288         | 7        | 7                     | 3                     | 0                          | 8       | 49    |
| Mu'omu'a      | 282   | 170         | 27       | 6                     | 0                     | 0                          | 10      | 69    |
| Ha'ano        | 247   | 170         | 0        | 1                     | 0                     | 0                          | 13      | 63    |
| Uiha          | 296   | 177         | 44       | 3                     | 0                     | 1                          | 18      | 53    |
| 'Eua          | 2247  | 817         | 12       | 151                   | 144                   | 167                        | 304     | 652   |
| 'Eua Motu'a   | 1253  | 677         | 5        | 91                    | 133                   | 7                          | 142     | 198   |
| 'Eua Fo'ou    | 994   | 140         | 7        | 60                    | 11                    | 160                        | 162     | 454   |
| Niuas         | 901   | 551         | 5        | 75                    | 22                    | 0                          | 126     | 122   |
| Niuatoputapu  | 540   | 340         | 5        | 31                    | 4                     | 0                          | 72      | 88    |
| Niuafo'ou     | 361   | 211         | 0        | 44                    | 18                    | 0                          | 54      | 34    |

Table 27: Number of agricultural active household members by employment status - 2015

|  |       |           |           |            | District |               |        |          |         |
|--|-------|-----------|-----------|------------|----------|---------------|--------|----------|---------|
| Sector of Employment   | TONGA | Tongatapu | Kolofo'ou | Kolomotu'a | Vaini    | Tatakamotonga | Lapaha | Nukunuku | Kolovai |
| Total  | 32071 | 23136     | 5127      | 4308       | 4214     | 2268          | 3300   | 2615     | 1304    |
| Agriculture forestry and fishing                               | 10424 | 6784      | 602       | 766        | 1409     | 1004          | 1393   | 1034     | 576     |
| Mining and quarrying   | 95    | 78        | 10        | 21         | 33       | 4             | 3      | 5        | 2       |
| Manufacturing  | 6089  | 3765      | 504       | 672        | 886      | 290           | 696    | 520      | 197     |
| Electricity gas steam and air conditioning supply              | 366   | 322       | 114       | 76         | 58       | 25            | 10     | 28       | 11      |
| Water supply sewqarage waste management & remediation activity | 122   | 95        | 20        | 22         | 24       | 17            | 4      | 8        | 0       |
| Construction   | 1163  | 1056      | 284       | 251        | 248      | 91            | 61     | 107      | 14      |
| Trade  | 956   | 807       | 301       | 96         | 137      | 128           | 58     | 66       | 21      |
| Transportation and storage                                     | 578   | 527       | 165       | 96         | 92       | 83            | 44     | 24       | 23      |
| Accomodation and food service activities                       | 735   | 636       | 225       | 118        | 125      | 47            | 39     | 40       | 42      |
| Information and communication                                  | 406   | 353       | 150       | 75         | 42       | 28            | 12     | 35       | 11      |
| Financial and insurance activities                             | 564   | 524       | 206       | 143        | 74       | 37            | 15     | 37       | 12      |
| Real estate rental and leasing activities                      | 48    | 44        | 17        | 10         | 0        | 3             | 2      | 10       | 2       |
| Professional science and technical activities                  | 1146  | 1034      | 315       | 375        | 148      | 41            | 39     | 64       | 52      |
| Administrative and support services activities                 | 605   | 529       | 230       | 97         | 98       | 16            | 52     | 32       | 4       |
| Education  | 1544  | 1178      | 278       | 201        | 226      | 170           | 103    | 149      | 51      |
| Human health and social work                                   | 458   | 393       | 108       | 93         | 89       | 44            | 13     | 32       | 14      |
| Arts entertainment and recreation                              | 96    | 86        | 41        | 7          | 17       | 6             | 6      | 8        | 1       |
| Other service activities                                       | 3760  | 3089      | 1050      | 842        | 283      | 70            | 401    | 266      | 177     |
| Public administration and defense compulsory social security   | 1096  | 990       | 311       | 233        | 162      | 88            | 90     | 82       | 24      |
| Activities of household as employers                           | 805   | 325       | 54        | 20         | 11       | 9             | 220    | 9        | 2       |
| Extra-territorial organisation and bodies                      | 325   | 324       | 100       | 45         | 21       | 39            | 16     | 46       | 57      |
| Missing  | 690   | 197       | 42        | 49         | 31       | 28            | 23     | 13       | 11      |

|  |        |        |            | District |           |        |      |
|--|--------|--------|------------|----------|-----------|--------|------|
| Sector of Employment   | Vava'u | Neiafu | Pangaimotu | Hahake   | Leimatu'a | Hihifo | Motu |
| Total  | 4738   | 1365   | 359        | 806      | 867       | 933    | 408  |
| Agriculture forestry and fishing                               | 1711   | 220    | 142        | 295      | 397       | 478    | 179  |
| Mining and quarrying   | 9      | 4      | 0          | 1        | 0         | 1      | 3    |
| Manufacturing  | 1067   | 101    | 122        | 305      | 278       | 247    | 14   |
| Electricity gas steam and air conditioning supply              | 21     | 10     | 1          | 3        | 2         | 4      | 1    |
| Water supply sewqarage waste management & remediation activity | 13     | 12     | 0          | 1        | 0         | 0      | 0    |
| Construction   | 61     | 30     | 9          | 10       | 8         | 1      | 3    |
| Trade  | 121    | 95     | 1          | 4        | 7         | 11     | 3    |
| Transportation and storage                                     | 30     | 20     | 1          | 3        | 3         | 0      | 3    |
| Accomodation and food service activities                       | 69     | 52     | 2          | 6        | 0         | 1      | 8    |
| Information and communication                                  | 27     | 21     | 1          | 0        | 2         | 2      | 1    |
| Financial and insurance activities                             | 17     | 9      | 1          | 2        | 2         | 2      | 1    |
| Real estate rental and leasing activities                      | 3      | 2      | 0          | 0        | 1         | 0      | 0    |
| Professional science and technical activities                  | 74     | 24     | 5          | 21       | 15        | 6      | 3    |
| Administrative and support services activities                 | 59     | 55     | 0          | 0        | 1         | 2      | 1    |
| Education  | 209    | 97     | 12         | 35       | 26        | 31     | 8    |
| Human health and social work                                   | 26     | 17     | 0          | 5        | 2         | 1      | 1    |
| Arts entertainment and recreation                              | 8      | 3      | 1          | 1        | 1         | 1      | 1    |
| Other service activities                                       | 574    | 260    | 37         | 54       | 72        | 134    | 17   |
| Public administration and defense compulsory social security   | 50     | 16     | 2          | 11       | 13        | 1      | 7    |
| Activities of household as employers                           | 424    | 258    | 0          | 41       | 20        | 0      | 105  |
| Extra-territorial organisation and bodies                      | 1      | 1      | 0          | 0        | 0         | 0      | 0    |
| Missing  | 164    | 58     | 22         | 8        | 17        | 10     | 49   |

|  |         |        |     | District |          |        |      |
|--|---------|--------|-----|----------|----------|--------|------|
|  |         | Pangai |     |          |          |        |      |
| Sector of Employment   | Ha'apai | Нр     | Foa | Lulunga  | Mu'omu'a | Ha'ano | Uiha |
| Total  | 2189    | 781    | 460 | 324      | 210      | 183    | 231  |
| Agriculture forestry and fishing                               | 917     | 227    | 213 | 174      | 100      | 89     | 114  |
| Mining and quarrying   | 4       | 4      | 0   | 0        | 0        | 0      | 0    |
| Manufacturing  | 739     | 222    | 132 | 123      | 83       | 79     | 100  |
| Electricity gas steam and air conditioning supply              | 15      | 9      | 1   | 0        | 1        | 0      | 4    |
| Water supply sewqarage waste management & remediation activity | 6       | 6      | 0   | 0        | 0        | 0      | 0    |
| Construction   | 32      | 30     | 0   | 0        | 1        | 0      | 1    |
| Trade  | 17      | 14     | 3   | 0        | 0        | 0      | 0    |
| Transportation and storage                                     | 13      | 12     | 0   | 0        | 1        | 0      | 0    |
| Accomodation and food service activities                       | 16      | 10     | 6   | 0        | 0        | 0      | 0    |
| Information and communication                                  | 8       | 7      | 0   | 0        | 1        | 0      | 0    |
| Financial and insurance activities                             | 9       | 9      | 0   | 0        | 0        | 0      | 0    |
| Real estate rental and leasing activities                      | 1       | 1      | 0   | 0        | 0        | 0      | 0    |
| Professional science and technical activities                  | 5       | 5      | 0   | 0        | 0        | 0      | 0    |
| Administrative and support services activities                 | 9       | 9      | 0   | 0        | 0        | 0      | 0    |
| Education  | 54      | 35     | 2   | 5        | 7        | 2      | 3    |
| Human health and social work                                   | 19      | 19     | 0   | 0        | 0        | 0      | 0    |
| Arts entertainment and recreation                              | 1       | 1      | 0   | 0        | 0        | 0      | 0    |
| Other service activities                                       | 24      | 24     | 0   | 0        | 0        | 0      | 0    |
| Public administration and defense compulsory social security   | 26      | 24     | 0   | 0        | 1        | 0      | 1    |
| Activities of household as employers                           | 51      | 41     | 0   | 1        | 7        | 0      | 2    |
| Extra-territorial organisation and bodies                      | 0       | 0      | 0   | 0        | 0        | 0      | 0    |
| Missing  | 223     | 72     | 103 | 21       | 8        | 13     | 6    |

|  |      |        | District   |       |              |           |
|--|------|--------|------------|-------|--------------|-----------|
|  |      | 'Eua   |            |       |              |           |
| Sector of Employment   | 'Eua | Motu'a | 'Eua Fo'ou | Niuas | Niuatoputapu | Niuafo'ou |
| Total  | 1334 | 926    | 408        | 674   | 400          | 274       |
| Agriculture forestry and fishing                               | 732  | 505    | 227        | 280   | 184          | 96        |
| Mining and quarrying   | 3    | 1      | 2          | 1     | 0            | 1         |
| Manufacturing  | 321  | 277    | 44         | 197   | 86           | 111       |
| Electricity gas steam and air conditioning supply              | 5    | 5      | 0          | 3     | 0            | 3         |
| Water supply sewqarage waste management & remediation activity | 8    | 5      | 3          | 0     | 0            | 0         |
| Construction   | 7    | 5      | 2          | 7     | 3            | 4         |
| Trade  | 10   | 4      | 6          | 1     | 1            | 0         |
| Transportation and storage                                     | 5    | 2      | 3          | 3     | 0            | 3         |
| Accomodation and food service activities                       | 10   | 8      | 2          | 4     | 4            | 0         |
| Information and communication                                  | 12   | 10     | 2          | 6     | 3            | 3         |
| Financial and insurance activities                             | 9    | 6      | 3          | 5     | 1            | 4         |
| Real estate rental and leasing activities                      | 0    | 0      | 0          | 0     | 0            | 0         |
| Professional science and technical activities                  | 21   | 3      | 18         | 12    | 2            | 10        |
| Administrative and support services activities                 | 6    | 5      | 1          | 2     | 1            | 1         |
| Education  | 54   | 34     | 20         | 49    | 31           | 18        |
| Human health and social work                                   | 11   | 5      | 6          | 9     | 8            | 1         |
| Arts entertainment and recreation                              | 0    | 0      | 0          | 1     | 1            | 0         |
| Other service activities                                       | 54   | 27     | 27         | 19    | 4            | 15        |
| Public administration and defense compulsory social security   | 19   | 10     | 9          | 11    | 8            | 3         |
| Activities of household as employers                           | 3    | 1      | 2          | 2     | 2            | 0         |
| Extra-territorial organisation and bodies                      | 0    | 0      | 0          | 0     | 0            | 0         |
| Missing  | 44   | 13     | 31         | 62    | 61           | 1         |

Table 28: Number of agricultural active household members by main agriculture activity - 2015

|               |       | Main Activity |         |           |             |          |                   |  |  |  |  |  |
|---------------|-------|---------------|---------|-----------|-------------|----------|-------------------|--|--|--|--|--|
| District      | Total | Farming       | Fishing | Livestock | Handicrafts | Forestry | None of the above |  |  |  |  |  |
| TONGA         | 53279 | 11356         | 853     | 6043      | 8438        | 39       | 26550             |  |  |  |  |  |
| Tongatapu     | 39320 | 7381          | 650     | 5561      | 4648        | 25       | 21055             |  |  |  |  |  |
| Kolofo'ou     | 9379  | 774           | 275     | 2225      | 804         | 16       | 5285              |  |  |  |  |  |
| Kolomotu'a    | 7695  | 1060          | 71      | 1053      | 887         | 1        | 4623              |  |  |  |  |  |
| Vaini         | 7404  | 1818          | 73      | 392       | 1000        | 5        | 4116              |  |  |  |  |  |
| Tatakamotonga | 4302  | 996           | 22      | 382       | 344         | 2        | 2556              |  |  |  |  |  |
| Lapaha        | 4207  | 894           | 150     | 820       | 765         | 0        | 1578              |  |  |  |  |  |
| Nukunuku      | 4178  | 1212          | 22      | 527       | 637         | 1        | 1779              |  |  |  |  |  |
| Kolovai       | 2155  | 627           | 37      | 162       | 211         | 0        | 1118              |  |  |  |  |  |
| Vava'u        | 7656  | 1949          | 124     | 343       | 1968        | 8        | 3264              |  |  |  |  |  |
| Neiafu        | 2788  | 287           | 34      | 204       | 382         | 7        | 1874              |  |  |  |  |  |
| Pangaimotu    | 680   | 199           | 15      | 31        | 214         | 0        | 221               |  |  |  |  |  |
| Hahake        | 1161  | 363           | 15      | 33        | 388         | 0        | 362               |  |  |  |  |  |
| Leimatu'a     | 1337  | 481           | 6       | 30        | 437         | 0        | 383               |  |  |  |  |  |
| Hihifo        | 1222  | 470           | 2       | 38        | 402         | 0        | 310               |  |  |  |  |  |
| Motu          | 468   | 149           | 52      | 7         | 145         | 1        | 114               |  |  |  |  |  |
| Ha'apai       | 3155  | 928           | 51      | 50        | 885         | 2        | 1239              |  |  |  |  |  |
| Pangai Hp     | 1249  | 269           | 21      | 25        | 286         | 2        | 646               |  |  |  |  |  |
| Foa           | 719   | 190           | 4       | 13        | 171         | 0        | 341               |  |  |  |  |  |
| Lulunga       | 362   | 165           | 7       | 4         | 125         | 0        | 61                |  |  |  |  |  |
| Mu'omu'a      | 282   | 101           | 12      | 1         | 108         | 0        | 60                |  |  |  |  |  |
| Ha'ano        | 247   | 83            | 3       | 3         | 82          | 0        | 76                |  |  |  |  |  |
| Uiha          | 296   | 120           | 4       | 4         | 113         | 0        | 55                |  |  |  |  |  |
| 'Eua          | 2247  | 783           | 21      | 87        | 632         | 0        | 724               |  |  |  |  |  |
| 'Eua Motu'a   | 1253  | 502           | 7       | 43        | 442         | 0        | 259               |  |  |  |  |  |
| 'Eua Fo'ou    | 994   | 281           | 14      | 44        | 190         | 0        | 465               |  |  |  |  |  |
| Niuas         | 901   | 315           | 7       | 2         | 305         | 4        | 268               |  |  |  |  |  |
| Niuatoputapu  | 540   | 168           | 7       | 0         | 173         | 4        | 188               |  |  |  |  |  |
| Niuafo'ou     | 361   | 147           | 0       | 2         | 132         | 0        | 80                |  |  |  |  |  |

Table 29: Number of agricultural active household members by activity in the holding - 2015

| Table 29. Number |       |          |            | •                 |               | ctivity of hold |          |            |              |         |                         |
|------------------|-------|----------|------------|-------------------|---------------|-----------------|----------|------------|--------------|---------|-------------------------|
| District         | Total | Planting | Harvesting | Livestock rearing | Fish catching | Fish processing | Forestry | Handicraft | Transporting | Seiling | None of<br>the<br>above |
| TONGA            | 82353 | 10858    | 1335       | <b>7246</b>       | 823           | 16              | 15       | 8761       | <b>78</b>    | 391     | 52830                   |
| Tongatapu        | 60537 | 6848     | 703        | 6549              | 642           | 11              | 7        | 4662       | 34           | 227     | 40854                   |
| Kolofo'ou        | 14073 | 681      | 139        | 2570              | 264           | 5               | 4        | 800        | 10           | 67      | 9533                    |
| Kolomotu'a       | 11469 | 971      | 76         | 1144              | 73            | 2               | 0        | 866        | 9            | 26      | 8302                    |
| Vaini            | 11564 | 1771     | 104        | 434               | 69            | 0               | 2        | 1018       | 1            | 43      | 8122                    |
| Tatakamotonga    | 6793  | 988      | 14         | 426               | 23            | 0               | 0        | 334        | 5            | 14      | 4989                    |
| Lapaha           | 6727  | 846      | 53         | 935               | 148           | 1               | 0        | 772        | 2            | 8       | 3962                    |
| Nukunuku         | 6519  | 1040     | 204        | 795               | 28            | 1               | 1        | 664        | 2            | 49      | 3735                    |
| Kolovai          | 3392  | 551      | 113        | 245               | 37            | 2               | 0        | 208        | 5            | 20      | 2211                    |
| Vava'u           | 11990 | 2220     | 244        | 490               | 111           | 3               | 6        | 2331       | 37           | 98      | 6450                    |
| Neiafu           | 4202  | 256      | 55         | 209               | 30            | 1               | 1        | 358        | 29           | 64      | 3199                    |
| Pangaimotu       | 1117  | 250      | 4          | 42                | 11            | 1               | 0        | 288        | 0            | 0       | 521                     |
| Hahake           | 1828  | 468      | 19         | 68                | 19            | 0               | 0        | 517        | 2            | 14      | 721                     |
| Leimatu'a        | 2202  | 572      | 35         | 57                | 6             | 0               | 0        | 532        | 3            | 13      | 984                     |
| Hihifo           | 1924  | 525      | 108        | 99                | 5             | 1               | 0        | 495        | 0            | 2       | 689                     |
| Motu             | 717   | 149      | 23         | 15                | 40            | 0               | 5        | 141        | 3            | 5       | 336                     |
| Ha'apai          | 4918  | 903      | 5          | 50                | 40            | 1               | 2        | 839        | 2            | 10      | 3066                    |
| Pangai Hp        | 1883  | 266      | 1          | 18                | 17            | 0               | 0        | 260        | 2            | 5       | 1314                    |
| Foa              | 1137  | 172      | 2          | 16                | 4             | 0               | 1        | 151        | 0            | 3       | 788                     |
| Lulunga          | 566   | 163      | 0          | 4                 | 7             | 0               | 0        | 128        | 0            | 0       | 264                     |
| Mu'omu'a         | 493   | 104      | 0          | 3                 | 5             | 1               | 0        | 111        | 0            | 1       | 268                     |
| Ha'ano           | 384   | 83       | 2          | 3                 | 3             | 0               | 0        | 77         | 0            | 1       | 215                     |
| Uiha             | 455   | 115      | 0          | 6                 | 4             | 0               | 1        | 112        | 0            | 0       | 217                     |
| 'Eua             | 3561  | 579      | 381        | 149               | 23            | 1               | 0        | 624        | 4            | 55      | 1745                    |
| 'Eua Motu'a      | 1991  | 483      | 160        | 64                | 7             | 1               | 0        | 449        | 0            | 12      | 815                     |
| 'Eua Fo'ou       | 1570  | 96       | 221        | 85                | 16            | 0               | 0        | 175        | 4            | 43      | 930                     |
| Niuas            | 1347  | 308      | 2          | 8                 | 7             | 0               | 0        | 305        | 1            | 1       | 715                     |
| Niuatoputapu     | 808   | 159      | 0          | 0                 | 7             | 0               | 0        | 166        | 1            | 1       | 474                     |
| Niuafo'ou        | 539   | 149      | 2          | 8                 | 0             | 0               | 0        | 139        | 0            | 0       | 241                     |

Table 30: Area in acres of top 10 perennial crops cultivated by location of households - 2015

|                 |       |          |         | Top Peren | nial Crops |        | -      |    |
|-----------------|-------|----------|---------|-----------|------------|--------|--------|----|
|                 |       | Paper    |         |           |            |        |        |    |
| Village         | Kava  | mulberry | Vanilla | Pineapple | Pandanus   | Papaya | Coffee | То |
| TONGA           | 1,257 | 757      | 632     | 454       | 77         | 28     | 18     | :  |
| Tongatapu       | 141   | 587      | 159     | 208       | 9          | 23     | 17     | (  |
| Kolofo'ou       | 6     | 1        | 2       | 6         | 0          | 2      | 1      | (  |
| Ma'ufanga       | 10    | 17       | 8       | 12        | 0          | 1      | 0      | (  |
| Nukunukumotu    | 2     | 1        | 0       | 0         | 0          | 0      | 0      | (  |
| Oneata Island   | 0     | 0        | 0       | 0         | 0          | 0      | 0      | (  |
| Popua           | 2     | 0        | 1       | 1         | 0          | 0      | 0      | (  |
| Tukutonga       | 0     | 0        | 0       | 0         | 0          | 0      | 0      | (  |
| Pangaimotu      | 0     | 0        | 1       | 0         | 0          | 0      | 0      | (  |
| Fafaa Island    | 0     | 0        | 0       | 0         | 0          | 0      | 0      | (  |
| Onevai Island   | 0     | 0        | 0       | 0         | 0          | 0      | 0      | (  |
| Ataa Island     | 0     | 0        | 0       | 0         | 0          | 0      | 0      | (  |
| Velitoa Hahake  | 0     | 0        | 0       | 0         | 0          | 0      | 0      | (  |
| Velitoa Hihifo  | 0     | 0        | 0       | 0         | 0          | 0      | 0      | (  |
| Kolomotu'a      | 3     | 5        | 3       | 9         | 1          | 7      | 0      | (  |
| Haveluloto      | 9     | 0        | 0       | 2         | 0          | 0      | 0      | (  |
| Tofoa           | 4     | 4        | 5       | 1         | 0          | 0      | 0      |    |
| Hofoa           | 1     | 2        | 2       | 1         | 0          | 0      | 0      | (  |
| Puke            | 1     | 1        | 4       | 3         | 0          | 0      | 0      | (  |
| Sia'atoutai     | 1     | 0        | 0       | 1         | 0          | 1      | 0      | (  |
| Vaini           | 8     | 5        | 0       | 34        | 0          | 7      | 7      | (  |
| Malapo          | 3     | 4        | 4       | 0         | 1          | 0      | 0      | (  |
| Longoteme       | 3     | 42       | 0       | 0         | 0          | 0      | 0      | (  |
| Folaha          | 0     | 7        | 6       | 5         | 0          | 0      | 0      | (  |
| Nukuhetulu      | 0     | 5        | 0       | 1         | 0          | 0      | 0      | (  |
| Veitongo        | 0     | 2        | 0       | 7         | 4          | 0      | 8      | (  |
| Ha'ateiho       | 2     | 4        | 1       | 5         | 1          | 0      | 0      | (  |
| Pea             | 14    | 8        | 4       | 25        | 0          | 0      | 2      | (  |
| Tokomololo      | 0     | 0        | 0       | 2         | 0          | 0      | 0      | (  |
| Tatakamotonga   | 0     | 11       | 2       | 4         | 0          | 0      | 0      | (  |
| Holonga         | 2     | 17       | 0       | 1         | 0          | 0      | 0      | (  |
| Pelehake        | 1     | 23       | 1       | 4         | 0          | 0      | 0      | (  |
| Fua'amotu       | 3     | 22       | 3       | 11        | 0          | 0      | 0      |    |
| Nakolo          | 0     | 17       | 0       | 5         | 1          | 0      | 0      | (  |
| Ha'asini/Hamula | 0     | 34       | 6       | 13        | 0          | 0      | 0      | (  |
| Lavengatonga    | 1     | 37       | 7       | 1         | 0          | 0      | 0      |    |
| Haveluliku      | 0     | 0        | 3       | 1         | 0          | 0      | 0      |    |
| Fatumu          | 0     | 13       | 4       | 0         | 0          | 0      | 0      |    |
| Lapaha          | 1     | 103      | 4       | 10        | 0          | 1      | 0      |    |
| Talasiu         | 0     | 11       | 0       | 0         | 0          | 0      | 0      |    |
| Hoi             | 0     | 24       | 4       | 5         | 0          | 0      | 0      | Ì  |
| Nukuleka        | 4     | 1        | 11      | 0         | 0          | 0      | 0      | ·  |

|               | Top Perennial Crops |          |         |           |          |        |        |    |  |
|---------------|---------------------|----------|---------|-----------|----------|--------|--------|----|--|
|               |                     | Paper    |         |           |          |        |        |    |  |
| Village       | Kava                | mulberry | Vanilla | Pineapple | Pandanus | Papaya | Coffee | То |  |
| Makaunga      | 1                   | 4        | 2       | 0         | 0        | 0      | 0      | 0  |  |
| Talafo'ou     | 0                   | 2        | 2       | 1         | 0        | 0      | 0      | 0  |  |
| Manuka        | 2                   | 1        | 1       | 0         | 0        | 0      | 0      | 0  |  |
| Navutoka      | 7                   | 23       | 10      | 2         | 0        | 0      | 0      | 0  |  |
| Kolonga       | 6                   | 16       | 25      | 1         | 0        | 0      | 0      | 0  |  |
| Afa           | 0                   | 20       | 3       | 0         | 0        | 0      | 0      | 0  |  |
| Niutoa        | 0                   | 42       | 7       | 1         | 0        | 0      | 0      | 0  |  |
| Eueiki        | 0                   | 7        | 0       | 0         | 0        | 0      | 0      | 0  |  |
| Fukave        | 0                   | 0        | 0       | 0         | 0        | 0      | 0      | 0  |  |
| Nukunuku      | 13                  | 3        | 6       | 10        | 0        | 1      | 0      | 0  |  |
| Matahau       | 1                   | 2        | 0       | 0         | 0        | 0      | 0      | 0  |  |
| Matafonua     | 19                  | 4        | 1       | 2         | 0        | 0      | 0      | 0  |  |
| Fatai         | 2                   | 0        | 0       | 0         | 0        | 0      | 0      | 0  |  |
| Lakepa        | 3                   | 2        | 0       | 0         | 0        | 0      | 0      | 0  |  |
| Vaotu'u       | 3                   | 1        | 1       | 1         | 0        | 0      | 0      | 0  |  |
| Utulau        | 0                   | 6        | 1       | 1         | 0        | 4      | 0      | 0  |  |
| Ha'alalo      | 0                   | 8        | 0       | 0         | 0        | 0      | 0      | 0  |  |
| Ha'akame      | 1                   | 0        | 2       | 3         | 0        | 0      | 0      | 0  |  |
| Houma         | 1                   | 2        | 4       | 1         | 1        | 0      | 0      | 0  |  |
| Kolovai       | 0                   | 15       | 0       | 0         | 0        | 0      | 0      | 0  |  |
| Te'ekiu       | 1                   | 0        | 2       | 16        | 0        | 0      | 0      | 0  |  |
| Masilamea     | 0                   | 0        | 0       | 1         | 0        | 0      | 0      | 0  |  |
| Fahefa        | 1                   | 0        | 1       | 1         | 0        | 0      | 0      | 0  |  |
| Ha'utu        | 0                   | 0        | 2       | 1         | 0        | 0      | 0      | 0  |  |
| Kala'au       | 0                   | 0        | 0       | 1         | 0        | 0      | 0      | 0  |  |
| Fo'ui         | 2                   | 0        | 6       | 1         | 0        | 0      | 0      | 0  |  |
| Ha'avakatolo  | 0                   | 0        | 0       | 0         | 0        | 0      | 0      | 0  |  |
| Ahau          | 1                   | 6        | 0       | 0         | 1        | 0      | 0      | 0  |  |
| Kanokupolu    | 0                   | 1        | 2       | 0         | 0        | 0      | 0      | 0  |  |
| Ha'atafu      | 1                   | 3        | 0       | 0         | 0        | 0      | 0      | 0  |  |
| Atataa        | 1                   | 0        | 0       | 1         | 0        | 0      | 0      | 0  |  |
| VAVAU         | 805                 | 5        | 341     | 226       | 8        | 0      | 1      | 0  |  |
| Neiafu        | 70                  | 1        | 29      | 20        | 0        | 0      | 0      | 0  |  |
| Makave        | 11                  | 1        | 2       | 2         | 0        | 0      | 0      | 0  |  |
| Toula         | 4                   | 0        | 3       | 4         | 0        | 0      | 0      | 0  |  |
| Utui          | 1                   | 0        | 0       | 1         | 0        | 0      | 0      | 0  |  |
| Ofu island    | 0                   | 0        | 0       | 1         | 0        | 0      | 0      | 0  |  |
| Okoa          | 7                   | 0        | 2       | 1         | 0        | 0      | 0      | 0  |  |
| ua Island     | 0                   | 0        | 1       | 0         | 0        | 0      | 0      | 0  |  |
| Kenutu Island | 0                   | 0        | 0       | 0         | 0        | 0      | 0      | 0  |  |
| Pangaimotu    | 2                   | 0        | 9       | 9         | 0        | 0      | 0      | 0  |  |
| Utulei        | 0                   | 0        | 0       | 0         | 0        | 0      | 0      | 0  |  |
| Nga'unoho     | 0                   | 0        | 3       | 1         | 0        | 0      | 0      | 0  |  |

|                  | Top Perennial Crops |          |         |           |          |        |        |    |  |
|------------------|---------------------|----------|---------|-----------|----------|--------|--------|----|--|
|                  |                     | Paper    |         |           |          |        |        |    |  |
| Village          | Kava                | mulberry | Vanilla | Pineapple | Pandanus | Papaya | Coffee | То |  |
| Utungake         | 1                   | 0        | 8       | 4         | 0        | 0      | 0      | 0  |  |
| Tapana Island    | 0                   | 0        | 0       | 0         | 0        | 0      | 0      | 0  |  |
| Ha'alaufuli      | 4                   | 0        | 9       | 7         | 0        | 0      | 0      | 0  |  |
| Ha'akio          | 4                   | 0        | 1       | 4         | 0        | 0      | 0      | 0  |  |
| Houma            | 4                   | 1        | 4       | 0         | 0        | 0      | 0      | 0  |  |
| Mangia           | 7                   | 0        | 0       | 1         | 0        | 0      | 0      | 0  |  |
| Ta'anea          | 13                  | 0        | 0       | 1         | 0        | 0      | 0      | 0  |  |
| Tu'anekivale     | 1                   | 0        | 2       | 0         | 0        | 0      | 0      | 0  |  |
| Koloa            | 12                  | 0        | 1       | 3         | 0        | 0      | 0      | 0  |  |
| Holeva           | 1                   | 0        | 5       | 3         | 0        | 0      | 0      | 0  |  |
| Leimatu'a        | 179                 | 0        | 57      | 31        | 0        | 0      | 0      | 0  |  |
| Holonga          | 12                  | 0        | 3       | 6         | 0        | 0      | 0      | 0  |  |
| Feletoa          | 21                  | 0        | 8       | 5         | 0        | 0      | 0      | 0  |  |
| Mataika          | 66                  | 0        | 8       | 13        | 0        | 0      | 0      | 0  |  |
| Longomapu        | 104                 | 1        | 48      | 18        | 5        | 0      | 0      | 0  |  |
| Taoa             | 99                  | 0        | 18      | 15        | 0        | 0      | 0      | 0  |  |
| Tefisi           | 73                  | 1        | 36      | 53        | 1        | 0      | 0      | 0  |  |
| Vaimalo          | 25                  | 0        | 4       | 3         | 0        | 0      | 0      | 0  |  |
| Tu'anuku         | 61                  | 0        | 49      | 3         | 2        | 0      | 0      | 0  |  |
| Кара             | 1                   | 0        | 0       | 4         | 0        | 0      | 0      | 0  |  |
| Falevai          | 17                  | 0        | 3       | 1         | 0        | 0      | 0      | 0  |  |
| Otea             | 3                   | 1        | 2       | 8         | 0        | 0      | 0      | 0  |  |
| Lape Island      | 0                   | 0        | 0       | 0         | 0        | 0      | 0      | 0  |  |
| Matamaka         | 1                   | 0        | 2       | 2         | 0        | 0      | 0      | 0  |  |
| Nuapapu          | 2                   | 0        | 12      | 4         | 0        | 0      | 0      | 0  |  |
| Ovaka Island     | 0                   | 0        | 0       | 0         | 0        | 0      | 0      | 0  |  |
| Taunga Island    | 0                   | 0        | 0       | 0         | 0        | 0      | 0      | 0  |  |
| Hunga            | 2                   | 1        | 14      | 2         | 0        | 0      | 1      | 0  |  |
| Foeata Island    | 0                   | 0        | 0       | 0         | 0        | 0      | 0      | 0  |  |
| Vaka'eitu Island | 0                   | 0        | 0       | 0         | 0        | 0      | 0      | 0  |  |
| Mounu Island     | 0                   | 0        | 0       | 0         | 0        | 0      | 0      | 0  |  |
| eiki Island      | 0                   | 0        | 0       | 0         | 0        | 0      | 0      | 0  |  |
| Mala Island      | 0                   | 0        | 0       | 0         | 0        | 0      | 0      | 0  |  |
| Fofoa Island     | 0                   | 0        | 0       | 0         | 0        | 0      | 0      | 0  |  |
| HA'APAI          | 7                   | 92       | 6       | 7         | 23       | 4      | 0      | 2  |  |
| Pangai           | 0                   | 7        | 0       | 0         | 0        | 0      | 0      | 0  |  |
| Hihifo           | 0                   | 0        | 1       | 0         | 0        | 0      | 0      | 1  |  |
| Holopeka         | 0                   | 0        | 0       | 0         | 0        | 0      | 0      | 0  |  |
| Koulo            | 0                   | 3        | 0       | 0         | 0        | 0      | 0      | 0  |  |
| Fangale'ounga    | 0                   | 0        | 0       | 0         | 2        | 0      | 0      | 0  |  |
| Fotua            | 0                   | 15       | 0       | 1         | 0        | 1      | 0      | 0  |  |
| Lotofoa          | 0                   | 26       | 3       | 1         | 3        | 0      | 0      | 0  |  |
| Faleloa          | 0                   | 16       | 0       | 1         | 4        | 1      | 0      | 0  |  |

|                  | Top Perennial Crops |          |         |           |          |        |        |    |  |
|------------------|---------------------|----------|---------|-----------|----------|--------|--------|----|--|
|                  |                     | Paper    |         |           |          |        |        |    |  |
| Village          | Kava                | mulberry | Vanilla | Pineapple | Pandanus | Papaya | Coffee | То |  |
| Ha'afakahenga    | 0                   | 13       | 0       | 0         | 0        | 0      | 0      | 0  |  |
| Ha'ateiho Si'i   | 0                   | 10       | 0       | 0         | 0        | 2      | 0      | 0  |  |
| Ha'afeva Island  | 1                   | 0        | 0       | 1         | 0        | 0      | 0      | 0  |  |
| Tungua Island    | 0                   | 0        | 0       | 0         | 1        | 0      | 0      | 0  |  |
| Fotuha'a Island  | 0                   | 0        | 0       | 1         | 0        | 0      | 0      | 0  |  |
| O'ua Island      | 0                   | 2        | 0       | 1         | 0        | 0      | 0      | 0  |  |
| Matuku Island    | 0                   | 0        | 0       | 0         | 1        | 1      | 0      | 0  |  |
| Kotu Island      | 5                   | 0        | 0       | 0         | 0        | 0      | 0      | 0  |  |
| Nomuka Island    | 0                   | 0        | 1       | 2         | 8        | 0      | 0      | 0  |  |
| Mango Island     | 0                   | 0        | 2       | 0         | 1        | 0      | 0      | 0  |  |
| Fonoifua Island  | 0                   | 0        | 0       | 0         | 2        | 0      | 0      | 0  |  |
| Nomukeiki Island | 0                   | 0        | 0       | 0         | 0        | 0      | 0      | 0  |  |
| Fakakai          | 0                   | 0        | 0       | 0         | 2        | 0      | 0      | 1  |  |
| Pukotala         | 0                   | 0        | 0       | 0         | 0        | 0      | 0      | 0  |  |
| Ha'ano           | 0                   | 0        | 0       | 0         | 0        | 0      | 0      | 0  |  |
| Muitoa           | 0                   | 0        | 0       | 0         | 0        | 0      | 0      | 0  |  |
| Mo'unga'one Isla | 0                   | 0        | 0       | 1         | 0        | 0      | 0      | 0  |  |
| Uiha             | 1                   | 0        | 1       | 0         | 0        | 0      | 0      | 0  |  |
| Felemea          | 0                   | 0        | 0       | 0         | 0        | 0      | 0      | 0  |  |
| Lofanga Island   | 0                   | 0        | 0       | 0         | 0        | 0      | 0      | 0  |  |
| Tofua Island     | 0                   | 0        | 0       | 0         | 0        | 0      | 0      | 0  |  |
| EUA              | 249                 | 73       | 104     | 9         | 1        | 0      | 0      | 1  |  |
| Ohonua           | 75                  | 39       | 17      | 1         | 0        | 0      | 0      | 0  |  |
| Tufuvai          | 10                  | 4        | 0       | 0         | 0        | 0      | 0      | 0  |  |
| Pangai           | 2                   | 0        | 0       | 0         | 0        | 0      | 0      | 0  |  |
| Houma            | 12                  | 12       | 3       | 1         | 1        | 0      | 0      | 0  |  |
| H'aatu'a         | 7                   | 1        | 5       | 0         | 0        | 0      | 0      | 0  |  |
| Ta'anga          | 0                   | 0        | 0       | 0         | 0        | 0      | 0      | 0  |  |
| Angaha           | 8                   | 3        | 1       | 0         | 0        | 0      | 0      | 0  |  |
| Futu             | 7                   | 3        | 3       | 2         | 0        | 0      | 0      | 0  |  |
| Esia             | 41                  | 6        | 15      | 0         | 0        | 0      | 0      | 0  |  |
| Sapa'ata         | 24                  | 0        | 19      | 5         | 0        | 0      | 0      | 0  |  |
| Fata'ulua        | 20                  | 1        | 19      | 1         | 0        | 0      | 0      | 0  |  |
| Mu'a             | 11                  | 0        | 2       | 0         | 0        | 0      | 0      | 0  |  |
| Tongamama'o      | 8                   | 0        | 4       | 0         | 0        | 0      | 0      | 0  |  |
| Petani           | 11                  | 0        | 4       | 1         | 0        | 0      | 0      | 0  |  |
| Mata'aho         | 13                  | 6        | 13      | 0         | 0        | 0      | 0      | 0  |  |
| NIUAS            | 55                  | 2        | 22      | 3         | 37       | 0      | 0      | 0  |  |
| Hihfo            | 4                   | 0        | 0       | 0         | 9        | 0      | 0      | 0  |  |
| Vaipoa           | 1                   | 1        | 0       | 2         | 15       | 0      | 0      | 0  |  |
| Falehau          | 0                   | 1        | 0       | 0         | 9        | 0      | 0      | 0  |  |
| Tafahi Island    | 10                  | 0        | 0       | 0         | 0        | 0      | 0      | 0  |  |
| Esia             | 8                   | 0        | 7       | 1         | 2        | 0      | 0      | 0  |  |

|             | Top Perennial Crops |                   |         |           |          |        |        |    |  |  |  |  |  |
|-------------|---------------------|-------------------|---------|-----------|----------|--------|--------|----|--|--|--|--|--|
| Village     | Kava                | Paper<br>mulberry | Vanilla | Pineapple | Pandanus | Papaya | Coffee | То |  |  |  |  |  |
| Kolofo'ou   | 7                   | 0                 | 3       | 0         | 1        | 0      | 0      | 0  |  |  |  |  |  |
| Sapa'ata    | 12                  | 0                 | 3       | 0         | 2        | 0      | 0      | 0  |  |  |  |  |  |
| Fata'ulua   | 2                   | 0                 | 4       | 0         | 0        | 0      | 0      | 0  |  |  |  |  |  |
| Mata'aho    | 5                   | 0                 | 3       | 0         | 0        | 0      | 0      | 0  |  |  |  |  |  |
| Mu'a        | 2                   | 0                 | 1       | 0         | 0        | 0      | 0      | 0  |  |  |  |  |  |
| Tongamama'o | 2                   | 0                 | 0       | 0         | 0        | 0      | 0      | 0  |  |  |  |  |  |
| Petani      | 5                   | 0                 | 2       | 0         | 0        | 0      | 0      | 0  |  |  |  |  |  |

Table 31: Area in acres of common crops cultivated by method of planting - 2015

|                       |        | •              | _          |         | _      | Division        |         |         |       |                 |         |         |
|-----------------------|--------|----------------|------------|---------|--------|-----------------|---------|---------|-------|-----------------|---------|---------|
|                       |        | Tota           |            |         |        | Tongata         | pu      |         |       | Vava'           | u       |         |
|                       | M      | lethod of plan | ting (Acre | es)     | Me     | ethod of planti | ing (Ac | res)    | M     | lethod of plant | ting (A | cres)   |
| Common crop           | Total  | Compact        | Line       | Scatter | Total  | Compact         | Line    | Scatter | Total | Compact         | Line    | Scatter |
| Total                 | 27,168 | 24,858         | 2,034      | 276     | 19,252 | 19,108          | 123     | 21      | 3,772 | 2,937           | 811     | 23      |
| Pineapple (Faina)     | 454    | 405            | 46         | 3       | 208    | 207             | 1       | 0       | 226   | 185             | 41      | 0       |
| Plantain (Hopa)       | 492    | 324            | 151        | 17      | 144    | 127             | 14      | 2       | 66    | 35              | 28      | 3       |
| Giant Taro (Kape)     | 616    | 486            | 121        | 9       | 159    | 152             | 6       | 1       | 272   | 210             | 59      | 3       |
| Sweet potato          |        |                |            |         |        |                 |         |         |       |                 |         |         |
| (Kumala)              | 1,901  | 1,736          | 150        | 15      | 1,408  | 1,406           | 2       | 0       | 154   | 114             | 39      | 1       |
| Cassava (Manioke)     | 10,207 | 9,667          | 511        | 29      | 8,160  | 8,126           | 31      | 3       | 800   | 556             | 240     | 4       |
| Watermelon (Meleni)   | 416    | 394            | 21         | 0       | 348    | 348             | 0       | 0       | 42    | 33              | 9       | 0       |
| Cooking banana (Pata) | 124    | 80             | 32         | 12      | 19     | 14              | 5       | 0       | 10    | 8               | 2       | 0       |
| Banana (Siaine)       | 282    | 173            | 87         | 22      | 131    | 104             | 21      | 7       | 38    | 19              | 15      | 4       |
| Yautia (Talo Futuna)  | 2,565  | 2,389          | 152        | 24      | 1,956  | 1,948           | 7       | 1       | 248   | 208             | 38      | 2       |
| Swam taro (Talo       |        |                |            |         |        |                 |         |         |       |                 |         |         |
| Tonga)                | 1,627  | 1,465          | 142        | 20      | 1,216  | 1,201           | 13      | 2       | 130   | 103             | 27      | 0       |
| Corn (Koane)          | 37     | 32             | 5          | 0       | 12     | 12              | 0       | 0       | 6     | 5               | 1       | 0       |
| Pele                  | 38     | 36             | 2          | 0       | 27     | 27              | 0       | 0       | 2     | 2               | 0       | 0       |
| Tomato                | 111    | 98             | 13         | 1       | 79     | 79              | 1       | 0       | 24    | 15              | 8       | 1       |
| Paper mullberry       |        |                |            |         |        |                 |         |         |       |                 |         |         |
| (Hiapo)               | 757    | 695            | 41         | 21      | 587    | 575             | 7       | 4       | 5     | 2               | 2       | 0       |
| Kava                  | 1,257  | 994            | 206        | 58      | 141    | 140             | 1       | 1       | 805   | 684             | 120     | 1       |
| Pandanus (Louakau)    | 77     | 62             | 6          | 9       | 9      | 8               | 1       | 0       | 8     | 8               | 0       | 0       |
| Vanilla               | 632    | 522            | 89         | 21      | 159    | 159             | 0       | 0       | 341   | 281             | 57      | 2       |
| Peanut (Pinati)       | 259    | 250            | 8          | 1       | 239    | 239             | 0       | 0       | 10    | 7               | 3       | 0       |
| Yam (Ufi)             | 5,315  | 5,050          | 252        | 13      | 4,248  | 4,236           | 12      | 0       | 585   | 462             | 121     | 3       |

|   |       | Division          |           |         |       |                            |      |         |       |                            |      |         |  |
|---|-------|-------------------|-----------|---------|-------|----------------------------|------|---------|-------|----------------------------|------|---------|--|
|   |       | Ha'a <sub>l</sub> | pai       |         |       | Eua                        | Э    |         |       | Niu                        | as   |         |  |
|   | N     | Nethod of pla     | nting (Ad | cres)   | N     | Method of planting (Acres) |      |         |       | Method of planting (Acres) |      |         |  |
| Common crop                             | Total | Compact           | Line      | Scatter | Total | Compact                    | Line | Scatter | Total | Compact                    | Line | Scatter |  |
| Total                                   | 1,795 | 1,411             | 357       | 27      | 1,587 | 761                        | 649  | 177     | 762   | 641                        | 93   | 28      |  |
| Pineapple (Faina)                       | 7     | 6                 | 2         | 0       | 9     | 7                          | 2    | 1       | 3     | 1                          | 0    | 2       |  |
| Plantain (Hopa)                         | 101   | 56                | 42        | 3       | 92    | 30                         | 55   | 7       | 89    | 75                         | 12   | 2       |  |
| Giant Taro (Kape)<br>Sweet potato       | 44    | 33                | 9         | 1       | 52    | 23                         | 27   | 2       | 89    | 68                         | 20   | 2       |  |
| (Kumala)                                | 127   | 92                | 34        | 1       | 166   | 80                         | 74   | 12      | 46    | 43                         | 1    | 1       |  |
| Cassava (Manioke)                       | 815   | 708               | 104       | 3       | 291   | 152                        | 122  | 17      | 142   | 125                        | 14   | 2       |  |
| Watermelon (Meleni)                     | 7     | 6                 | 1         | 0       | 17    | 6                          | 11   | 0       | 2     | 1                          | 1    | 0       |  |
| Cooking banana (Pata)                   | 61    | 30                | 21        | 10      | 2     | 0                          | 2    | 1       | 30    | 27                         | 1    | 2       |  |
| Banana (Siaine)                         | 76    | 42                | 29        | 5       | 34    | 7                          | 20   | 7       | 3     | 1                          | 2    | 0       |  |
| Yautia (Talo Futuna)<br>Swam taro (Talo | 136   | 101               | 35        | 1       | 161   | 80                         | 63   | 18      | 65    | 53                         | 9    | 3       |  |
| Tonga)                                  | 70    | 47                | 20        | 2       | 155   | 68                         | 74   | 14      | 56    | 46                         | 8    | 2       |  |
| Corn (Koane)                            | 11    | 8                 | 3         | 0       | 7     | 6                          | 1    | 0       | 0     | 0                          | 0    | 0       |  |
| Pele                                    | 7     | 5                 | 2         | 0       | 2     | 2                          | 0    | 0       | 0     | 0                          | 0    | 0       |  |
| Tomato<br>Paper mullberry               | 7     | 3                 | 4         | 0       | 1     | 1                          | 0    | 0       | 1     | 0                          | 1    | 0       |  |
| (Hiapo)                                 | 92    | 82                | 10        | 0       | 73    | 36                         | 21   | 16      | 2     | 1                          | 0    | 1       |  |
| Kava                                    | 7     | 2                 | 5         | 0       | 249   | 114                        | 79   | 56      | 55    | 54                         | 2    | 0       |  |
| Pandanus (Louakau)                      | 23    | 19                | 4         | 0       | 1     | 0                          | 0    | 1       | 37    | 28                         | 0    | 8       |  |
| Vanilla                                 | 6     | 3                 | 3         | 0       | 104   | 62                         | 24   | 19      | 22    | 17                         | 5    | 0       |  |
| Peanut (Pinati)                         | 2     | 2                 | 1         | 0       | 8     | 2                          | 5    | 1       | 1     | 1                          | 0    | 0       |  |
| Yam (Ufi)                               | 197   | 167               | 30        | 0       | 163   | 84                         | 71   | 9       | 121   | 101                        | 18   | 2       |  |

Table 32: Number of plants and area in acres of cultivated crops by method of planting - 2015

|                      |            | Method of planting |           |         |        |         |       |         |  |  |  |  |  |
|----------------------|------------|--------------------|-----------|---------|--------|---------|-------|---------|--|--|--|--|--|
|                      |            | Number o           | of plants |         |        | Area -a | acres |         |  |  |  |  |  |
| Crop name            | Total      | Compact            | Line      | Scatter | Total  | Compact | Line  | Scatter |  |  |  |  |  |
| Total                | 84,206,524 | 80,165,767         | 3,585,148 | 455,609 | 27,610 | 25,255  | 2,055 | 279     |  |  |  |  |  |
| CROPS                | 71,071,116 | 67,794,233         | 2,989,195 | 287,688 | 24,077 | 22,227  | 1,667 | 164     |  |  |  |  |  |
| Angoango             | 14,223     | 14,223             | -         | -       | 4      | 4       | -     | -       |  |  |  |  |  |
| Pineapple            | 1,364,660  | 1,269,632          | 89,674    | 5,354   | 454    | 405     | 46    | 3       |  |  |  |  |  |
| Pumpkin              | 46,935     | 46,935             | -         | -       | 31     | 31      | -     | -       |  |  |  |  |  |
| Plantain             | 401,965    | 293,738            | 98,498    | 9,729   | 492    | 324     | 151   | 17      |  |  |  |  |  |
| Giant Taro           | 1,342,686  | 1,177,391          | 156,530   | 8,765   | 616    | 486     | 121   | 9       |  |  |  |  |  |
| Sweet potato         | 4,038,347  | 3,749,146          | 262,640   | 26,561  | 1,901  | 1,733   | 150   | 15      |  |  |  |  |  |
| Cassava              | 35,331,938 | 34,130,642         | 1,137,366 | 63,930  | 10,207 | 9,661   | 511   | 29      |  |  |  |  |  |
| Yam                  | 12,397,581 | 11,977,000         | 381,406   | 39,175  | 5,315  | 5,045   | 252   | 13      |  |  |  |  |  |
| Breadfruit           | 7,671      | 7,293              | 342       | 36      | 6      | 5       | 1     | -       |  |  |  |  |  |
| Watermelon           | 719,981    | 697,301            | 22,625    | 55      | 416    | 394     | 21    | -       |  |  |  |  |  |
| Lady's finger        | 150        | 150                | -         | -       | -      | -       | -     | -       |  |  |  |  |  |
| Coconut              | 285        | -                  | 185       | 100     | -      | -       | -     | -       |  |  |  |  |  |
| Granadilla           | 7,846      | 4,123              | 3,723     | -       | 19     | 18      | 1     | -       |  |  |  |  |  |
| Cooking banana       | 60,716     | 42,788             | 13,990    | 3,938   | 124    | 80      | 32    | 12      |  |  |  |  |  |
| Irish potato         | 32,554     | 32,354             | 200       | -       | 3      | 3       | -     | -       |  |  |  |  |  |
| Banana               | 227,904    | 166,701            | 50,890    | 10,313  | 282    | 173     | 87    | 22      |  |  |  |  |  |
| Yautia               | 8,897,658  | 8,444,553          | 381,725   | 71,380  | 2,565  | 2,387   | 152   | 24      |  |  |  |  |  |
| Swam taro            | 6,138,871  | 5,701,468          | 389,051   | 48,352  | 1,627  | 1,464   | 142   | 20      |  |  |  |  |  |
| Golden passion fruit | 39,145     | 38,795             | 350       | -       | 15     | 14      | -     | -       |  |  |  |  |  |
| VEGETABLES           | 3,563,521  | 3,512,140          | 41,652    | 9,729   | 320    | 295     | 22    | 3       |  |  |  |  |  |
| Broccoli             | 2,510      | 2,510              | -         | -       | -      | -       | -     | -       |  |  |  |  |  |
| Cauli flower         | 3,510      | 3,510              | -         | -       | -      | -       | -     | -       |  |  |  |  |  |
| Carrot               | 538,070    | 537,570            | 500       | -       | 17     | 17      | -     | -       |  |  |  |  |  |
| Head cabbages        | 349,094    | 348,714            | 380       | -       | 22     | 22      | -     | -       |  |  |  |  |  |
| Chinese cabbage      | 347,693    | 347,693            | -         | -       | 18     | 18      | -     | -       |  |  |  |  |  |
| Cucumber             | 124,433    | 121,348            | 2,085     | 1,000   | 13     | 13      | -     | -       |  |  |  |  |  |

|                        |           | Method of planting |         |         |       |         |      |         |  |  |  |  |  |
|------------------------|-----------|--------------------|---------|---------|-------|---------|------|---------|--|--|--|--|--|
|                        |           | Number of          | plants  |         |       | Area -a | cres |         |  |  |  |  |  |
| Crop name              | Total     | Compact            | Line    | Scatter | Total | Compact | Line | Scatter |  |  |  |  |  |
| Corn                   | 384,312   | 373,187            | 9,425   | 1,700   | 37    | 32      | 5    | -       |  |  |  |  |  |
| Radish                 | 27,250    | 26,500             | -       | 750     | 2     | 1       | -    | 1       |  |  |  |  |  |
| Lettish                | 292,537   | 291,477            | 60      | 1,000   | 13    | 13      | -    | -       |  |  |  |  |  |
| Okra                   | 21,000    | 21,000             | -       | -       | -     | -       | -    | -       |  |  |  |  |  |
| Onion                  | 207,301   | 204,901            | 100     | 2,300   | 4     | 3       | 1    | 1       |  |  |  |  |  |
| Egg plant              | 3,179     | 3,179              | -       | -       | 1     | 1       | -    | -       |  |  |  |  |  |
| Pele                   | 206,689   | 202,079            | 2,862   | 1,748   | 38    | 36      | 2    | -       |  |  |  |  |  |
| Bean                   | 164,302   | 164,302            | -       | -       | 13    | 13      | -    | -       |  |  |  |  |  |
| Capsicum               | 248,865   | 248,535            | 330     | -       | 24    | 24      | -    | -       |  |  |  |  |  |
| Hot Chilli             | 30,160    | 25,174             | 4,986   | -       | 3     | 2       | 2    | -       |  |  |  |  |  |
| Tomato                 | 612,616   | 590,461            | 20,924  | 1,231   | 111   | 98      | 13   | 1       |  |  |  |  |  |
| CASH CROP              | 9,384,882 | 8,711,977          | 515,543 | 157,362 | 3,105 | 2,638   | 352  | 110     |  |  |  |  |  |
| Squash                 | 94,273    | 94,190             | 83      | -       | 84    | 83      | 1    | -       |  |  |  |  |  |
| Paper mulberry         | 2,451,684 | 2,274,029          | 111,585 | 66,070  | 757   | 695     | 41   | 21      |  |  |  |  |  |
| Kava                   | 1,785,745 | 1,449,264          | 268,216 | 68,265  | 1,257 | 994     | 206  | 58      |  |  |  |  |  |
| Lou'akau               | 55,422    | 39,277             | 5,029   | 11,116  | 77    | 58      | 6    | 9       |  |  |  |  |  |
| Vanilla                | 553,630   | 452,035            | 89,984  | 11,611  | 632   | 522     | 89   | 21      |  |  |  |  |  |
| Peanut                 | 4,359,091 | 4,321,670          | 37,121  | 300     | 259   | 250     | 8    | 1       |  |  |  |  |  |
| Tobacco plant          | 85,037    | 81,512             | 3,525   | -       | 37    | 36      | 2    | -       |  |  |  |  |  |
| FRUIT TREES            | 59,062    | 53,768             | 4,674   | 620     | 59    | 51      | 8    | -       |  |  |  |  |  |
| Avocado                | 20        | 20                 | -       | -       | -     | -       | -    | -       |  |  |  |  |  |
| Custard apple Sweetsop | 90        | 60                 | -       | 30      | -     | -       | -    | -       |  |  |  |  |  |
| Rose apple             | 13,453    | 13,453             | -       | -       | 4     | 4       | -    | -       |  |  |  |  |  |
| Coffee                 | 13,618    | 13,618             | -       | -       | 18    | 18      | -    | -       |  |  |  |  |  |
| Guava                  | 4,137     | 2,482              | 1,655   | -       | 7     | 2       | 5    | -       |  |  |  |  |  |
| Papaya                 | 24,180    | 21,789             | 1,801   | 590     | 28    | 26      | 2    | -       |  |  |  |  |  |
| Lopa                   | 100       | -                  | 100     | -       | -     | -       | -    | -       |  |  |  |  |  |
| Mango                  | 1,301     | 1,301              | -       | -       | 2     | 2       | -    | -       |  |  |  |  |  |
| Breadfruit tree        | 668       | -                  | 668     | -       | 1     | -       | 1    | -       |  |  |  |  |  |
| Orange                 | 1,045     | 1,045              | -       | -       | 1     | 1       | -    | -       |  |  |  |  |  |
| Pacific litchi         | 450       | -                  | 450     | -       | 1     | -       | 1    | -       |  |  |  |  |  |

|                   |        |           | Meth   | nod of planting |       |         |       |         |
|-------------------|--------|-----------|--------|-----------------|-------|---------|-------|---------|
|                   |        | Number of | plants |                 |       | Area -a | acres |         |
| Crop name         | Total  | Compact   | Line   | Scatter         | Total | Compact | Line  | Scatter |
| ORNAMENTAL PLANTS | 53,944 | 29,510    | 24,414 | 20              | 12    | 10      | 1     | 1       |
| Sandalwood        | 7,702  | 7,682     | -      | 20              | 8     | 7       | -     | 1       |
| Vanda orchid-Amy  | 4,005  | 4,005     | -      | -               | 1     | 1       | -     | -       |
| Butterfly palm    | 3,723  | 3,723     | -      | -               | 1     | 1       | -     | -       |
| Ginger            | 38,514 | 14,100    | 24,414 | -               | 2     | 1       | 1     | -       |
| OTHER TREES       | 73,999 | 64,139    | 9,670  | 190             | 40    | 34      | 5     | 1       |
| Akataha hina      | 2,358  | 2,358     | -      | -               | 2     | 2       | -     | -       |
| Coffee            | 372    | 372       | -      | -               | 1     | 1       | -     | -       |
| Fau               | 400    | 400       | -      | -               | -     | -       | -     | -       |
| Fehi              | 1,636  | 1,636     | -      | -               | 1     | 1       | -     | -       |
| Fiho'a            | 100    | 100       | -      | -               | -     | -       | -     | -       |
| Hieheiapo         | 5,120  | 5,120     | -      | -               | 2     | 2       | -     | -       |
| Kaho folalahi     | 15,264 | 15,264    | -      | -               | 4     | 4       | -     | -       |
| Kanume            | 300    | 300       | -      | -               | -     | -       | -     | -       |
| Kie               | 150    | 150       | -      | -               | 1     | 1       | -     | -       |
| Kihikihi          | 3,040  | 3,040     | -      | -               | 8     | 8       | -     | -       |
| Koli kolitoto     | 1,760  | 1,760     | -      | -               | 1     | 1       | -     | -       |
| Kotia             | 3,721  | -         | 3,721  | -               | 1     | -       | 1     | -       |
| Limu              | 70     | -         | 70     | -               | 1     | -       | 1     | -       |
| Loupata           | 553    | 400       | 153    | -               | -     | -       | -     | -       |
| Malamala 'a toa   | 350    | 350       | -      | -               | -     | -       | -     | -       |
| Moengalo          | 7,000  | 7,000     | -      | -               | -     | -       | -     | -       |
| Moli              | 5      | -         | -      | 5               | -     | -       | -     | -       |
| Pakaka            | 15     | -         | 15     | -               | -     | -       | -     | -       |
| Paongo            | 6,582  | 6,582     | -      | -               | 3     | 3       | -     | -       |
| Pele              | 15     | -         | 15     | -               | -     | -       | -     | -       |
| Pua tonga         | 15     | -         | 15     | -               | -     | -       | -     | -       |
| Tamatama          | 5,582  | 5,582     | -      | -               | 2     | 2       | -     | -       |
| Tava              | 300    | 300       | -      | -               | -     | -       | -     | -       |
| Tavahi            | 400    | 400       | -      | -               | -     | -       | -     | -       |
| То                | 1,855  | 580       | 1,090  | 185             | 3     | 1       | 1     | 1       |

|                     |       | Method of planting     |        |         |       |         |       |         |  |  |  |  |  |  |  |
|---------------------|-------|------------------------|--------|---------|-------|---------|-------|---------|--|--|--|--|--|--|--|
|                     |       | Number of <sub>I</sub> | olants |         |       | Area -a | acres |         |  |  |  |  |  |  |  |
| Crop name           | Total | Compact                | Line   | Scatter | Total | Compact | Line  | Scatter |  |  |  |  |  |  |  |
| Toa                 | 70    | -                      | 70     | -       | 1     | -       | 1     | -       |  |  |  |  |  |  |  |
| Tuamea              | 3,310 | 3,310                  | -      | -       | 2     | 2       | -     | -       |  |  |  |  |  |  |  |
| Tuitui              | 2,628 | 2,628                  | -      | -       | 1     | 1       | -     | -       |  |  |  |  |  |  |  |
| Tupu'a              | 2,220 | 2,220                  | -      | -       | 2     | 2       | -     | -       |  |  |  |  |  |  |  |
| Tutu hina tutu tahi | 8,808 | 4,287                  | 4,521  | -       | 4     | 3       | 1     | -       |  |  |  |  |  |  |  |

Table 33: Number of plants and area in acres of cultivated crops by type of planting - 2015

|                      |            |            |            | Types of Planting |        |           |       |         |
|----------------------|------------|------------|------------|-------------------|--------|-----------|-------|---------|
|                      |            | Number of  | plants     |                   |        | Area -acı | es    |         |
| Crop name            | Total      | Compact    | Line       | Scatter           | Total  | Compact   | Line  | Scatter |
| Total                | 84,206,524 | 70,517,393 | 13,595,959 | 93,172            | 27,610 | 22,433    | 5,069 | 108     |
| CROPS                | 71,071,116 | 58,581,286 | 12,427,043 | 62,787            | 24,077 | 19,432    | 4,573 | 71      |
| Angoango             | 14,223     | 14,223     | -          | -                 | 4      | 4         | -     | -       |
| Pineapple            | 1,364,660  | 1,122,736  | 240,832    | 1,092             | 454    | 356       | 98    | -       |
| Pumpkin              | 46,935     | 44,935     | 2,000      | -                 | 31     | 30        | 2     | -       |
| Plantain             | 401,965    | 175,642    | 219,643    | 6,680             | 492    | 327       | 150   | 14      |
| Giant Taro           | 1,342,686  | 426,382    | 912,422    | 3,882             | 616    | 302       | 311   | 3       |
| Sweet potato         | 4,038,347  | 3,558,674  | 475,865    | 3,808             | 1,901  | 1,690     | 209   | 2       |
| Cassava              | 35,331,938 | 33,301,679 | 2,010,727  | 19,532            | 10,207 | 9,538     | 657   | 12      |
| Yam                  | 12,397,581 | 7,798,745  | 4,595,478  | 3,358             | 5,315  | 3,132     | 2,181 | 2       |
| Breadfruit           | 7,671      | 4,981      | 2,633      | 57                | 6      | 5         | -     | 1       |
| Watermelon           | 719,981    | 708,906    | 11,075     | -                 | 416    | 409       | 6     | -       |
| Lady's finger        | 150        | -          | 150        | -                 | -      | -         | -     | -       |
| Coconut              | 285        | -          | 85         | 200               | -      | -         | -     | -       |
| Granadilla           | 7,846      | 7,846      | -          | -                 | 19     | 19        | -     | -       |
| Cooking banana       | 60,716     | 24,373     | 29,840     | 6,503             | 124    | 77        | 33    | 13      |
| Irish potato         | 32,554     | 23,689     | 8,865      | -                 | 3      | 3         | 1     | -       |
| Banana               | 227,904    | 99,452     | 120,608    | 7,844             | 282    | 165       | 100   | 17      |
| Yautia               | 8,897,658  | 6,887,870  | 2,001,421  | 8,367             | 2,565  | 2,067     | 494   | 5       |
| Swam taro            | 6,138,871  | 4,344,522  | 1,792,885  | 1,464             | 1,627  | 1,296     | 329   | 2       |
| Golden passion fruit | 39,145     | 36,631     | 2,514      | -                 | 15     | 12        | 2     | -       |
| VEGETABLES           | 3,563,521  | 3,118,228  | 445,063    | 230               | 320    | 264       | 55    | -       |
| Broccoli             | 2,510      | 2,510      | -          | -                 | -      | -         | -     | -       |
| Cauli flower         | 3,510      | 3,510      | -          | -                 | -      | -         | -     | -       |
| Carrot               | 538,070    | 502,729    | 35,341     | -                 | 17     | 15        | 2     | -       |
| Head cabbages        | 349,094    | 333,794    | 15,300     | -                 | 22     | 20        | 3     | -       |
| Chinese cabbage      | 347,693    | 322,457    | 25,236     | -                 | 18     | 15        | 3     | -       |
| Cucumber             | 124,433    | 113,203    | 11,230     | -                 | 13     | 12        | 2     | -       |
| Corn                 | 384,312    | 241,503    | 142,809    | -                 | 37     | 27        | 10    | -       |
| Radish               | 27,250     | 26,500     | 750        | -                 | 2      | 1         | 1     | -       |

|                           |           |           |         | Types of Planting |       |          |      |         |
|---------------------------|-----------|-----------|---------|-------------------|-------|----------|------|---------|
|                           |           | Number of | plants  |                   |       | Area -ac | res  |         |
| Crop name                 | Total     | Compact   | Line    | Scatter           | Total | Compact  | Line | Scatter |
| Lettish                   | 292,537   | 272,076   | 20,461  | -                 | 13    | 13       | 1    |         |
| Okra                      | 21,000    | 21,000    | -       | -                 | -     | -        | -    |         |
| Onion                     | 207,301   | 202,891   | 4,410   | -                 | 4     | 3        | 1    |         |
| Egg plant                 | 3,179     | 3,159     | 20      | -                 | 1     | 1        | -    |         |
| Pele                      | 206,689   | 171,758   | 34,761  | 170               | 38    | 35       | 3    |         |
| Bean                      | 164,302   | 153,977   | 10,325  | -                 | 13    | 13       | 1    |         |
| Capsicum                  | 248,865   | 224,014   | 24,851  | -                 | 24    | 20       | 4    |         |
| Hot Chilli                | 30,160    | 24,970    | 5,190   | -                 | 3     | 2        | 2    |         |
| Tomato                    | 612,616   | 498,177   | 114,379 | 60                | 111   | 88       | 23   |         |
| CASH CROP                 | 9,384,882 | 8,685,802 | 669,075 | 30,005            | 3,105 | 2,644    | 424  | 3       |
| Squash                    | 94,273    | 94,190    | 83      | -                 | 84    | 83       | 1    |         |
| Paper mulberry            | 2,451,684 | 2,309,585 | 136,623 | 5,476             | 757   | 708      | 47   |         |
| Kava                      | 1,785,745 | 1,391,525 | 380,844 | 13,376            | 1,257 | 966      | 270  | 2       |
| Lou'akau                  | 55,422    | 44,305    | 3,809   | 7,308             | 77    | 67       | 4    |         |
| Vanilla                   | 553,630   | 460,410   | 89,395  | 3,825             | 632   | 528      | 98   |         |
| Peanut                    | 4,359,091 | 4,304,620 | 54,451  | 20                | 259   | 256      | 3    |         |
| Tobacco plant             | 85,037    | 81,167    | 3,870   | -                 | 37    | 36       | 2    |         |
| RUIT TREES                | 59,062    | 47,556    | 11,356  | 150               | 59    | 52       | 6    |         |
| Avocado                   | 20        | -         | 20      | -                 | -     | -        | -    |         |
| Custard apple<br>Sweetsop | 90        | _         | 90      | _                 |       |          | _    |         |
| Rose apple                | 13,453    | 9,316     | 4,137   | _                 | 4     | 3        | 1    |         |
| Coffee                    | 13,618    | 12,508    | 1,110   | _                 | 18    | 17       | 1    |         |
| Guava                     | 4,137     | 3,310     | 827     | _                 | 7     | 6        | 1    |         |
| Papaya                    | 24,180    | 19,626    | 4,404   | 150               | 28    | 24       | 4    |         |
| Lopa                      | 100       | -         | 100     | -                 | -     | -        | -    |         |
| Mango                     | 1,301     | 1,301     | -       | _                 | 2     | 2        | _    |         |
| Breadfruit tree           | 668       | -         | 668     | _                 | 1     | -        | 1    |         |
| Orange                    | 1,045     | 1,045     | -       | _                 | 1     | 1        | -    |         |
| Pacific litchi            | 450       | 450       | _       | -                 | 1     | 1        |      |         |

|                   |        |           |        | Types of Planting |       |           |      |         |
|-------------------|--------|-----------|--------|-------------------|-------|-----------|------|---------|
|                   |        | Number of | plants |                   |       | Area -acı | res  |         |
| Crop name         | Total  | Compact   | Line   | Scatter           | Total | Compact   | Line | Scatter |
| ORNAMENTAL PLANTS | 53,944 | 22,818    | 31,126 | _                 | 12    | 8         | 5    |         |
| Sandalwood        | 7,702  | 2,890     | 4,812  | _                 | 8     | 5         | 4    |         |
| Vanda orchid-Amy  | 4,005  | 4,005     | -,012  | _                 | 1     | 1         | _    |         |
| Butterfly palm    | 3,723  | 3,723     | _      | _                 | 1     | 1         | _    |         |
| Ginger            | 38,514 | 12,200    | 26,314 | _                 | 2     | 1         | 1    |         |
| OTHER TREES       | 73,999 | 61,703    | 12,296 | _                 | 40    | 35        | 5    |         |
| Akataha hina      | 2,358  | 2,358     |        | _                 | 2     | 2         | -    |         |
| Coffee            | 372    | 372       | _      | _                 | 1     | 1         | _    |         |
| Fau               | 400    | -         | 400    | _                 | _     | _         | _    |         |
| Fehi              | 1,636  | 1,636     | -      | _                 | 1     | 1         | _    |         |
| Fiho'a            | 100    | -         | 100    | _                 | -     | -         | _    |         |
| Hieheiapo         | 5,120  | 700       | 4,420  | -                 | 2     | _         | 2    |         |
| Kaho folalahi     | 15,264 | 15,264    |        | _                 | 4     | 4         | _    |         |
| Kanume            | 300    | -         | 300    | -                 | -     | ·<br>-    | _    |         |
| Kie               | 150    | 150       | -      | -                 | 1     | 1         | _    |         |
| Kihikihi          | 3,040  | 3,040     | _      | -                 | 8     | 8         | _    |         |
| Koli kolitoto     | 1,760  | 1,760     | _      | _                 | 1     | 1         | _    |         |
| Kotia             | 3,721  | 3,721     | _      | -                 | 1     | 1         | _    |         |
| Limu              | 70     | -,        | 70     | _                 | 1     | _         | 1    |         |
| Loupata           | 553    | 102       | 451    | _                 | _     | _         | _    |         |
| Malamala 'a toa   | 350    | -         | 350    | -                 | -     | -         | -    |         |
| Moengalo          | 7,000  | 7,000     | -      | -                 | -     | -         | -    |         |
| Moli              | 5      | 5         | -      | -                 | -     | -         | -    |         |
| Pakaka            | 15     | 15        | -      | -                 | _     | -         | -    |         |
| Paongo            | 6,582  | 6,582     | -      | -                 | 3     | 3         | -    |         |
| Pele              | 15     | -         | 15     | -                 | _     | -         | -    |         |
| Pua tonga         | 15     | 15        | -      | -                 | -     | -         | -    |         |
| Tamatama          | 5,582  | 5,582     | -      | -                 | 2     | 2         | -    |         |
| Tava              | 300    | -         | 300    | -                 | -     | -         | -    |         |
| Tavahi            | 400    | 400       | -      | -                 | -     | -         | _    |         |

|                     |       |         |           | Types of Planting | g     |         |      |         |  |  |  |  |
|---------------------|-------|---------|-----------|-------------------|-------|---------|------|---------|--|--|--|--|
|                     |       | Number  | of plants |                   |       | Area -a | cres |         |  |  |  |  |
| Crop name           | Total | Compact | Line      | Scatter           | Total | Compact | Line | Scatter |  |  |  |  |
| То                  | 1,855 | 855     | 1,000     | -                 | 3     | 2       | -    | -       |  |  |  |  |
| Toa                 | 70    | 70      | -         | -                 | 1     | 1       | -    | -       |  |  |  |  |
| Tuamea              | 3,310 | 3,310   | -         | -                 | 2     | 2       | -    | -       |  |  |  |  |
| Tuitui              | 2,628 | -       | 2,628     | -                 | 1     | -       | 1    | -       |  |  |  |  |
| Tupu'a              | 2,220 | 2,190   | 30        | -                 | 2     | 2       | -    | -       |  |  |  |  |
| Tutu hina tutu tahi | 8,808 | 6,576   | 2,232     | -                 | 4     | 4       | 1    | -       |  |  |  |  |

Table 34: Area in acres of common crops cultivated by type of holdings - 2015

| Table 94. Alea in acres of ool |       |            |        |                    | Type of   | holding     |         |            |                     |
|--------------------------------|-------|------------|--------|--------------------|-----------|-------------|---------|------------|---------------------|
| Common crop                    | Total | Individual | Family | Joint<br>Operation | Religious | Cooperative | Company | Government | Semi-<br>government |
| Total                          | 27168 | 25084      | 1498   | 298                | 191       | 0           | 0       | 97         | 0                   |
| Pineapple (Faina)              | 454   | 427        | 20     | 2                  | 0         | 0           | 0       | 5          | 0                   |
| Plantain (Hopa)                | 492   | 458        | 28     | 5                  | 0         | 0           | 0       | 0          | 0                   |
| Giant Taro (Kape)              | 616   | 578        | 31     | 6                  | 0         | 0           | 0       | 0          | 0                   |
| Sweet potato (Kumala)          | 1901  | 1686       | 93     | 78                 | 18        | 0           | 0       | 26         | 0                   |
| Cassava (Manioke)              | 10207 | 9384       | 558    | 112                | 120       | 0           | 0       | 34         | 0                   |
| Watermelon (Meleni)            | 416   | 396        | 9      | 0                  | 4         | 0           | 0       | 7          | 0                   |
| Cooking banana (Pata)          | 124   | 111        | 12     | 0                  | 0         | 0           | 0       | 0          | 0                   |
| Banana (Siaine)                | 282   | 256        | 22     | 3                  | 0         | 0           | 0       | 2          | 0                   |
| Yautia (Talo Futuna)           | 2565  | 2379       | 149    | 20                 | 15        | 0           | 0       | 3          | 0                   |
| Swam taro (Talo Tonga)         | 1627  | 1461       | 147    | 10                 | 9         | 0           | 0       | 0          | 0                   |
| Corn (Koane)                   | 37    | 30         | 2      | 1                  | 3         | 0           | 0       | 0          | 0                   |
| Pele                           | 38    | 38         | -      | 0                  | 0         | 0           | 0       | 0          | 0                   |
| Tomato                         | 111   | 109        | 1      | 1                  | 0         | 0           | 0       | 1          | 0                   |
| Paper mullberry (Hiapo)        | 757   | 722        | 33     | 3                  | 0         | 0           | 0       | 0          | 0                   |
| Kava                           | 1257  | 1136       | 96     | 16                 | 8         | 0           | 0       | 3          | 0                   |
| Pandanus (Louakau)             | 77    | 76         | 1      | 0                  | 0         | 0           | 0       | 0          | 0                   |
| Vanilla                        | 632   | 571        | 50     | 2                  | 9         | 0           | 0       | 0          | 0                   |
| Peanut (Pinati)                | 259   | 241        | 8      | 3                  | 0         | 0           | 0       | 8          | 0                   |
| Yam (Ufi)                      | 5315  | 5024       | 239    | 38                 | 5         | 0           | 0       | 9          | 0                   |

Table 35: Number of common trade units of harvested common crops - 2015

|                         |          |                 |        |          | сти      | code (unit | s)            |                |        |          |        |
|-------------------------|----------|-----------------|--------|----------|----------|------------|---------------|----------------|--------|----------|--------|
| 6                       | Kilogram | Plastic<br>bags | Basket | Bundle   | Heap     | Northern   | Bunch<br>(kau | Hands<br>(taai | Plants | Bags     | Others |
| Common crop             | (kg)     | (milemila)      | (kato) | (hainga) | (tuunga) | Number     | siaine)       | siaine)        | Plants | (tangai) | Others |
| Total                   | 404      | 272             | 9,108  | 1,244    | 2,055    | 6,504      | 4,641         | 232            | 33,426 | 7,840    | 1,760  |
| Pineapple (Faina)       | 0        | 0               | 6      | 0        | 60       | 102        | 0             | 0              | 117    | 30       | 0      |
| Plantain (Hopa)         | 0        | 2               | 15     | 8        | 5        | 114        | 3,031         | 152            | 513    | 20       | 33     |
| Giant Taro (Kape)       | 4        | 0               | 87     | 8        | 335      | 1,068      | 14            | 0              | 1,314  | 70       | 55     |
| Sweet potato (Kumala)   | 16       | 66              | 1,053  | 0        | 0        | 126        | 0             | 0              | 2,376  | 590      | 44     |
| Cassava (Manioke)       | 72       | 22              | 4,071  | 0        | 20       | 858        | 0             | 0              | 11,601 | 4,160    | 803    |
| Watermelon (Meleni)     | 12       | 0               | 0      | 4        | 20       | 318        | 0             | 0              | 549    | 0        | 66     |
| Cooking banana (Pata)   | 0        | 0               | 3      | 0        | 0        | 18         | 308           | 32             | 63     | 0        | 0      |
| Banana (Siaine)         | 1        | 0               | 3      | 4        | 0        | 48         | 1,274         | 48             | 189    | 10       | 11     |
| Yautia (Talo Futuna)    | 28       | 40              | 1,236  | 124      | 15       | 264        | 0             | 0              | 2,646  | 750      | 143    |
| Swam taro (Talo Tonga)  | 45       | 12              | 609    | 788      | 85       | 348        | 7             | 0              | 3,141  | 1,010    | 99     |
| Corn (Koane)            | 1        | 26              | 36     | 0        | 15       | 48         | 0             | 0              | 99     | 20       | 22     |
| Pele                    | 1        | 2               | 0      | 84       | 0        | 12         | 7             | 0              | 18     | 0        | 44     |
| Tomato                  | 1        | 22              | 0      | 0        | 75       | 6          | 0             | 0              | 297    | 0        | 11     |
| Paper mullberry (Hiapo) | 2        | 0               | 0      | 140      | 0        | 24         | 0             | 0              | 135    | 0        | 22     |
| Kava                    | 56       | 54              | 54     | 8        | 0        | 96         | 0             | 0              | 261    | 180      | 22     |
| Pandanus (Louakau)      | 0        | 0               | 0      | 12       | 0        | 0          | 0             | 0              | 0      | 0        | 0      |
| Vanilla                 | 11       | 0               | 0      | 16       | 0        | 12         | 0             | 0              | 0      | 0        | 11     |
| Peanut (Pinati)         | 1        | 18              | 3      | 44       | 5        | 30         | 0             | 0              | 297    | 140      | 0      |
| Yam (Ufi)               | 153      | 8               | 1,932  | 4        | 1,420    | 3,012      | 0             | 0              | 9,810  | 860      | 374    |

Table 36: Number of households having livestock species and number of species by each livestock species - 2015

|                     | Household         |                | N               | lumber of H         | lousehold | having Live | stock Spec | ies        |          |                        |                 | ı                     | Number of | Livestock sp | pecies              |                      |            |
|---------------------|-------------------|----------------|-----------------|---------------------|-----------|-------------|------------|------------|----------|------------------------|-----------------|-----------------------|-----------|--------------|---------------------|----------------------|------------|
| District            | with<br>Livestock | Beef<br>cattle | Dairy<br>cattle | Pig                 | Horse     | Sheep       | Goat       | Chicken    | Duck     | Beef<br>cattle         | Dairy<br>cattle | Pig                   | Horse     | Sheep        | Goat                | Chicken              | Duck       |
| TONGA               | 12,859            | 2,897          | 413             | •                   | 865       | 161         | 405        | 4,797      | 322      |                        | 2,007           |                       | 1,942     | 1,240        |                     | I.                   | 2,705      |
| Tongatapu           | 9,077             | 1,490          | 203             | <b>10,038</b> 6,592 | 163       | 73          | 134        | 2,705      | 287      | <b>16,755</b><br>8,847 | 1,052           | <b>110,310</b> 60,047 | 396       | 653          | <b>1,744</b><br>419 | <b>92,071</b> 55,756 | 2,765      |
| Kolofo'ou           | 2,108             | 1,490          | 35              | 1,292               | 8         | , s<br>8    | 20         | 519        | 38       | 822                    | 1,032           | 8,845                 | 17        | 25           | 32                  | 9,776                | 2,303      |
|                     | -                 |                |                 |                     |           | 9           |            |            | 38<br>47 | 934                    |                 |                       |           | 25<br>45     |                     | •                    | 374        |
| Kolomotu'a<br>Vaini | 1,624<br>1,673    | 167<br>272     | 27<br>65        | 1,161               | 14        | 9<br>17     | 24<br>30   | 461<br>544 | 50       | 1,408                  | 113<br>221      | 10,177                | 48<br>71  | 152          | 95<br>100           | 11,554               | 422        |
|                     | 1,060             |                | 30              | 1,162               | 31        |             |            | 415        | 49       | 2,574                  | 342             | 10,201<br>8,768       | 107       | 289          | 39                  | 13,032               | 422        |
| Tatakamotonga       | •                 | 361            |                 | 847                 | 41        | 14          | 16         |            |          | ,                      |                 | ,                     |           |              |                     | 7,450                |            |
| Lapaha              | 1,072             | 246            | 17              | 895                 | 30        | 3           | 9          | 326        | 47       | 1,534                  | 121             | 10,376                | 76<br>51  | 26           | 28                  | 5,133                | 247        |
| Nukunuku<br>Kolovai | 1,025<br>515      | 187            | 25<br>4         | 797<br>438          | 22<br>17  | 11          | 14<br>21   | 268<br>172 | 38<br>18 | 925<br>650             | 60<br>27        | 6,692                 | 51<br>26  | 78<br>38     | 46<br>79            | 5,614                | 407<br>493 |
| Vava'u              | 2,080             | 136<br>905     |                 |                     | 315       | 11<br>42    | 91         |            | 13       | 5,130                  | 582             | 4,988                 | 690       | 283          | 613                 | 3,197<br>17,629      | 493<br>39  |
|                     | 774               |                | 138             | 1,854               |           |             |            | 1,020      |          | -                      |                 | 25,019                |           |              |                     | •                    |            |
| Neiafu              | 172               | 299<br>100     | 122<br>0        | 655<br>156          | 30        | 16<br>3     | 30<br>7    | 342<br>84  | 3        | 1,743<br>688           | 526<br>0        | 8,001                 | 67<br>76  | 87           | 259<br>25           | 5,137                | 11         |
| Pangaimotu          |                   |                |                 |                     | 29        |             |            |            | 4        |                        |                 | 1,726                 |           | 8            |                     | 1,614                | 0          |
| Hahake              | 311               | 157            | 1               | 287                 | 52<br>76  | 7<br>9      | 14         | 182        | 3        | 821                    | 1               | 4,419                 | 125       | 38           | 64                  | 3,727                | 12         |
| Leimatu'a           | 371               | 185            | 4<br>10         | 339                 | 76<br>06  |             | 11<br>9    | 172        | 1        | 1,177<br>574           | 10              | 4,661                 | 163       | 124          | 22                  | 3,034                | 11         |
| Hihifo              | 322<br>130        | 132<br>32      | 10              | 292<br>125          | 96<br>32  | 3<br>4      | 20         | 166        | 2        | 127                    | 43<br>2         | 3,676<br>2,536        | 212<br>47 | 10           | 68<br>175           | 2,633<br>1,484       | 1          |
| Motu                | 869               |                | 51              | 818                 |           |             |            | 74         | 6        |                        | 229             |                       |           | 16<br>9      |                     | •                    | 21         |
| Ha'apai             |                   | 222<br>116     | 45              |                     | 166       | 4<br>2      | 76         | 528        | 4        | 1,318<br>644           |                 | 11,749                | 424       |              | 269                 | 9,805                | 15         |
| Pangai Hp           | 319               | 70             | 45              | 294                 | 66        | 0           | 22<br>17   | 174        | 1        | 503                    | 197             | 3,452                 | 195       | 4<br>0       | 80                  | 3,273                |            |
| Foa                 | 182               |                |                 | 169                 | 40        | 0           |            | 111        |          |                        | 0               | 2,076                 | 100       | 0            | 68                  | 1,495                | 4          |
| Lulunga             | 118               | 12             | 1<br>2          | 115                 | 1         |             | 14         | 79         | 0        | 62<br>29               |                 | 2,289                 | 1         | 0            | 37<br>0             | 1,996                |            |
| Mu'omu'a<br>Ha'ano  | 80                | 7<br>6         | 0               | 78<br>75            | 26<br>29  | 0           | 0<br>10    | 49         | 1        | 29                     | 23              | 1,198                 | 66<br>57  | 0            | 41                  | 1,044<br>771         | 2          |
| Uiha                | 78<br>92          | 11             | 3               | 75<br>87            | 4         | 2           | 13         | 49         | 0        | 57                     | 0<br>6          | 1,248                 | 57        | 5            | 43                  | 1,226                | 0          |
| 'Eua                |                   |                | 21              |                     |           | 38          |            | 66         | _        |                        |                 | 1,486                 |           |              |                     | •                    | 77         |
|                     | 598               | 261            |                 | 553                 | 128       |             | 81         | 338        | 14       | 1,411                  | 144             | 8,434                 | 261       | 266          | 329                 | 5,170                |            |
| 'Eua Motu'a         | 333               | 150            | 10              | 310                 | 83        | 20          | 58         | 180        | 6        | 814                    | 111             | 5,181                 | 178       | 204          | 251                 | 2,868                | 30         |
| 'Eua Fo'ou          | 265               | 111            | 11              | 243                 | 45        | 18          | 23         | 158        | 8        | 597                    | 33              | 3,253                 | 83        | 62           | 78                  | 2,302                | 47         |
| Niuas               | 235               | 19             | 0               | 221                 | 93        | 4           | 23         | 206        | 2        | 49                     | 0               | 5,061                 | 171       | 29           | 114                 | 3,711                | 3          |
| Niuatoputapu        | 137               | 6              | 0               | 128                 | 41        | 3           | 14         | 118        | 0        | 7                      | 0               | 2,341                 | 72        | 26           | 85                  | 2,091                | 0          |
| Niuafo'ou           | 98                | 13             | 0               | 93                  | 52        | 1           | 9          | 88         | 2        | 42                     | 0               | 2,720                 | 99        | 3            | 29                  | 1,620                | 3          |

Table 37: Number of households owning each type of cattle - 2015

|                      |   |                               |   |  | Nun                                   | nber of Housel                         | hold own a Cattle                            |                               |   |  |                                       |  |
|----------------------|---|-------------------------------|---|--|---------------------------------------|--|--|-------------------------------|---|--|---------------------------------------|--|
|                      |   |                               | BEEF CATT   | LE   |                                       |  |  |                               | DAIRY CA  | ATTLE  |                                       |  |
| District             | BEEF CATTLE<br>(pulu kakano)<br>- TOTAL | 1.1 Calves<br>(< 6<br>months) | 1.2 Steer<br>(young male<br>cattle: 6-24<br>months) | 1.3 Heifer<br>(young female<br>cattle: 6-24<br>months) | 1.4 Bull<br>(adult<br>male<br>cattle) | 1.5 Cow<br>(adult<br>female<br>cattle) | DAIRY CATTLE<br>(pulu<br>hu'akau) -<br>TOTAL | 2.1 Calves<br>(< 6<br>months) | 2.2 Steer<br>(young male<br>cattle: 6-24<br>months) | 2.3 Heifer<br>(young female<br>cattle: 6-24<br>months) | 2.4 Bull<br>(adult<br>male<br>cattle) | 2.5 Cow<br>(adult<br>female<br>cattle) |
| TONGA                | 2897                                    | 779                           | 813   | 1083   | 1444                                  | 2527                                   | 413  | 79                            | 107   | 123  | 187                                   | 339                                    |
| Tongatapu            | 1490                                    | 447                           | 397   | 554  | 765                                   | 1249                                   | 203  | 50                            | 50  | 65   | 77                                    | 161                                    |
| Kolofo'ou            | 121                                     | 28                            | 41  | 46   | 70                                    | 91                                     | 35   | 9                             | 11  | 16   | 18                                    | 23                                     |
| Kolomotu'a           | 167                                     | 28                            | 47  | 63   | 78                                    | 144                                    | 27   | 4                             | 6   | 10   | 14                                    | 21                                     |
| Vaini                | 272                                     | 83                            | 64  | 82   | 137                                   | 211                                    | 65   | 16                            | 13  | 18   | 22                                    | 52                                     |
| Tatakamotonga        | 361                                     | 121                           | 99  | 155  | 179                                   | 319                                    | 30   | 8                             | 9   | 7  | 5                                     | 30                                     |
| Lapaha               | 246                                     | 65                            | 73  | 104  | 122                                   | 210                                    | 17   | 4                             | 6   | 9  | 8                                     | 13                                     |
| Nukunuku             | 187                                     | 64                            | 47  | 59   | 99                                    | 165                                    | 25   | 7                             | 4   | 4  | 7                                     | 17                                     |
| Kolovai              | 136                                     | 58                            | 26  | 45   | 80                                    | 109                                    | 4  | 2                             | 1   | 1  | 3                                     | 5                                      |
| Vava'u               | 905                                     | 221                           | 292   | 362  | 420                                   | 824                                    | 138  | 8                             | 36  | 36   | 80                                    | 119                                    |
| Neiafu               | 299                                     | 84                            | 104   | 82   | 157                                   | 279                                    | 122  | 7                             | 35  | 31   | 77                                    | 105                                    |
| Pangaimotu           | 100                                     | 37                            | 26  | 52   | 45                                    | 98                                     | 0  | 0                             | 0   | 0  | 0                                     | 0                                      |
| Hahake               | 157                                     | 21                            | 71  | 80   | 62                                    | 145                                    | 1  | 0                             | 0   | 0  | 0                                     | 1                                      |
| Leimatu'a            | 185                                     | 45                            | 56  | 94   | 74                                    | 164                                    | 4  | 0                             | 0   | 1  | 1                                     | 4                                      |
| Hihifo               | 132                                     | 25                            | 26  | 46   | 66                                    | 112                                    | 10   | 1                             | 0   | 4  | 2                                     | 9                                      |
| Motu                 | 32                                      | 9                             | 9   | 8  | 16                                    | 26                                     | 1  | 0                             | 1   | 0  | 0                                     | 0                                      |
| Ha'apai<br>Pangai Hp | 222<br>116                              | 27<br>3                       | 69<br>42  | 81<br>40   | 112<br>59                             | 199<br>103                             | 51<br>45                                     | 8<br>8                        | 14<br>13  | 15<br>13   | 20<br>17                              | 40<br>35                               |
| Foa                  | 70                                      | 21                            | 25  | 34   | 31                                    | 64                                     | 0  | 0                             | 0   | 0  | 0                                     | 0                                      |
| Lulunga              | 12                                      | 1                             | 0   | 4  | 7                                     | 10                                     | 1  | 0                             | 0   | 1  | 1                                     | 0                                      |
| Mu'omu'a             | 7                                       | 0                             | 1   | 1  | 3                                     | 6                                      | 2  | 0                             | 1   | 1  | 1                                     | 2                                      |
| Ha'ano               | 6                                       | 2                             | 0   | 2  | 3                                     | 6                                      | 0  | 0                             | 0   | 0  | 0                                     | 0                                      |
| Uiha                 | 11                                      | 0                             | 1   | 0  | 9                                     | 10                                     | 3  | 0                             | 0   | 0  | 1                                     | 3                                      |
| 'Eua                 | 261                                     | 78                            | 53  | 82   | 141                                   | 238                                    | 21   | 13                            | 7   | 7  | 10                                    | 18                                     |
| 'Eua Motu'a          | 150                                     | 61                            | 28  | 60   | 62                                    | 138                                    | 10   | 7                             | 2   | 4  | 6                                     | 8                                      |
| 'Eua Fo'ou           | 111                                     | 17                            | 25  | 22   | 79                                    | 100                                    | 11   | 6                             | 5   | 3  | 4                                     | 10                                     |
| Niuas                | 19                                      | 6                             | 2   | 4  | 6                                     | 17                                     | 0  | 0                             | 0   | 0  | 0                                     | 1                                      |
| Niuatoputapu         | 6                                       | 2                             | 0   | 0  | 1                                     | 4                                      | 0  | 0                             | 0   | 0  | 0                                     | 1                                      |
| Niuafo'ou            | 13                                      | 4                             | 2   | 4  | 5                                     | 13                                     | 0  | 0                             | 0   | 0  | 0                                     | 0                                      |

Table 38: Number of cattle of each type of cattle - 2015

|                       |             |                        |   |  |                                | Number of Ca                    | ittles     |                        |   |   |                                   |                                    |
|-----------------------|-------------|------------------------|---|--|--------------------------------|---------------------------------|------------|------------------------|---|---|-----------------------------------|------------------------------------|
|                       |             |                        | BEEF  | CATTLE   |                                |                                 |            |                        | DAIRY C   | ATTLE   |                                   |                                    |
| District              | TOTAL       | Calves (< 6<br>months) | Steer (young<br>male cattle: 6-<br>24 months) | Heifer (young<br>female cattle: 6-<br>24 months) | Bull (adult<br>male<br>cattle) | Cow (adult<br>female<br>cattle) | TOTAL      | Calves (< 6<br>months) | Steer<br>(young male<br>cattle: 6-24<br>months) | Heifer (young<br>female cattle:<br>6-24 months) | Bull<br>(adult<br>male<br>cattle) | Cow<br>(adult<br>female<br>cattle) |
| TONGA                 | 16755       | 1820                   | 1737  | 2450   | 3172                           | 7589                            | 2007       | 191                    | 204   | 299   | 403                               | 938                                |
| Tongatapu             | 8847        | 1109                   | 888   | 1259   | 1742                           | 3856                            | 1052       | 114                    | 91  | 189   | 159                               | 508                                |
| Kolofo'ou             | 822         | 77                     | 100   | 155  | 219                            | 271                             | 168        | 15                     | 22  | 37  | 33                                | 61                                 |
| Kolomotu'a<br>Vaini   | 934<br>1408 | 79<br>169              | 118<br>141                                    | 155<br>159                                       | 162<br>307                     | 420<br>635                      | 113<br>221 | 10<br>28               | 12<br>17  | 14<br>29  | 31<br>36                          | 46<br>115                          |
| Tatakamotonga         | 2574        | 354                    | 245   | 364  | 419                            | 1192                            | 342        | 37                     | 21  | 65  | 17                                | 206                                |
| Lapaha<br>Nukunuku    | 1534<br>925 | 157<br>158             | 157<br>85                                     | 222<br>110                                       | 312<br>173                     | 690<br>399                      | 121<br>60  | 7<br>11                | 9   | 38<br>5   | 26<br>9                           | 41<br>29                           |
| Kolovai<br>Vava'u     | 650<br>5130 | 115<br>470             | 42<br>587                                     | 94<br>815  | 150<br>836                     | 249<br>2422                     | 27<br>582  | 6<br>12                | 4<br>57   | 1<br>57   | 7<br>184                          | 10<br>272                          |
| Neiafu                | 1743        | 157                    | 208   | 209  | 359                            | 810                             | 526        | 7                      | 55  | 48  | 179                               | 237                                |
| Pangaimotu            | 688         | 93                     | 51  | 150  | 84                             | 310                             | 0          | 0                      | 0   | 0   | 0                                 | 0                                  |
| Hahake                | 821         | 33                     | 134   | 149  | 106                            | 399                             | 1          | 0                      | 0   | 0   | 0                                 | 1                                  |
| Leimatu'a             | 1177        | 130                    | 133   | 209  | 156                            | 549                             | 10         | 0                      | 0   | 1   | 2                                 | 7                                  |
| Hihifo                | 574         | 43                     | 46  | 83   | 110                            | 292                             | 43         | 5                      | 0   | 8   | 3                                 | 27                                 |
| Motu                  | 127         | 14                     | 15  | 15   | 21                             | 62                              | 2          | 0                      | 2   | 0   | 0                                 | 0                                  |
| Ha'apai               | 1318<br>644 | 66<br>6                | 137<br>65                                     | 176<br>76  | 272<br>140                     | 667<br>357                      | 229<br>197 | 21<br>21               | 33<br>29  | 37<br>30  | 42<br>32                          | 96<br>85                           |
| Pangai Hp<br>Foa      | 503         | 57                     | 69  | 83   | 80                             | 357<br>214                      | 0          | 0                      | 0   | 0   | 32<br>0                           | 85<br>0                            |
| Lulunga               | 62          | 1                      | 0   | 14   | 17                             | 30                              | 3          | 0                      | 0   | 2   | 1                                 | 0                                  |
| Mu'omu'a              | 29          | 0                      | 2   | 1  | 11                             | 15                              | 23         | 0                      | 4   | 5   | 8                                 | 6                                  |
| Ha'ano                | 23          | 2                      | 0   | 2  | 7                              | 12                              | 0          | 0                      | 0   | 0   | 0                                 | 0                                  |
| Uiha                  | 57          | 0                      | 1   | 0  | 17                             | 39                              | 6          | 0                      | 0   | 0   | 1                                 | 5                                  |
| 'Eua                  | 1411        | 169                    | 122   | 192  | 316                            | 618                             | 144        | 44                     | 23  | 16  | 18                                | 50<br>35                           |
| 'Eua Motu'a           | 814         | 135                    | 71  | 143  | 128                            | 343                             | 111        | 35                     | 17  | 13  | 13                                | 35                                 |
| 'Eua Fo'ou            | 597<br>49   | 34                     | 51<br>2                                       | 49<br>•  | 188<br>6                       | 275<br>26                       | 33<br>0    | 9<br>0                 | 6<br>0  | 3<br>0  | 5<br>0                            | 15<br>12                           |
| Niuas<br>Niuatoputapu | 49<br>7     | 6<br>2                 | 3<br>0  | 8<br>0   | 1                              | 26<br>4                         | 0          | 0                      | 0   | 0   | 0                                 | 12                                 |
| Niuafo'ou             | 42          | 4                      | 3   | 8  | 5                              | 22                              | 0          | 0                      | 0   | 0   | 0                                 | 0                                  |

Table 39: Number of households owning each type of sheep and goats and number of each type of sheep and goats - 2015

| Tubic 37. ivaliib             |               |                            | umber of Ho                          |                      |               |                                |                                 |                |                            | Number of                        | f Sheep ar           | d Goats        |                                |                                    |
|-------------------------------|---------------|----------------------------|--------------------------------------|----------------------|---------------|--------------------------------|---------------------------------|----------------|----------------------------|----------------------------------|----------------------|----------------|--------------------------------|------------------------------------|
|                               |               | SHI                        | EEP                                  |                      |               | Goat                           |                                 |                | SH                         | EEP                              | ·                    |                | GOAT                           |                                    |
| District                      | Sheep         | Lamb<br>('uhiki'i<br>sipi) | Ewe<br>(sipi<br>sinaman<br>u fefine) | Ram<br>(sipi<br>tau) | Goat          | Male goat<br>(kosi<br>tangata) | Female<br>goat (kosi<br>fefine) | TOTAL          | Lamb<br>('uhiki'i<br>sipi) | Ewe (sipi<br>sinamanu<br>fefine) | Ram<br>(sipi<br>tau) | TOTAL          | Male<br>goat (kosi<br>tangata) | Female<br>goat<br>(kosi<br>fefine) |
| TONGA                         | 161           | 63                         | 143                                  | 92                   | 405           | 252                            | 369                             | 1240           | 331                        | 724                              | 185                  | 1744           | 640                            | 1122                               |
| Tongatapu                     | 73            | 24                         | 64                                   | 42                   | 134           | 80                             | 115                             | 653            | 183                        | 398                              | 72                   | 419            | 137                            | 282                                |
| Kolofo'ou                     | 8             | 2                          | 6                                    | 4                    | 20            | 10                             | 16                              | 25             | 7                          | 14                               | 4                    | 32             | 10                             | 22                                 |
| Kolomotu'a                    | 9             | 1                          | 8                                    | 6                    | 24            | 16                             | 22                              | 45             | 10                         | 23                               | 12                   | 95             | 30                             | 65                                 |
| Vaini                         | 17            | 8                          | 15                                   | 10                   | 30            | 18                             | 26                              | 152            | 52                         | 78                               | 22                   | 100            | 35                             | 65                                 |
| Tatakamotonga                 | 14            | 5                          | 13                                   | 7                    | 16            | 7                              | 16                              | 289            | 93                         | 184                              | 12                   | 39             | 10                             | 29                                 |
| Lapaha<br>Nukunuku<br>Kolovai | 3<br>11<br>11 | 1<br>4<br>3                | 3<br>11<br>8                         | 3<br>7<br>5          | 9<br>14<br>21 | 4<br>10<br>15                  | 8<br>12<br>15                   | 26<br>78<br>38 | 5<br>10<br>6               | 17<br>56<br>26                   | 4<br>12<br>6         | 28<br>46<br>79 | 7<br>14<br>31                  | 21<br>32<br>48                     |
| Vava'u                        | 42            | 22                         | 41                                   | 23                   | 91            | 65                             | 80                              | 283            | 79                         | 149                              | 55                   | 613            | 268                            | 345                                |
| Neiafu                        | 16            | 8                          | 15                                   | 7                    | 30            | 22                             | 26                              | 87             | 25                         | 52                               | 10                   | 259            | 127                            | 132                                |
| Pangaimotu                    | 3             | 0                          | 3                                    | 2                    | 7             | 4                              | 7                               | 8              | 0                          | 6                                | 2                    | 259            | 7                              | 18                                 |
| Hahake                        | 7             | 3                          | 3<br>7                               | 5                    | 14            | 9                              | 14                              | 38             | 13                         | 16                               | 9                    | 64             | 22                             | 42                                 |
| Leimatu'a                     | 9             | 3<br>7                     | 9                                    | 4                    | 11            | 5                              | 8                               | 124            | 36                         | 63                               | 25                   | 22             | 11                             | 11                                 |
| Hihifo                        | 3             | 1                          | 3                                    | 3                    | 9             | 8                              | 6                               | 10             | 2                          | 4                                | 4                    | 68             | 36                             | 32                                 |
| Motu                          | 4             | 3                          | 3<br>4                               | 2                    | 20            | o<br>17                        | 19                              | 16             | 3                          | 8                                | 5                    | 175            | 65                             | 110                                |
| Ha'apai                       | 4             | 2                          | 2                                    | 3                    | 76            | 43                             | 72                              | 9              | 2                          | 2                                | 5                    | 269            | 65<br>77                       | 192                                |
| •                             | 2             | 1                          | 2                                    | 3<br>1               | 22            | 13                             | 20                              | 4              | 1                          | 2                                | 1                    | 80             | 24                             | 192<br>56                          |
| Pangai Hp                     | 0             | 0                          | 0                                    | 0                    | 17            |                                | 16                              | 0              | 0                          |                                  | 0                    |                |                                | 47                                 |
| Foa<br>Lulunga                | 0             | 0                          | 0                                    | 0                    | 14            | 12<br>6                        | 16                              | 0              | 0                          | 0<br>0                           | 0                    | 68<br>37       | 21<br>10                       | 47<br>27                           |
| Mu'omu'a                      | 0             | 0                          | 0                                    | 0                    | 0             | 0                              | 0                               | 0              | 0                          | 0                                | 0                    | 0              | 0                              | 0                                  |
| Ha'ano                        | 0             | 0                          | 0                                    | 0                    | 10            | 5                              | 10                              | 0              | 0                          | 0                                | 0                    | 41             | 11                             | 30                                 |
| Uiha                          | 2             | 1                          | 0                                    | 2                    | 13            | 7                              | 12                              | 5              | 1                          | 0                                | 4                    | 43             | 11                             | 32                                 |
| 'Eua                          | 38            | 14                         | 34                                   | 20                   | 81            | 51                             | 80                              | 266            | 64                         | 161                              | 41                   | 329            | 130                            | 217                                |
| 'Eua Motu'a                   | 20            | 10                         | 19                                   | 10                   | 58            | 35                             | 58                              | 204            | 56                         | 125                              | 23                   | 251            | 100                            | 169                                |
| 'Eua Fo'ou                    | 18            | 4                          | 15                                   | 10                   | 23            | 16                             | 22                              | 62             | 8                          | 36                               | 18                   | 78             | 30                             | 48                                 |
| Niuas<br>Niuatoputapu         | 4 3           | 1<br>1                     | 2<br>2                               | 4<br>3               | 23<br>14      | 13<br>6                        | 22<br>14                        | 29<br>26       | 3<br>3                     | 14<br>14                         | 12<br>9              | 114<br>85      | 28<br>17                       | 86<br>68                           |
| Niuafo'ou                     | 1             | 0                          | 0                                    | 1                    | 9             | 7                              | 8                               | 3              | 0                          | 0                                | 3                    | 29             | 11                             | 18                                 |

Table 40: Number of households owning each type of chicken, ducks, dogs and cats - 2015

| Table 10: Number |         | 3       | 71        |             | of Household |          | tock Speci | ies   |          |           |        |
|------------------|---------|---------|-----------|-------------|--------------|----------|------------|-------|----------|-----------|--------|
|                  |         |         | CH        | ICKEN       |              |          |            |       | DOG      |           |        |
|                  |         | Broiler | Egg layer |             | Male         |          |            |       |          |           |        |
|                  |         | (moa    | (moa      | Domestic    | rooster      | Female   |            |       | Male dog | Female    |        |
|                  |         | palangi | palangi   | breeds 9moa | (moa         | hen (moa | DUCK       |       | (kuli    | dog (kuli | CAT    |
| District         | CHICKEN | kakano) | fakato)   | tonga)      | ta'ane)      | fefine)  | (pato)     | DOG   | tangata) | fefine)   | (pusi) |
| TONGA            | 4797    | 216     | 96        | 4802        | 4575         | 4701     | 322        | 10245 | 8919     | 6837      | 4859   |
| Tongatapu        | 2705    | 179     | 55        | 2711        | 2581         | 2637     | 287        | 7193  | 6283     | 4610      | 3256   |
| Kolofo'ou        | 519     | 18      | 9         | 517         | 492          | 499      | 38         | 1706  | 1472     | 1040      | 736    |
| Kolomotu'a       | 461     | 23      | 17        | 451         | 424          | 438      | 47         | 1276  | 1200     | 682       | 541    |
| Vaini            | 544     |         | 12        | 574         | 547          | 558      | 50         | 1294  | 1128     | 846       | 562    |
| Tatakamotonga    | 415     | 49      | 6         | 395         | 381          | 386      | 49         | 868   | 709      | 639       | 486    |
| Lapaha           | 326     | 11      | 5         | 338         | 309          | 331      | 47         | 858   | 733      | 605       | 385    |
| Nukunuku         | 268     | 16      | 4         | 273         | 268          | 266      | 38         | 791   | 692      | 518       | 332    |
| Kolovai          | 172     | 20      | 2         | 163         | 160          | 159      | 18         | 400   | 349      | 280       | 214    |
| Vava'u           | 1020    | 14      | 25        | 1019        | 967          | 1006     | 13         | 1614  | 1422     | 1081      | 845    |
| Neiafu           | 342     | 8       | 8         | 341         | 332          | 332      | 3          | 594   | 515      | 353       | 356    |
| Pangaimotu       | 84      | 0       | 0         | 84          | 82           | 83       | 0          | 130   | 126      | 85        | 52     |
| Hahake           | 182     | 5       | 5         | 181         | 168          | 179      | 4          | 246   | 232      | 171       | 158    |
| Leimatu'a        | 172     | 1       | 0         | 172         | 161          | 172      | 3          | 285   | 256      | 200       | 143    |
| Hihifo           | 166     | 0       | 11        | 167         | 150          | 166      | 1          | 245   | 202      | 184       | 79     |
| Motu             | 74      | 0       | 1         | 74          | 74           | 74       | 2          | 114   | 91       | 88        | 57     |
| Ha'apai          | 528     | 14      | 6         | 527         | 508          | 518      | 6          | 717   | 614      | 589       | 336    |
| Pangai Hp        | 174     | 8       | 5         | 173         | 165          | 168      | 4          | 262   | 223      | 202       | 120    |
| Foa              | 111     | 2       | 0         | 111         | 110          | 110      | 1          | 160   | 141      | 141       | 83     |
| Lulunga          | 79      | 0       | 0         | 79          | 76           | 78       | 0          | 90    | 72       | 77        | 35     |
| Mu'omu'a         | 49      | 0       | 0         | 49          | 46           | 48       | 1          | 58    | 50       | 50        | 34     |
| Ha'ano           | 49      | 3       | 0         | 49          | 47           | 48       | 0          | 65    | 54       | 55        | 34     |
| Uiha             | 66      | 1       | 1         | 66          | 64           | 66       | 0          | 82    | 74       | 64        | 30     |
| 'Eua             | 338     | 9       | 10        | 338         | 324          | 335      | 14         | 509   | 425      | 387       | 299    |
| 'Eua Motu'a      | 180     | 4       | 2         | 181         | 177          | 179      | 6          | 276   | 226      | 200       | 164    |
| 'Eua Fo'ou       | 158     | 5       | 8         | 157         | 147          | 156      | 8          | 233   | 199      | 187       | 135    |
| Niuas            | 206     | 0       | 0         | 207         | 195          | 205      | 2          | 212   | 175      | 170       | 123    |
| Niuatoputapu     | 118     | 0       | 0         | 119         | 116          | 118      | 0          | 126   | 103      | 104       | 72     |
| Niuafo'ou        | 88      | 0       | 0         | 88          | 79           | 87       | 2          | 86    | 72       | 66        | 51     |

Table 41: Number of chicken, ducks, dogs and cats - 2015

|                  |                  |                            |                            |              | Number of I                  | _ivestock Spec             | cies           |            |                               |                             |               |
|------------------|------------------|----------------------------|----------------------------|--------------|------------------------------|----------------------------|----------------|------------|-------------------------------|-----------------------------|---------------|
|                  |                  | Broiler                    | Egg layer                  |              | Domestic bree                | eds                        |                |            | Dogs                          |                             |               |
| District         | Total<br>chicken | (moa<br>palangi<br>kakano) | (moa<br>palangi<br>fakato) | Total        | Male rooster<br>(moa ta'ane) | Female hen<br>(moa fefine) | DUCK<br>(pato) | Total      | Male<br>dog (kuli<br>tangata) | Female dog<br>(kuli fefine) | CAT<br>(pusi) |
| TONGA            | 92071            | 4719                       | 4115                       | 85112        | 27584                        | 57728                      | 2705           | 29963      | 16984                         | 13019                       | 7831          |
| Tongatapu        | 55756            | 4242                       | 3649                       | 49692        | 16119                        | 33773                      | 2565           | 20470      | 11743                         | 8761                        | 5206          |
| Kolofo'ou        | 9776             | 277                        | 131                        | 9558         | 3587                         | 6012                       | 217            | 4675       | 2707                          | 1980                        | 1225          |
| Kolomotu'a       | 11554            | 842                        | 1039                       | 9716         | 3275                         | 6431                       | 374            | 3619       | 2347                          | 1277                        | 916           |
| Vaini            | 13032            | 1089                       | 2191                       | 10714        | 3232                         | 7592                       | 422            | 3704       | 2124                          | 1580                        | 866           |
| Tatakamotonga    | 7450             | 1039                       | 176                        | 6235         | 1952                         | 4287                       | 405            | 2683       | 1334                          | 1349                        | 750           |
| Lapaha           | 5133             | 300                        | 60                         | 4982         | 1518                         | 3441                       | 247            | 2443       | 1343                          | 1110                        | 588           |
| Nukunuku         | 5614             | 238                        | 25                         | 5724         | 1525                         | 4237                       | 407            | 2219       | 1250                          | 972                         | 516           |
| Kolovai          | 3197             | 457                        | 27                         | 2763         | 1030                         | 1773                       | 493            | 1127       | 638                           | 493                         | 345           |
| Vava'u           | 17629            | 190                        | 355                        | 17094        | 5844                         | 11250                      | 39             | 4746       | 2738                          | 2012                        | 1367          |
| Neiafu           | 5137             | 151                        | 130                        | 4856         | 2091                         | 2765                       | 11             | 1641       | 983                           | 658                         | 564           |
| Pangaimotu       | 1614             | 0                          | 0                          | 1614         | 657                          | 957                        | 0              | 411        | 257                           | 154                         | 89            |
| Hahake           | 3727             | 29                         | 74                         | 3624         | 921                          | 2703                       | 12             | 788        | 459                           | 331                         | 265           |
| Leimatu'a        | 3034             | 10                         | 0                          | 3024         | 1009                         | 2015                       | 11             | 880        | 519                           | 363                         | 236           |
| Hihifo           | 2633             | 0                          | 141                        | 2502         | 834                          | 1668                       | 1              | 678        | 360                           | 318                         | 124           |
| Motu             | 1484             | 0                          | 10                         | 1474         | 332                          | 1142                       | 4              | 348        | 160                           | 188                         | 89            |
| Ha'apai          | 9805             | 139                        | 50                         | 9616         | 3072                         | 6544                       | 21             | 2538       | 1316                          | 1224                        | 548           |
| Pangai Hp<br>Foa | 3273<br>1495     | 82<br>7                    | 35<br>0                    | 3156<br>1488 | 985<br>408                   | 2171<br>1080               | 15<br>4        | 904<br>621 | 485<br>296                    | 419<br>325                  | 201<br>134    |
| Lulunga          | 1996             | 0                          | 0                          | 1996         | 708                          | 1288                       | 0              | 297        | 151                           | 148                         | 63            |
| Mu'omu'a         | 1044             | 0                          | 0                          | 1044         | 379                          | 665                        | 2              | 210        | 111                           | 99                          | 53            |
| Ha'ano           | 771              | 45                         | 0                          | 726          | 221                          | 505                        | 0              | 219        | 121                           | 98                          | 54            |
| Uiha             | 1226             | 5                          | 15                         | 1206         | 371                          | 835                        | 0              | 287        | 152                           | 135                         | 43            |
| 'Eua             | 5170             | 148                        | 61                         | 4981         | 1587                         | 3394                       | 77             | 1458       | 807                           | 651                         | 488           |
| 'Eua Motu'a      | 2868             | 119                        | 6                          | 2763         | 750                          | 2013                       | 30             | 753        | 416                           | 337                         | 255           |
| 'Eua Fo'ou       | 2302             | 29                         | 55                         | 2218         | 837                          | 1381                       | 47             | 705        | 391                           | 314                         | 233           |
| Niuas            | 3711             | 0                          | 0                          | 3729         | 962                          | 2767                       | 3              | 751        | 380                           | 371                         | 222           |
| Niuatoputapu     | 2091             | 0                          | 0                          | 2109         | 697                          | 1412                       | 0              | 478        | 236                           | 242                         | 149           |
| Niuafo'ou        | 1620             | 0                          | 0                          | 1620         | 265                          | 1355                       | 3              | 273        | 144                           | 129                         | 73            |

Table~42: Number~of~households~keeping~cattle~by~size~of~cattle~in~the~holding~by~location~of~household~-~2015

|               | Total Number                    |                    | Size of      | Cattle in the I   | Holding           |                       |
|---------------|---------------------------------|--------------------|--------------|-------------------|-------------------|-----------------------|
| District      | of Households<br>keeping Cattle | Less than 5 cattle | 5 - 9 cattle | 10 - 19<br>cattle | 20 - 49<br>cattle | 50 cattle<br>and over |
| TONGA         | 3310                            | 2029               | 782          | 376               | 109               | 14                    |
| Tongatapu     | 1693                            | 1057               | 362          | 204               | 61                | 9                     |
| Kolofo'ou     | 156                             | 99                 | 28           | 19                | 7                 | 3                     |
| Kolomotu'a    | 194                             | 132                | 30           | 22                | 10                | 0                     |
| Vaini         | 337                             | 235                | 54           | 39                | 8                 | 1                     |
| Tatakamotonga | 391                             | 226                | 87           | 54                | 20                | 4                     |
| Lapaha        | 263                             | 132                | 82           | 41                | 7                 | 1                     |
| Nukunuku      | 212                             | 143                | 47           | 17                | 5                 | 0                     |
| Kolovai       | 140                             | 90                 | 34           | 12                | 4                 | 0                     |
| Vava'u        | 1043                            | 619                | 282          | 110               | 29                | 3                     |
| Neiafu        | 421                             | 251                | 124          | 31                | 13                | 2                     |
| Pangaimotu    | 100                             | 41                 | 37           | 17                | 4                 | 1                     |
| Hahake        | 158                             | 102                | 34           | 20                | 2                 | 0                     |
| Leimatu'a     | 189                             | 100                | 51           | 30                | 8                 | 0                     |
| Hihifo        | 142                             | 99                 | 31           | 11                | 1                 | 0                     |
| Motu          | 33                              | 26                 | 5            | 1                 | 1                 | 0                     |
| Ha'apai       | 273                             | 156                | 78           | 30                | 9                 | 0                     |
| Pangai Hp     | 161                             | 93                 | 47           | 20                | 1                 | 0                     |
| Foa           | 70                              | 34                 | 22           | 9                 | 5                 | 0                     |
| Lulunga       | 13                              | 9                  | 3            | 0                 | 1                 | 0                     |
| Mu'omu'a      | 9                               | 6                  | 1            | 1                 | 1                 | 0                     |
| Ha'ano        | 6                               | 3                  | 3            | 0                 | 0                 | 0                     |
| 'Uiha         | 14                              | 11                 | 2            | 0                 | 1                 | 0                     |
| 'Eua          | 282                             | 181                | 57           | 32                | 10                | 2                     |
| 'Eua Motu'a   | 160                             | 104                | 31           | 19                | 4                 | 2                     |
| 'Eua Fo'ou    | 122                             | 77                 | 26           | 13                | 6                 | 0                     |
| Niuas         | 19                              | 16                 | 3            | 0                 | 0                 | 0                     |
| Niuatoputapu  | 6                               | 6                  | 0            | 0                 | 0                 | 0                     |
| Niuafo'ou     | 13                              | 10                 | 3            | 0                 | 0                 | 0                     |

Table 43: Number of cattle by size of cattle by location of household - 2015

|               | -         | Size of Cattle in the Holding |        |         |         |        |  |  |  |
|---------------|-----------|-------------------------------|--------|---------|---------|--------|--|--|--|
|               |           |                               |        |         |         | 50     |  |  |  |
|               | Total     |                               |        |         |         | cattle |  |  |  |
|               | Number    | Less than                     | 5 - 9  | 10 - 19 | 20 - 49 | and    |  |  |  |
| District      | of Cattle | 5 cattle                      | cattle | cattle  | cattle  | over   |  |  |  |
| Total         | 18,762    | 4,613                         | 5,099  | 4,982   | 2,934   | 1,134  |  |  |  |
| Tongatapu     | 9,899     | 2,351                         | 2,363  | 2,723   | 1,658   | 804    |  |  |  |
| Kolofo'ou     | 990       | 210                           | 179    | 241     | 201     | 159    |  |  |  |
| Kolomotu'a    | 1,047     | 286                           | 192    | 293     | 276     | 0      |  |  |  |
| Vaini         | 1,629     | 507                           | 334    | 508     | 213     | 67     |  |  |  |
| Tatakamotonga | 2,916     | 509                           | 575    | 738     | 596     | 498    |  |  |  |
| Lapaha        | 1,655     | 301                           | 559    | 561     | 154     | 80     |  |  |  |
| Nukunuku      | 985       | 324                           | 303    | 226     | 132     | 0      |  |  |  |
| Kolovai       | 677       | 214                           | 221    | 156     | 86      | 0      |  |  |  |
| Vava'u        | 5,712     | 1,481                         | 1,827  | 1,439   | 788     | 177    |  |  |  |
| Neiafu        | 2,269     | 607                           | 779    | 409     | 352     | 122    |  |  |  |
| Pangaimotu    | 688       | 92                            | 239    | 202     | 100     | 55     |  |  |  |
| Hahake        | 822       | 270                           | 224    | 281     | 47      | 0      |  |  |  |
| Leimatu'a     | 1,187     | 233                           | 337    | 388     | 229     | 0      |  |  |  |
| Hihifo        | 617       | 226                           | 212    | 142     | 37      | 0      |  |  |  |
| Motu          | 129       | 53                            | 36     | 17      | 23      | 0      |  |  |  |
| Ha'apai       | 1,547     | 341                           | 533    | 426     | 247     | 0      |  |  |  |
| Pangai Hp     | 841       | 210                           | 326    | 283     | 22      | 0      |  |  |  |
| Foa           | 503       | 70                            | 151    | 128     | 154     | 0      |  |  |  |
| Lulunga       | 65        | 18                            | 23     | 0       | 24      | 0      |  |  |  |
| Mu'omu'a      | 52        | 10                            | 5      | 15      | 22      | 0      |  |  |  |
| Ha'ano        | 23        | 5                             | 18     | 0       | 0       | 0      |  |  |  |
| 'Uiha         | 63        | 28                            | 10     | 0       | 25      | 0      |  |  |  |
| 'Eua          | 1,555     | 410                           | 357    | 394     | 241     | 153    |  |  |  |
| 'Eua Motu'a   | 925       | 237                           | 197    | 247     | 91      | 153    |  |  |  |
| 'Eua Fo'ou    | 630       | 173                           | 160    | 147     | 150     | 0      |  |  |  |
| Niuas         | 49        | 30                            | 19     | 0       | 0       | 0      |  |  |  |
| Niuatoputapu  | 7         | 7                             | 0      | 0       | 0       | 0      |  |  |  |
| Niuafo'ou     | 42        | 23                            | 19     | 0       | 0       | 0      |  |  |  |

Table~44: Number~of~households~keeping~pigs~by~size~of~pigs~by~location~of~household~-~2015

|               | Total        |             | Size of Pi | igs in the Ho | lding   |        |
|---------------|--------------|-------------|------------|---------------|---------|--------|
|               | Number of    |             |            |               |         | 50 pig |
|               | Households   | Less than 5 |            | 10 - 19       | 20 - 49 | and    |
| District      | keeping Pigs | pig         | 5 - 9 pig  | pig           | pig     | over   |
| Total         | 10,038       | 3,443       | 2,515      | 2,565         | 1,356   | 159    |
| Tongatapu     | 6,592        | 2,730       | 1,674      | 1,490         | 637     | 61     |
| Kolofo'ou     | 1,292        | 662         | 322        | 235           | 69      | 4      |
| Kolomotu'a    | 1,161        | 481         | 333        | 239           | 100     | 8      |
| Vaini         | 1,162        | 519         | 290        | 231           | 110     | 12     |
| Tatakamotonga | 847          | 321         | 193        | 219           | 102     | 12     |
| Lapaha        | 895          | 268         | 204        | 273           | 141     | 9      |
| Nukunuku      | 797          | 338         | 220        | 180           | 51      | 8      |
| Kolovai       | 438          | 141         | 112        | 113           | 64      | 8      |
| Vava'u        | 1,854        | 400         | 489        | 559           | 364     | 42     |
| Neiafu        | 655          | 136         | 185        | 225           | 101     | 8      |
| Pangaimotu    | 156          | 36          | 52         | 44            | 23      | 1      |
| Hahake        | 287          | 62          | 61         | 89            | 66      | 9      |
| Leimatu'a     | 339          | 79          | 87         | 92            | 72      | 9      |
| Hihifo        | 292          | 75          | 81         | 72            | 58      | 6      |
| Motu          | 125          | 12          | 23         | 37            | 44      | 9      |
| Ha'apai       | 818          | 171         | 192        | 277           | 148     | 30     |
| Pangai Hp     | 294          | 62          | 87         | 105           | 34      | 6      |
| Foa           | 169          | 41          | 42         | 60            | 21      | 5      |
| Lulunga       | 115          | 21          | 17         | 40            | 29      | 8      |
| Mu'omu'a      | 78           | 22          | 11         | 24            | 17      | 4      |
| Ha'ano        | 75           | 11          | 18         | 20            | 22      | 4      |
| 'Uiha         | 87           | 14          | 17         | 28            | 25      | 3      |
| 'Eua          | 553          | 107         | 125        | 174           | 132     | 15     |
| 'Eua Motu'a   | 310          | 55          | 61         | 104           | 81      | 9      |
| 'Eua Fo'ou    | 243          | 52          | 64         | 70            | 51      | 6      |
| Niuas         | 221          | 35          | 35         | 65            | 75      | 11     |
| Niuatoputapu  | 128          | 16          | 26         | 42            | 38      | 6      |
| Niuafo'ou     | 93           | 19          | 9          | 23            | 37      | 5      |

Table 45: Number of pigs, by size of pigs by location of household - 2015

| Tuble 13. Number of |           |           |           | Pigs in the H |         |        |
|---------------------|-----------|-----------|-----------|---------------|---------|--------|
|                     | Total     |           |           |               |         | 50 pig |
|                     | Number of | Less than |           | 10 - 19       | 20 - 49 | and    |
| District            | Pigs      | 5 pig     | 5 - 9 pig | pig           | pig     | over   |
| Total               | 110,310   | 7,549     | 17,290    | 34,846        | 38,376  | 12,249 |
| Tongatapu           | 60,047    | 5,787     | 11,421    | 19,932        | 17,927  | 4,980  |
| Kolofo'ou           | 8,845     | 1,315     | 2,173     | 3,077         | 1,928   | 352    |
| Kolomotu'a          | 10,177    | 1,032     | 2,263     | 3,137         | 2,880   | 865    |
| Vaini               | 10,201    | 1,143     | 1,951     | 3,121         | 3,164   | 822    |
| Tatakamotonga       | 8,768     | 632       | 1,354     | 2,963         | 2,913   | 906    |
| Lapaha              | 10,376    | 615       | 1,412     | 3,756         | 3,836   | 757    |
| Nukunuku            | 6,692     | 741       | 1,487     | 2,364         | 1,348   | 752    |
| Kolovai             | 4,988     | 309       | 781       | 1,514         | 1,858   | 526    |
| Vava'u              | 25,019    | 948       | 3,400     | 7,687         | 10,184  | 2,800  |
| Neiafu              | 8,001     | 328       | 1,299     | 3,058         | 2,794   | 522    |
| Pangaimotu          | 1,726     | 97        | 366       | 607           | 594     | 62     |
| Hahake              | 4,419     | 149       | 421       | 1,240         | 1,969   | 640    |
| Leimatu'a           | 4,661     | 175       | 594       | 1,265         | 2,002   | 625    |
| Hihifo              | 3,676     | 173       | 570       | 1,004         | 1,533   | 396    |
| Motu                | 2,536     | 26        | 150       | 513           | 1,292   | 555    |
| Ha'apai             | 11,749    | 447       | 1,375     | 3,865         | 4,101   | 1,961  |
| Pangai Hp           | 3,452     | 152       | 610       | 1,436         | 929     | 325    |
| Foa                 | 2,076     | 109       | 284       | 836           | 570     | 277    |
| Lulunga             | 2,289     | 61        | 120       | 579           | 850     | 679    |
| Mu'omu'a            | 1,198     | 60        | 87        | 350           | 479     | 222    |
| Ha'ano              | 1,248     | 31        | 140       | 262           | 578     | 237    |
| 'Uiha               | 1,486     | 34        | 134       | 402           | 695     | 221    |
| 'Eua                | 8,434     | 273       | 846       | 2,460         | 3,787   | 1,068  |
| 'Eua Motu'a         | 5,181     | 143       | 422       | 1,492         | 2,417   | 707    |
| 'Eua Fo'ou          | 3,253     | 130       | 424       | 968           | 1,370   | 361    |
| Niuas               | 5,061     | 94        | 248       | 902           | 2,377   | 1,440  |
| Niuatoputapu        | 2,341     | 44        | 189       | 575           | 1,199   | 334    |
| Niuafo'ou           | 2,720     | 50        | 59        | 327           | 1,178   | 1,106  |

Table 46: Number of households keeping horses by size of horses by location of household - 2015

| l'able 46: Number of h | Total      | _      |         | Horse in the |         |          |
|------------------------|------------|--------|---------|--------------|---------|----------|
|                        | Number of  |        | 3,20 01 |              | oidiiig |          |
|                        | Households | Less   |         |              |         |          |
|                        | keeping    | than 5 | 5 - 9   | 10 - 19      | 20 - 49 | 50 horse |
| District               | Horse      | horse  | horse   | horse        | horse   | and over |
| Total                  | 865        | 791    | 67      | 6            | 1       | 0        |
| Tongatapu              | 163        | 146    | 12      | 4            | 1       | 0        |
| Kolofo'ou              | 8          | 7      | 1       | 0            | 0       | 0        |
| Kolomotu'a             | 14         | 12     | 0       | 2            | 0       | 0        |
| Vaini                  | 31         | 29     | 2       | 0            | 0       | 0        |
| Tatakamotonga          | 41         | 34     | 6       | 1            | 0       | 0        |
| Lapaha                 | 30         | 27     | 2       | 0            | 1       | 0        |
| Nukunuku               | 22         | 20     | 1       | 1            | 0       | 0        |
| Kolovai                | 17         | 17     | 0       | 0            | 0       | 0        |
| Vava'u                 | 315        | 292    | 21      | 2            | 0       | 0        |
| Neiafu                 | 30         | 28     | 1       | 1            | 0       | 0        |
| Pangaimotu             | 29         | 25     | 4       | 0            | 0       | 0        |
| Hahake                 | 52         | 45     | 6       | 1            | 0       | 0        |
| Leimatu'a              | 76         | 72     | 4       | 0            | 0       | 0        |
| Hihifo                 | 96         | 90     | 6       | 0            | 0       | 0        |
| Motu                   | 32         | 32     | 0       | 0            | 0       | 0        |
| Ha'apai                | 166        | 142    | 24      | 0            | 0       | 0        |
| Pangai Hp              | 66         | 54     | 12      | 0            | 0       | 0        |
| Foa                    | 40         | 35     | 5       | 0            | 0       | 0        |
| Lulunga                | 1          | 1      | 0       | 0            | 0       | 0        |
| Mu'omu'a               | 26         | 21     | 5       | 0            | 0       | 0        |
| Ha'ano                 | 29         | 27     | 2       | 0            | 0       | 0        |
| 'Uiha                  | 4          | 4      | 0       | 0            | 0       | 0        |
| 'Eua                   | 128        | 120    | 8       | 0            | 0       | 0        |
| 'Eua Motu'a            | 83         | 78     | 5       | 0            | 0       | 0        |
| 'Eua Fo'ou             | 45         | 42     | 3       | 0            | 0       | 0        |
| Niuas                  | 93         | 91     | 2       | 0            | 0       | 0        |
| Niuatoputapu           | 41         | 40     | 1       | 0            | 0       | 0        |
| Niuafo'ou              | 52         | 51     | 1       | 0            | 0       | 0        |

Table 47: Number of horses by size of horses by location of household - 2015

| Table 47: Number of | <u> </u>  |             |       | rse in the H |         |       |
|---------------------|-----------|-------------|-------|--------------|---------|-------|
|                     |           |             |       |              |         | 50    |
|                     | Total     |             |       |              |         | horse |
|                     | Number of | Less than 5 | 5 - 9 | 10 - 19      | 20 - 49 | and   |
| District            | Horse     | horse       | horse | horse        | horse   | over  |
| Total               | 1,942     | 1,446       | 397   | 75           | 24      | 0     |
| Tongatapu           | 396       | 251         | 74    | 47           | 24      | 0     |
| Kolofo'ou           | 17        | 8           | 9     | 0            | 0       | 0     |
| Kolomotu'a          | 48        | 23          | 0     | 25           | 0       | 0     |
| Vaini               | 71        | 57          | 14    | 0            | 0       | 0     |
| Tatakamotonga       | 107       | 62          | 33    | 12           | 0       | 0     |
| Lapaha              | 76        | 42          | 10    | 0            | 24      | 0     |
| Nukunuku            | 51        | 33          | 8     | 10           | 0       | 0     |
| Kolovai             | 26        | 26          | 0     | 0            | 0       | 0     |
| Vava'u              | 690       | 535         | 127   | 28           | 0       | 0     |
| Neiafu              | 67        | 45          | 5     | 17           | 0       | 0     |
| Pangaimotu          | 76        | 53          | 23    | 0            | 0       | 0     |
| Hahake              | 125       | 79          | 35    | 11           | 0       | 0     |
| Leimatu'a           | 163       | 140         | 23    | 0            | 0       | 0     |
| Hihifo              | 212       | 171         | 41    | 0            | 0       | 0     |
| Motu                | 47        | 47          | 0     | 0            | 0       | 0     |
| Ha'apai             | 424       | 285         | 139   | 0            | 0       | 0     |
| Pangai Hp           | 195       | 124         | 71    | 0            | 0       | 0     |
| Foa                 | 100       | 71          | 29    | 0            | 0       | 0     |
| Lulunga             | 1         | 1           | 0     | 0            | 0       | 0     |
| Mu'omu'a            | 66        | 37          | 29    | 0            | 0       | 0     |
| Ha'ano              | 57        | 47          | 10    | 0            | 0       | 0     |
| 'Uiha               | 5         | 5           | 0     | 0            | 0       | 0     |
| 'Eua                | 261       | 215         | 46    | 0            | 0       | 0     |
| 'Eua Motu'a         | 178       | 147         | 31    | 0            | 0       | 0     |
| 'Eua Fo'ou          | 83        | 68          | 15    | 0            | 0       | 0     |
| Niuas               | 171       | 160         | 11    | 0            | 0       | 0     |
| Niuatoputapu        | 72        | 66          | 6     | 0            | 0       | 0     |
| Niuafo'ou           | 99        | 94          | 5     | 0            | 0       | 0     |

Table 48: Number of households keeping sheep by size by location of household - 2015

|               | Total Number  |        | Size of S | Sheep in the | Holding |          |
|---------------|---------------|--------|-----------|--------------|---------|----------|
|               | of Households | Less   |           |              |         | 50       |
|               | keeping       | than 5 | 5 - 9     | 10 - 19      | 20 - 49 | sheep    |
| District      | Sheep         | sheep  | sheep     | sheep        | sheep   | and over |
| Total         | 161           | 102    | 30        | 17           | 8       | 4        |
| Tongatapu     | 73            | 48     | 7         | 11           | 5       | 2        |
| Kolofo'ou     | 8             | 6      | 2         | 0            | 0       | 0        |
| Kolomotu'a    | 9             | 7      | 0         | 1            | 1       | 0        |
| Vaini         | 17            | 10     | 2         | 3            | 1       | 1        |
| Tatakamotonga | 14            | 8      | 3         | 1            | 1       | 1        |
| Lapaha        | 3             | 1      | 0         | 2            | 0       | 0        |
| Nukunuku      | 11            | 6      | 0         | 4            | 1       | 0        |
| Kolovai       | 11            | 10     | 0         | 0            | 1       | 0        |
| Vava'u        | 42            | 26     | 10        | 4            | 1       | 1        |
| Neiafu        | 16            | 7      | 7         | 2            | 0       | 0        |
| Pangaimotu    | 3             | 3      | 0         | 0            | 0       | 0        |
| Hahake        | 7             | 5      | 0         | 2            | 0       | 0        |
| Leimatu'a     | 9             | 6      | 1         | 0            | 1       | 1        |
| Hihifo        | 3             | 2      | 1         | 0            | 0       | 0        |
| Motu          | 4             | 3      | 1         | 0            | 0       | 0        |
| Ha'apai       | 4             | 4      | 0         | 0            | 0       | 0        |
| Pangai Hp     | 2             | 2      | 0         | 0            | 0       | 0        |
| Foa           | 0             | 0      | 0         | 0            | 0       | 0        |
| Lulunga       | 0             | 0      | 0         | 0            | 0       | 0        |
| Mu'omu'a      | 0             | 0      | 0         | 0            | 0       | 0        |
| Ha'ano        | 0             | 0      | 0         | 0            | 0       | 0        |
| 'Uiha         | 2             | 2      | 0         | 0            | 0       | 0        |
| 'Eua          | 38            | 22     | 12        | 1            | 2       | 1        |
| 'Eua Motu'a   | 20            | 11     | 5         | 1            | 2       | 1        |
| 'Eua Fo'ou    | 18            | 11     | 7         | 0            | 0       | 0        |
| Niuas         | 4             | 2      | 1         | 1            | 0       | 0        |
| Niuatoputapu  | 3             | 1      | 1         | 1            | 0       | 0        |
| Niuafo'ou     | 1             | 1      | 0         | 0            | 0       | 0        |

Table 49: Number of households keeping goats by size by location of household - 2015

|               |               | Size of Goat in the Holding |       |         |         |          |  |  |  |
|---------------|---------------|-----------------------------|-------|---------|---------|----------|--|--|--|
|               | Total Number  | Less                        |       |         |         |          |  |  |  |
|               | of Households | than 5                      | 5 - 9 | 10 - 19 | 20 - 49 | 50 goat  |  |  |  |
| District      | keeping Goat  | goat                        | goat  | goat    | goat    | and over |  |  |  |
| Total         | 405           | 301                         | 66    | 23      | 13      | 2        |  |  |  |
| Tongatapu     | 134           | 114                         | 11    | 7       | 2       | 0        |  |  |  |
| Kolofo'ou     | 20            | 20                          | 0     | 0       | 0       | 0        |  |  |  |
| Kolomotu'a    | 24            | 18                          | 4     | 1       | 1       | 0        |  |  |  |
| Vaini         | 30            | 24                          | 2     | 4       | 0       | 0        |  |  |  |
| Tatakamotonga | 16            | 15                          | 1     | 0       | 0       | 0        |  |  |  |
| Lapaha        | 9             | 8                           | 1     | 0       | 0       | 0        |  |  |  |
| Nukunuku      | 14            | 12                          | 1     | 1       | 0       | 0        |  |  |  |
| Kolovai       | 21            | 17                          | 2     | 1       | 1       | 0        |  |  |  |
| Vava'u        | 91            | 55                          | 21    | 7       | 6       | 2        |  |  |  |
| Neiafu        | 30            | 15                          | 11    | 1       | 1       | 2        |  |  |  |
| Pangaimotu    | 7             | 3                           | 4     | 0       | 0       | 0        |  |  |  |
| Hahake        | 14            | 11                          | 2     | 0       | 1       | 0        |  |  |  |
| Leimatu'a     | 11            | 10                          | 1     | 0       | 0       | 0        |  |  |  |
| Hihifo        | 9             | 5                           | 1     | 2       | 1       | 0        |  |  |  |
| Motu          | 20            | 11                          | 2     | 4       | 3       | 0        |  |  |  |
| Ha'apai       | 76            | 56                          | 16    | 3       | 1       | 0        |  |  |  |
| Pangai Hp     | 22            | 17                          | 4     | 0       | 1       | 0        |  |  |  |
| Foa           | 17            | 10                          | 6     | 1       | 0       | 0        |  |  |  |
| Lulunga       | 14            | 11                          | 3     | 0       | 0       | 0        |  |  |  |
| Mu'omu'a      | 0             | 0                           | 0     | 0       | 0       | 0        |  |  |  |
| Ha'ano        | 10            | 7                           | 1     | 2       | 0       | 0        |  |  |  |
| 'Uiha         | 13            | 11                          | 2     | 0       | 0       | 0        |  |  |  |
| 'Eua          | 81            | 62                          | 12    | 4       | 3       | 0        |  |  |  |
| 'Eua Motu'a   | 58            | 45                          | 8     | 2       | 3       | 0        |  |  |  |
| 'Eua Fo'ou    | 23            | 17                          | 4     | 2       | 0       | 0        |  |  |  |
| Niuas         | 23            | 14                          | 6     | 2       | 1       | 0        |  |  |  |
| Niuatoputapu  | 14            | 8                           | 3     | 2       | 1       | 0        |  |  |  |
| Niuafo'ou     | 9             | 6                           | 3     | 0       | 0       | 0        |  |  |  |

Table 50: Number of goats by size by location of household - 2015

| Table 50. Number of |         | Size of Goat in the Holding |       |         |         |          |  |  |  |
|---------------------|---------|-----------------------------|-------|---------|---------|----------|--|--|--|
|                     | Total   | Less                        |       |         |         |          |  |  |  |
|                     | Number  | than 5                      | 5 - 9 | 10 - 19 | 20 - 49 | 50 goat  |  |  |  |
| District            | of Goat | goat                        | goat  | goat    | goat    | and over |  |  |  |
| Total               | 1,744   | 593                         | 408   | 284     | 329     | 130      |  |  |  |
| Tongatapu           | 419     | 220                         | 73    | 81      | 45      | 0        |  |  |  |
| Kolofo'ou           | 32      | 32                          | 0     | 0       | 0       | 0        |  |  |  |
| Kolomotu'a          | 95      | 37                          | 26    | 10      | 22      | 0        |  |  |  |
| Vaini               | 100     | 43                          | 12    | 45      | 0       | 0        |  |  |  |
| Tatakamotonga       | 39      | 34                          | 5     | 0       | 0       | 0        |  |  |  |
| Lapaha              | 28      | 21                          | 7     | 0       | 0       | 0        |  |  |  |
| Nukunuku            | 46      | 22                          | 9     | 15      | 0       | 0        |  |  |  |
| Kolovai             | 79      | 31                          | 14    | 11      | 23      | 0        |  |  |  |
| Vava'u              | 613     | 107                         | 127   | 79      | 170     | 130      |  |  |  |
| Neiafu              | 259     | 25                          | 67    | 11      | 26      | 130      |  |  |  |
| Pangaimotu          | 25      | 3                           | 22    | 0       | 0       | 0        |  |  |  |
| Hahake              | 64      | 27                          | 12    | 0       | 25      | 0        |  |  |  |
| Leimatu'a           | 22      | 16                          | 6     | 0       | 0       | 0        |  |  |  |
| Hihifo              | 68      | 11                          | 5     | 22      | 30      | 0        |  |  |  |
| Motu                | 175     | 25                          | 15    | 46      | 89      | 0        |  |  |  |
| Ha'apai             | 269     | 108                         | 102   | 38      | 21      | 0        |  |  |  |
| Pangai Hp           | 80      | 31                          | 28    | 0       | 21      | 0        |  |  |  |
| Foa                 | 68      | 19                          | 33    | 16      | 0       | 0        |  |  |  |
| Lulunga             | 37      | 17                          | 20    | 0       | 0       | 0        |  |  |  |
| Mu'omu'a            | 0       | 0                           | 0     | 0       | 0       | 0        |  |  |  |
| Ha'ano              | 41      | 12                          | 7     | 22      | 0       | 0        |  |  |  |
| 'Uiha               | 43      | 29                          | 14    | 0       | 0       | 0        |  |  |  |
| 'Eua                | 329     | 128                         | 70    | 58      | 73      | 0        |  |  |  |
| 'Eua Motu'a         | 251     | 96                          | 46    | 36      | 73      | 0        |  |  |  |
| 'Eua Fo'ou          | 78      | 32                          | 24    | 22      | 0       | 0        |  |  |  |
| Niuas               | 114     | 30                          | 36    | 28      | 20      | 0        |  |  |  |
| Niuatoputapu        | 85      | 19                          | 18    | 28      | 20      | 0        |  |  |  |
| Niuafo'ou           | 29      | 11                          | 18    | 0       | 0       | 0        |  |  |  |

Table 51: Number of households keeping chickens by size by location of household - 2015

| rables 1: Number of | _             | Total Number Size of Chicken in the Holding |         |         |         |          |  |  |  |  |  |
|---------------------|---------------|---|---------|---------|---------|----------|--|--|--|--|--|
|                     | of Households | Less  |         |         |         | 50       |  |  |  |  |  |
|                     | keeping       | than 5                                      | 5 - 9   | 10 - 19 | 20 - 49 | chicken  |  |  |  |  |  |
| District            | Chicken       | chicken                                     | chicken | chicken | chicken | and over |  |  |  |  |  |
| Total               | 4,797         | 522   | 1,037   | 1,551   | 1,420   | 267      |  |  |  |  |  |
| Tongatapu           | 2,705         | 305   | 553     | 831     | 841     | 175      |  |  |  |  |  |
| Kolofo'ou           | 519           | 64  | 81      | 151     | 199     | 24       |  |  |  |  |  |
| Kolomotu'a          | 461           | 44  | 87      | 141     | 148     | 41       |  |  |  |  |  |
| Vaini               | 544           | 65  | 113     | 164     | 154     | 48       |  |  |  |  |  |
| Tatakamotonga       | 415           | 49  | 105     | 127     | 110     | 24       |  |  |  |  |  |
| Lapaha              | 326           | 34  | 76      | 122     | 84      | 10       |  |  |  |  |  |
| Nukunuku            | 268           | 36  | 56      | 70      | 87      | 19       |  |  |  |  |  |
| Kolovai             | 172           | 13  | 35      | 56      | 59      | 9        |  |  |  |  |  |
| Vava'u              | 1,020         | 104   | 247     | 342     | 283     | 44       |  |  |  |  |  |
| Neiafu              | 342           | 38  | 100     | 117     | 78      | 9        |  |  |  |  |  |
| Pangaimotu          | 84            | 6   | 21      | 28      | 23      | 6        |  |  |  |  |  |
| Hahake              | 182           | 19  | 34      | 59      | 53      | 17       |  |  |  |  |  |
| Leimatu'a           | 172           | 16  | 44      | 54      | 51      | 7        |  |  |  |  |  |
| Hihifo              | 166           | 23  | 35      | 59      | 45      | 4        |  |  |  |  |  |
| Motu                | 74            | 2   | 13      | 25      | 33      | 1        |  |  |  |  |  |
| Ha'apai             | 528           | 55  | 115     | 192     | 133     | 33       |  |  |  |  |  |
| Pangai Hp           | 174           | 26  | 32      | 58      | 46      | 12       |  |  |  |  |  |
| Foa                 | 111           | 10  | 31      | 49      | 19      | 2        |  |  |  |  |  |
| Lulunga             | 79            | 7   | 12      | 26      | 24      | 10       |  |  |  |  |  |
| Mu'omu'a            | 49            | 4   | 11      | 17      | 12      | 5        |  |  |  |  |  |
| Ha'ano              | 49            | 3   | 13      | 21      | 10      | 2        |  |  |  |  |  |
| 'Uiha               | 66            | 5   | 16      | 21      | 22      | 2        |  |  |  |  |  |
| 'Eua                | 338           | 36  | 82      | 115     | 98      | 7        |  |  |  |  |  |
| 'Eua Motu'a         | 180           | 15  | 48      | 70      | 43      | 4        |  |  |  |  |  |
| 'Eua Fo'ou          | 158           | 21  | 34      | 45      | 55      | 3        |  |  |  |  |  |
| Niuas               | 206           | 22  | 40      | 71      | 65      | 8        |  |  |  |  |  |
| Niuatoputapu        | 118           | 13  | 21      | 39      | 43      | 2        |  |  |  |  |  |
| Niuafo'ou           | 88            | 9   | 19      | 32      | 22      | 6        |  |  |  |  |  |

Table 52: Number of chickens by size by location of household - 2015

|               | Total   |         | Size of ( | Chicken in th | e Holding |          |
|---------------|---------|---------|-----------|---------------|-----------|----------|
|               | Number  | Less    |           |               |           | 50       |
|               | of      | than 5  | 5 - 9     | 10 - 19       | 20 - 49   | chicken  |
| District      | Chicken | chicken | chicken   | chicken       | chicken   | and over |
| Total         | 92,071  | 1,390   | 7,126     | 20,990        | 39,386    | 23,179   |
| Tongatapu     | 55,756  | 780     | 3,758     | 11,162        | 23,264    | 16,792   |
| Kolofo'ou     | 9,776   | 165     | 550       | 1,984         | 5,486     | 1,591    |
| Kolomotu'a    | 11,554  | 112     | 563       | 1,817         | 4,058     | 5,004    |
| Vaini         | 13,032  | 162     | 788       | 2,264         | 4,160     | 5,658    |
| Tatakamotonga | 7,450   | 126     | 728       | 1,745         | 3,192     | 1,659    |
| Lapaha        | 5,133   | 76      | 513       | 1,640         | 2,233     | 671      |
| Nukunuku      | 5,614   | 103     | 383       | 953           | 2,501     | 1,674    |
| Kolovai       | 3,197   | 36      | 233       | 759           | 1,634     | 535      |
| Vava'u        | 17,629  | 285     | 1,725     | 4,658         | 8,035     | 2,926    |
| Neiafu        | 5,137   | 110     | 704       | 1,573         | 2,125     | 625      |
| Pangaimotu    | 1,614   | 17      | 154       | 378           | 674       | 391      |
| Hahake        | 3,727   | 46      | 227       | 803           | 1,543     | 1,108    |
| Leimatu'a     | 3,034   | 45      | 288       | 724           | 1,500     | 477      |
| Hihifo        | 2,633   | 60      | 254       | 828           | 1,221     | 270      |
| Motu          | 1,484   | 7       | 98        | 352           | 972       | 55       |
| Ha'apai       | 9,805   | 158     | 808       | 2,622         | 3,825     | 2,392    |
| Pangai Hp     | 3,273   | 69      | 225       | 814           | 1,315     | 850      |
| Foa           | 1,495   | 32      | 214       | 625           | 499       | 125      |
| Lulunga       | 1,996   | 20      | 84        | 339           | 766       | 787      |
| Mu'omu'a      | 1,044   | 10      | 83        | 246           | 329       | 376      |
| Ha'ano        | 771     | 7       | 86        | 295           | 269       | 114      |
| 'Uiha         | 1,226   | 20      | 116       | 303           | 647       | 140      |
| 'Eua          | 5,170   | 104     | 548       | 1,553         | 2,499     | 466      |
| 'Eua Motu'a   | 2,868   | 47      | 326       | 981           | 1,198     | 316      |
| 'Eua Fo'ou    | 2,302   | 57      | 222       | 572           | 1,301     | 150      |
| Niuas         | 3,711   | 63      | 287       | 995           | 1,763     | 603      |
| Niuatoputapu  | 2,091   | 39      | 148       | 523           | 1,192     | 189      |
| Niuafo'ou     | 1,620   | 24      | 139       | 472           | 571       | 414      |

Table 53: Number of households keeping ducks by size by location of household - 2015

| Table 55: Number of | Total        |           |        | Duck in the |         |          |
|---------------------|--------------|-----------|--------|-------------|---------|----------|
|                     | Number of    |           | 0.200. |             |         |          |
|                     | Households   | Less than | 5 - 9  | 10 - 19     | 20 - 49 | 50 duck  |
| District            | keeping Duck | 5 duck    | duck   | duck        | duck    | and over |
| Total               | 322          | 175       | 83     | 35          | 20      | 9        |
| Tongatapu           | 287          | 151       | 73     | 34          | 20      | 9        |
| Kolofo'ou           | 38           | 19        | 14     | 4           | 1       | 0        |
| Kolomotu'a          | 47           | 33        | 5      | 3           | 4       | 2        |
| Vaini               | 50           | 29        | 9      | 7           | 4       | 1        |
| Tatakamotonga       | 49           | 23        | 17     | 5           | 2       | 2        |
| Lapaha              | 47           | 25        | 14     | 7           | 1       | 0        |
| Nukunuku            | 38           | 18        | 11     | 6           | 2       | 1        |
| Kolovai             | 18           | 4         | 3      | 2           | 6       | 3        |
| Vava'u              | 13           | 10        | 3      | 0           | 0       | 0        |
| Neiafu              | 3            | 2         | 1      | 0           | 0       | 0        |
| Pangaimotu          | 0            | 0         | 0      | 0           | 0       | 0        |
| Hahake              | 4            | 3         | 1      | 0           | 0       | 0        |
| Leimatu'a           | 3            | 2         | 1      | 0           | 0       | 0        |
| Hihifo              | 1            | 1         | 0      | 0           | 0       | 0        |
| Motu                | 2            | 2         | 0      | 0           | 0       | 0        |
| Ha'apai             | 6            | 5         | 1      | 0           | 0       | 0        |
| Pangai Hp           | 4            | 3         | 1      | 0           | 0       | 0        |
| Foa                 | 1            | 1         | 0      | 0           | 0       | 0        |
| Lulunga             | 0            | 0         | 0      | 0           | 0       | 0        |
| Mu'omu'a            | 1            | 1         | 0      | 0           | 0       | 0        |
| Ha'ano              | 0            | 0         | 0      | 0           | 0       | 0        |
| 'Uiha               | 0            | 0         | 0      | 0           | 0       | 0        |
| 'Eua                | 14           | 7         | 6      | 1           | 0       | 0        |
| 'Eua Motu'a         | 6            | 3         | 3      | 0           | 0       | 0        |
| 'Eua Fo'ou          | 8            | 4         | 3      | 1           | 0       | 0        |
| Niuas               | 2            | 2         | 0      | 0           | 0       | 0        |
| Niuatoputapu        | 0            | 0         | 0      | 0           | 0       | 0        |
| Niuafo'ou           | 2            | 2         | 0      | 0           | 0       | 0        |

Table 54: Number of ducks by size by location of household - 2015

|               |                            | Size of Duck in the Holding |               |                 |                 |                     |  |  |  |  |
|---------------|----------------------------|-----------------------------|---------------|-----------------|-----------------|---------------------|--|--|--|--|
| District      | Total<br>Number<br>of Duck | Less<br>than 5<br>duck      | 5 - 9<br>duck | 10 - 19<br>duck | 20 - 49<br>duck | 50 duck<br>and over |  |  |  |  |
| Total         | 2,705                      | 434                         | 529           | 449             | 525             | 768                 |  |  |  |  |
| Tongatapu     | 2,565                      | 378                         | 458           | 436             | 525             | 768                 |  |  |  |  |
| Kolofo'ou     | 217                        | 53                          | 92            | 50              | 22              | 0                   |  |  |  |  |
| Kolomotu'a    | 374                        | 82                          | 33            | 42              | 97              | 120                 |  |  |  |  |
| Vaini         | 422                        | 72                          | 53            | 83              | 114             | 100                 |  |  |  |  |
| Tatakamotonga | 405                        | 60                          | 107           | 59              | 57              | 122                 |  |  |  |  |
| Lapaha        | 247                        | 51                          | 89            | 87              | 20              | 0                   |  |  |  |  |
| Nukunuku      | 407                        | 48                          | 63            | 79              | 57              | 160                 |  |  |  |  |
| Kolovai       | 493                        | 12                          | 21            | 36              | 158             | 266                 |  |  |  |  |
| Vava'u        | 39                         | 18                          | 21            | 0               | 0               | 0                   |  |  |  |  |
| Neiafu        | 11                         | 3                           | 8             | 0               | 0               | 0                   |  |  |  |  |
| Pangaimotu    | 0                          | 0                           | 0             | 0               | 0               | 0                   |  |  |  |  |
| Hahake        | 12                         | 5                           | 7             | 0               | 0               | 0                   |  |  |  |  |
| Leimatu'a     | 11                         | 5                           | 6             | 0               | 0               | 0                   |  |  |  |  |
| Hihifo        | 1                          | 1                           | 0             | 0               | 0               | 0                   |  |  |  |  |
| Motu          | 4                          | 4                           | 0             | 0               | 0               | 0                   |  |  |  |  |
| Ha'apai       | 21                         | 14                          | 7             | 0               | 0               | 0                   |  |  |  |  |
| Pangai Hp     | 15                         | 8                           | 7             | 0               | 0               | 0                   |  |  |  |  |
| Foa           | 4                          | 4                           | 0             | 0               | 0               | 0                   |  |  |  |  |
| Lulunga       | 0                          | 0                           | 0             | 0               | 0               | 0                   |  |  |  |  |
| Mu'omu'a      | 2                          | 2                           | 0             | 0               | 0               | 0                   |  |  |  |  |
| Ha'ano        | 0                          | 0                           | 0             | 0               | 0               | 0                   |  |  |  |  |
| 'Uiha         | 0                          | 0                           | 0             | 0               | 0               | 0                   |  |  |  |  |
| 'Eua          | 77                         | 21                          | 43            | 13              | 0               | 0                   |  |  |  |  |
| 'Eua Motu'a   | 30                         | 11                          | 19            | 0               | 0               | 0                   |  |  |  |  |
| 'Eua Fo'ou    | 47                         | 10                          | 24            | 13              | 0               | 0                   |  |  |  |  |
| Niuas         | 3                          | 3                           | 0             | 0               | 0               | 0                   |  |  |  |  |
| Niuatoputapu  | 0                          | 0                           | 0             | 0               | 0               | 0                   |  |  |  |  |
| Niuafo'ou     | 3                          | 3                           | 0             | 0               | 0               | 0                   |  |  |  |  |

Table 55: Number of each type of livestock species dispose for consumption -2015

|               |        |             |             |       |      | Livesto | ock    |        |        |       |       |          |
|---------------|--------|-------------|-------------|-------|------|---------|--------|--------|--------|-------|-------|----------|
| District      | Total  | Beef cattle | Milk cattle | Pigs  | Boar | Sow     | Piglet | Weaner | Barrow | Sheep | Goats | Chickens |
| TONGA         | 35,392 | 537         | 17          | 1,016 | 79   | 345     | 7,240  | 13,423 | 1,406  | 52    | 255   | 11,022   |
| Tongatapu     | 16,480 | 257         | 13          | 1,005 | 44   | 90      | 1,344  | 8,790  | 172    | 21    | 20    | 4,724    |
| Kolofo'ou     | 3,223  | 22          | -           | 263   | 14   | 14      | 118    | 1,762  | 44     | -     | 1     | 985      |
| Kolomotu'a    | 1,688  | 30          | 1           | 53    | 1    | 2       | 25     | 1,060  | 33     | -     | 5     | 478      |
| Vaini         | 4,799  | 57          | 12          | 453   | 8    | 26      | 472    | 2,100  | 35     | 12    | 13    | 1,611    |
| Tatakamotonga | 1,896  | 55          | -           | 5     | 1    | 17      | 13     | 1,077  | 12     | 3     | -     | 713      |
| Lapaha        | 2,478  | 75          | -           | 87    | 5    | 22      | 231    | 1,752  | 29     | -     | -     | 277      |
| Nukunuku      | 1,785  | 16          | -           | 144   | 15   | 6       | 158    | 902    | 13     | 6     | -     | 525      |
| Kolovai       | 611    | 2           | -           | -     | -    | 3       | 327    | 137    | 6      | -     | 1     | 135      |
| Vava'u        | 7,802  | 92          | 2           | 4     | 9    | 36      | 2,222  | 2,755  | 122    | 14    | 11    | 2,535    |
| Neiafu        | 1,358  | 20          | 2           | -     | -    | 9       | 827    | 7      | 25     | 2     | 2     | 464      |
| Pangaimotu    | 1,192  | 18          | -           | -     | -    | 1       | 27     | 977    | 2      | -     | -     | 167      |
| Hahake        | 1,440  | 23          | -           | 2     | 1    | 12      | 448    | 379    | 33     | -     | 8     | 534      |
| Leimatu'a     | 2,040  | 22          | -           | 2     | 8    | 10      | 293    | 1,130  | 14     | 12    | -     | 549      |
| Hihifo        | 973    | 6           | -           | -     | -    | 1       | 252    | 236    | 31     | -     | -     | 447      |
| Motu          | 799    | 3           | -           | -     | -    | 3       | 375    | 26     | 17     | -     | 1     | 374      |
| Ha'apai       | 4,442  | 124         | 2           | -     | 12   | 170     | 1,054  | 1,166  | 1,024  | -     | 182   | 708      |
| Pangai Hp     | 979    | 11          | 2           | -     | 7    | 6       | 467    | 3      | 23     | -     | 1     | 459      |
| Foa           | 2,120  | 110         | -           | -     | -    | 130     | 36     | 953    | 701    | -     | 120   | 70       |
| Lulunga       | 439    | 1           | -           | -     | 5    | 2       | 156    | 38     | 176    | -     | 1     | 60       |
| Mu'omu'a      | 209    | -           | -           | -     | -    | -       | 179    | 2      | 8      | -     | -     | 20       |
| Ha'ano        | 367    | -           | -           | -     | -    | 32      | -      | 170    | 105    | -     | 60    | -        |
| Uiha          | 328    | 2           | -           | -     | -    | -       | 216    | -      | 11     | -     | -     | 99       |
| 'Eua          | 2,424  | 64          | -           | -     | 9    | 18      | 1,185  | 353    | 24     | 15    | 41    | 715      |
| 'Eua Motu'a   | 1,898  | 59          | -           | -     | 9    | 16      | 1,083  | 18     | 21     | 5     | 38    | 649      |
| 'Eua Fo'ou    | 526    | 5           | -           | -     | -    | 2       | 102    | 335    | 3      | 10    | 3     | 66       |
| Niuas         | 4,244  | -           | -           | 7     | 5    | 31      | 1,435  | 359    | 64     | 2     | 1     | 2,340    |
| Niuatoputapu  | 1,125  | -           | -           | 7     | 2    | 8       | 723    | 1      | 22     | 2     | -     | 360      |
| Niuafo'ou     | 3,119  | -           | -           | -     | 3    | 23      | 712    | 358    | 42     | -     | 1     | 1,980    |

Table 56: Number of each type of livestock species dispose for social obligations - 2015

|               |        |             |             |       |      | Livestock |        |        |        |       |       |          |
|---------------|--------|-------------|-------------|-------|------|-----------|--------|--------|--------|-------|-------|----------|
| District      | Total  | Beef cattle | Milk cattle | Pigs  | Boar | Sow       | Piglet | Weaner | Barrow | Sheep | Goats | Chickens |
| TONGA         | 56,803 | 2,415       | 66          | 1,752 | 276  | 768       | 13,868 | 24,519 | 3,641  | 66    | 252   | 9,180    |
| Tongatapu     | 26,759 | 1,034       | 43          | 1,705 | 149  | 423       | 2,344  | 16,004 | 1,410  | 20    | 33    | 3,594    |
| Kolofo'ou     | 3,951  | 102         | 1           | 391   | 51   | 50        | 97     | 2,466  | 262    | -     | -     | 531      |
| Kolomotu'a    | 3,655  | 104         | 5           | 136   | 12   | 30        | 71     | 2,644  | 223    | -     | 2     | 428      |
| Vaini         | 7,413  | 238         | 36          | 785   | 22   | 81        | 803    | 3,740  | 343    | 12    | 26    | 1,327    |
| Tatakamotonga | 3,702  | 254         | 1           | -     | 9    | 104       | 26     | 2,644  | 155    | 8     | -     | 501      |
| Lapaha        | 4,054  | 230         | -           | 163   | 28   | 95        | 304    | 2,803  | 159    | -     | -     | 272      |
| Nukunuku      | 2,840  | 75          | -           | 230   | 24   | 57        | 281    | 1,514  | 199    | -     | -     | 460      |
| Kolovai       | 1,144  | 31          | -           | -     | 3    | 6         | 762    | 193    | 69     | -     | 5     | 75       |
| Vava'u        | 15,668 | 949         | 17          | 17    | 64   | 133       | 5,504  | 6,071  | 800    | 16    | 42    | 2,055    |
| Neiafu        | 3,021  | 277         | 17          | 10    | 20   | 24        | 1,606  | 476    | 155    | 3     | 41    | 392      |
| Pangaimotu    | 2,456  | 101         | -           | -     | 18   | 24        | 336    | 1,824  | 109    | -     | 1     | 43       |
| Hahake        | 2,671  | 249         | -           | 2     | 9    | 19        | 1,219  | 691    | 137    | 13    | -     | 332      |
| Leimatu'a     | 3,244  | 176         | -           | 2     | 17   | 53        | 696    | 1,979  | 116    | -     | -     | 205      |
| Hihifo        | 2,619  | 139         | -           | 3     | -    | 10        | 795    | 1,068  | 166    | -     | -     | 438      |
| Motu          | 1,657  | 7           | -           | -     | -    | 3         | 852    | 33     | 117    | -     | -     | 645      |
| Ha'apai       | 5,670  | 237         | 6           | -     | 38   | 134       | 1,962  | 1,534  | 1,088  | -     | 130   | 541      |
| Pangai Hp     | 1,378  | 80          | 6           | -     | 5    | 3         | 931    | 21     | 81     | -     | 10    | 241      |
| Foa           | 1,288  | 122         | -           | -     | -    | 64        | 34     | 526    | 378    | -     | 60    | 104      |
| Lulunga       | 830    | -           | -           | -     | 31   | 3         | 225    | 351    | 200    | -     | -     | 20       |
| Mu'omu'a      | 431    | 1           | -           | -     | 2    | -         | 369    | 5      | 21     | -     | -     | 33       |
| Ha'ano        | 1,242  | 30          | -           | -     | -    | 64        | -      | 624    | 394    | -     | 60    | 70       |
| Uiha          | 501    | 4           | -           | -     | -    | -         | 403    | 7      | 14     | -     | -     | 73       |
| 'Eua          | 3,715  | 191         | -           | -     | 8    | 23        | 1,826  | 668    | 199    | 30    | 38    | 732      |
| 'Eua Motu'a   | 2,704  | 159         | -           | -     | 8    | 10        | 1,655  | 18     | 147    | 27    | 33    | 647      |
| 'Eua Fo'ou    | 1,011  | 32          | -           | -     | -    | 13        | 171    | 650    | 52     | 3     | 5     | 85       |
| Niuas         | 4,991  | 4           | -           | 30    | 17   | 55        | 2,232  | 242    | 144    | -     | 9     | 2,258    |
| Niuatoputapu  | 1,475  | -           | -           | 30    | 2    | 3         | 1,024  | 4      | 46     | -     | 8     | 358      |
| Niuafo'ou     | 3,516  | 4           | -           | -     | 15   | 52        | 1,208  | 238    | 98     | -     | 1     | 1,900    |

Table 57: Number of each type of livestock species sold - 2015

|               |        |             |                |      | Live | stock code - I | No.    |        |        |       |       |          |
|---------------|--------|-------------|----------------|------|------|----------------|--------|--------|--------|-------|-------|----------|
| District      | Total  | Beef cattle | Milk<br>cattle | Pigs | Boar | Sow            | Piglet | Weaner | Barrow | Sheep | Goats | Chickens |
| TONGA         | 14,810 | 943         | 31             | 538  | 88   | 245            | 4,040  | 7,111  | 869    | 38    | 56    | 851      |
| Tongatapu     | 8,492  | 624         | 25             | 525  | 66   | 174            | 709    | 5,557  | 498    | 28    | 20    | 266      |
| Kolofo'ou     | 1,389  | 28          | -              | 165  | 23   | 27             | 113    | 895    | 96     | -     | 7     | 35       |
| Kolomotu'a    | 1,060  | 67          | 11             | -    | 2    | 12             | 105    | 747    | 88     | _     | 9     | 19       |
| Vaini         | 2,360  | 155         | 12             | 228  | 17   | 37             | 157    | 1,567  | 95     | 7     | -     | 85       |
| Tatakamotonga | 1,209  | 198         | -              | -    | 3    | 24             | 17     | 826    | 89     | 21    | 1     | 30       |
| Lapaha        | 1,336  | 105         | 2              | 118  | 5    | 17             | 146    | 903    | 40     | -     | _     | -        |
| Nukunuku      | 954    | 54          | -              | 14   | 16   | 53             | 91     | 573    | 76     | _     | _     | 77       |
| Kolovai       | 184    | 17          | _              | -    | -    | 4              | 80     | 46     | 14     | _     | 3     | 20       |
| Vava'u        | 3,327  | 211         | 2              | 13   | 9    | 48             | 1,479  | 912    | 161    | 6     | 3     | 483      |
| Neiafu        | 369    | 62          | 2              | -    | -    | 7              | 162    | 40     | 16     | -     | -     | 80       |
| Pangaimotu    | 123    | 13          | -              | _    | _    | 3              | 33     | 72     | 2      | _     | _     | -        |
| Hahake        | 1,129  | 68          | _              | 10   | 7    | 22             | 503    | 293    | 43     | _     | 2     | 181      |
| Leimatu'a     | 689    | 48          | _              | -    | 2    | 7              | 259    | 311    | 25     | 6     | 1     | 30       |
| Hihifo        | 376    | 17          | _              | 3    | _    | 6              | 130    | 187    | 23     | -     | _     | 10       |
| Motu          | 641    | 3           | _              | -    | _    | 3              | 392    | 9      | 52     | _     | _     | 182      |
| Ha'apai       | 951    | 60          | 2              | _    | 6    | 7              | 510    | 208    | 113    | _     | 13    | 32       |
| Pangai Hp     | 418    | 18          | 2              | _    | 6    | 2              | 345    | 6      | 18     | _     | 6     | 15       |
| Foa           | 207    | 41          | -              | -    | -    | 5              | 7      | 110    | 41     | _     | 3     | -        |
| Lulunga       | 113    | -<br>-      | -              | -    | _    | -              | 22     | 71     | 16     | _     | 4     | _        |
| Mu'omu'a      | 72     | -           | -              | -    | _    | _              | 67     | -      | 5      | _     | -     | _        |
| Ha'ano        | 24     | _           | -              | -    | -    | -              | -      | 16     | 8      | _     | _     | -        |
| Uiha          | 117    | 1           | -              | -    | _    | _              | 69     | 5      | 25     | _     | _     | 17       |
| 'Eua          | 1,303  | 48          | 2              | -    | 2    | 1              | 714    | 391    | 55     | 4     | 20    | 66       |
| 'Eua Motu'a   | 866    | 48          | 2              | -    | 2    | 1              | 669    | 14     | 40     | 4     | 20    | 66       |
| 'Eua Fo'ou    | 437    | -           | -              | -    | -    | -              | 45     | 377    | 15     | _     | -     | -        |
| Niuas         | 737    | -           | -              | -    | 5    | 15             | 628    | 43     | 42     | _     | -     | 4        |
| Niuatoputapu  | 333    | -           | -              | -    | -    | 1              | 315    | 2      | 14     | -     | -     | 1        |
| Niuafo'ou     | 404    | _           | _              | _    | 5    | 14             | 313    | 41     | 28     | _     | _     | 3        |

Table 58: Value in Tongan pa'anga of each type of livestock species sold - 2015

|               |           |             |             |        |        | Livestock code - | Value   |         |         |        |       |          |
|---------------|-----------|-------------|-------------|--------|--------|------------------|---------|---------|---------|--------|-------|----------|
| District      | Total     | Beef cattle | Milk cattle | Pigs   | Boar   | Sow              | Piglet  | Weaner  | Barrow  | Sheep  | Goats | Chickens |
| TONGA         | 3,219,978 | 1,109,885   | 45,300      | 94,350 | 48,460 | 120,760          | 398,711 | 756,200 | 588,990 | 42,250 | 7,740 | 7,332    |
| Tongatapu     | 2,083,801 | 767,800     | 39,900      | 81,230 | 33,560 | 90,670           | 65,901  | 617,100 | 341,290 | 41,900 | 1,640 | 2,810    |
| Kolofo'ou     | 310,630   | 39,900      | -           | 28,750 | 11,610 | 24,700           | 11,610  | 110,730 | 82,300  | -      | 690   | 340      |
| Kolomotu'a    | 266,131   | 132,700     | 14,000      | -      | 1,100  | 5,450            | 10,461  | 61,520  | 40,550  | -      | 150   | 200      |
| Vaini         | 532,340   | 227,700     | 22,100      | 26,600 | 8,330  | 16,800           | 10,860  | 154,560 | 63,740  | 800    | -     | 850      |
| Tatakamotonga | 376,640   | 167,500     | -           | -      | 1,600  | 9,320            | 1,700   | 116,420 | 38,500  | 41,100 | 200   | 300      |
| Lapaha        | 301,940   | 110,600     | 3,800       | 22,590 | 4,020  | 11,150           | 14,350  | 90,880  | 44,550  | -      | -     | -        |
| Nukunuku      | 248,970   | 70,600      | -           | 3,290  | 6,900  | 20,850           | 8,520   | 78,140  | 59,650  | -      | -     | 1,020    |
| Kolovai       | 47,150    | 18,800      | -           | -      | -      | 2,400            | 8,400   | 4,850   | 12,000  | -      | 600   | 100      |
| Vava'u        | 641,580   | 234,700     | 2,100       | 13,120 | 11,200 | 20,440           | 145,870 | 94,860  | 115,600 | -      | 400   | 3,290    |
| Neiafu        | 102,450   | 67,600      | 2,100       | -      | -      | 2,320            | 14,970  | 3,310   | 11,750  | -      | -     | 400      |
| Pangaimotu    | 27,120    | 18,100      | -           | -      | -      | 1,100            | 3,300   | 3,820   | 800     | -      | -     | -        |
| Hahake        | 227,430   | 77,700      | -           | 13,000 | 10,500 | 9,420            | 45,680  | 35,510  | 34,200  | -      | 200   | 1,220    |
| Leimatu'a     | 129,570   | 48,800      | -           | -      | 700    | 2,100            | 26,080  | 34,540  | 16,950  | -      | 200   | 200      |
| Hihifo        | 72,410    | 19,500      | -           | 120    | -      | 4,600            | 15,690  | 16,550  | 15,800  | -      | -     | 150      |
| Motu          | 82,600    | 3,000       | -           | -      | -      | 900              | 40,150  | 1,130   | 36,100  | -      | -     | 1,320    |
| Ha'apai       | 208,497   | 57,585      | 2,000       | -      | 400    | 2,650            | 56,780  | 27,980  | 58,300  | -      | 2,600 | 202      |
| Pangai Hp     | 59,892    | 12,200      | 2,000       | -      | 400    | 300              | 33,170  | 480     | 10,500  | -      | 700   | 142      |
| Foa           | 89,885    | 43,385      | -           | -      | -      | 2,350            | 700     | 17,650  | 24,300  | -      | 1,500 | -        |
| Lulunga       | 26,300    | -           | -           | -      | -      | -                | 2,200   | 7,100   | 16,600  | -      | 400   | -        |
| Mu'omu'a      | 9,700     | -           | -           | -      | -      | -                | 6,700   | -       | 3,000   | -      | -     | -        |
| Ha'ano        | 3,600     | -           | -           | -      | -      | -                | -       | 2,400   | 1,200   | -      | -     | -        |
| Uiha          | 19,120    | 2,000       | -           | -      | -      | -                | 14,010  | 350     | 2,700   | -      | -     | 60       |
| 'Eua          | 180,670   | 49,800      | 1,300       | -      | 1,800  | 800              | 67,500  | 11,120  | 44,300  | 350    | 3,100 | 600      |
| 'Eua Motu'a   | 163,100   | 49,800      | 1,300       | -      | 1,800  | 800              | 63,800  | 1,850   | 39,700  | 350    | 3,100 | 600      |
| 'Eua Fo'ou    | 17,570    | -           | -           | -      | -      | -                | 3,700   | 9,270   | 4,600   | -      | -     | -        |
| Niuas         | 105,430   | -           | -           | -      | 1,500  | 6,200            | 62,660  | 5,140   | 29,500  | -      | -     | 430      |
| Niuatoputapu  | 48,660    | -           | -           | -      | -      | 3,000            | 31,360  | 400     | 13,500  | -      | -     | 400      |
| Niuafo'ou     | 56,770    | -           | -           | _      | 1,500  | 3,200            | 31,300  | 4,740   | 16,000  | -      | -     | 30       |

Table 59: Number of each livestock species lost - 2015

|                           |                | Livestock code - No. |             |           |          |            |             |              |           |        |         |            |  |  |  |
|---------------------------|----------------|----------------------|-------------|-----------|----------|------------|-------------|--------------|-----------|--------|---------|------------|--|--|--|
| District                  | Total          | Beef cattle          | Milk cattle | Pigs      | Boar     | Sow        | Piglet      | Weaner       | Barrow    | Sheep  | Goats   | Chicken    |  |  |  |
| TONGA                     | 23,800         | 534                  | 21          | 943       | 274      | 2,020      | 7,153       | 9,315        | 790       | 119    | 75      | 2,556      |  |  |  |
| Tongatapu                 | 13,275         | 368                  | 16          | 925       | 205      | 1,445      | 1,891       | 6,294        | 468       | 111    | 19      | 1,533      |  |  |  |
| Kolofo'ou                 | 1,953          | 25                   | 4           | 209       | 25       | 156        | 308         | 785          | 78        | 36     | 6       | 321        |  |  |  |
| Kolomotu'a                | 1,386          | 33                   | 1           | 19        | 17       | 91         | 240         | 807          | 56        | 18     | 11      | 93         |  |  |  |
| Vaini                     | 3,487          | 68                   | 4           | 412       | 94       | 337        | 381         | 1,617        | 89        | 16     | 1       | 468        |  |  |  |
| Tatakamotonga             | 1,919          | 103                  | 2           | -         | 22       | 324        | 220         | 1,063        | 54        | 40     | 1       | 90         |  |  |  |
| Lapaha<br>Nukunuku        | 3,226<br>1,049 | 86<br>24             | 4<br>1      | 244<br>41 | 21<br>22 | 380<br>115 | 509<br>119  | 1,458<br>534 | 139<br>36 | -<br>1 | -       | 385<br>156 |  |  |  |
| Kolovai                   | 255            | 29                   | -           | -         | 4        | 42         | 114         | 30           | 16        | -      | -       | 20         |  |  |  |
| Vava'u                    | 6,063          | 93                   | 4           | 11        | 35       | 360        | 2,691       | 2,068        | 176       | 4      | 16      | 605        |  |  |  |
| Neiafu<br>Pangaimotu      | 694<br>394     | 28<br>11             | 4 -         | -         | 2 -      | 25<br>10   | 453<br>67   | 96<br>292    | 12<br>2   | -      | -       | 74<br>12   |  |  |  |
| Hahake<br>Leimatu'a       | 1,633<br>1,761 | 21<br>17             | -           | 9         | 9<br>24  | 114<br>58  | 674<br>686  | 572<br>685   | 51<br>66  | 4 -    | -       | 179<br>225 |  |  |  |
| Hihifo                    | 1,291          | 9                    | -           | 2         | -        | 118        | 634         | 412          | 40        | -      | -       | 76         |  |  |  |
| Motu                      | 290            | 7                    | -           | -         | -        | 35         | 177         | 11           | 5         | -      | 16      | 39         |  |  |  |
| Ha'apai<br>Pangai Hp      | 1,721<br>595   | 58<br>8              | 1<br>1      | -         | 23<br>19 | 112<br>46  | 541<br>374  | 642<br>21    | 98<br>7   |        | 13<br>- | 233<br>119 |  |  |  |
| Foa                       | 618            | 41                   | -           | -         | -        | 50         | 40          | 342          | 49        | -      | 12      | 84         |  |  |  |
| Lulunga                   | 124            | -                    | -           | -         | 4        | 1          | 21          | 94           | 4         | -      | -       | -          |  |  |  |
| Mu'omu'a                  | 28             | -                    | -           | -         | -        | 3          | 20          | 4            | 1         | -      | -       | -          |  |  |  |
| Ha'ano                    | 281            | 9                    | -           | -         | -        | 11         | 12          | 181          | 37        | -      | 1       | 30         |  |  |  |
| Uiha                      | 75             | -                    | -           | -         | -        | 1          | 74          | -            | -         | -      | -       | -          |  |  |  |
| 'Eua                      | 1,231          | 15                   | -           | -         | 10       | 65         | 803         | 199          | 33        | 4      | 26      | 76         |  |  |  |
| 'Eua Motu'a               | 1,007          | 15                   | -           | -         | 8        | 63         | 776         | 16           | 25        | 2      | 26      | 76         |  |  |  |
| Eua Fo'ou<br>Niuas        | 224<br>1,510   | -<br>-               | -<br>-      | -<br>7    | 2<br>1   | 2<br>38    | 27<br>1,227 | 183<br>112   | 8<br>15   | 2 -    | -<br>1  | -<br>109   |  |  |  |
| Niuatoputapu<br>Niuafo'ou | 1,123<br>387   | -<br>-               | -           | 7         | 1 -      | 36<br>2    | 972<br>255  | -<br>112     | 7<br>8    | -      | 1<br>-  | 99<br>10   |  |  |  |

Table 60: Value in Tongan pa'anga of each livestock species lost - 2015

|               | Livestock code - Value |             |             |         |         |           |         |           |         |        |        |          |
|---------------|------------------------|-------------|-------------|---------|---------|-----------|---------|-----------|---------|--------|--------|----------|
| District      | Total                  | Beef cattle | Milk cattle | Pigs    | Boar    | Sow       | Piglet  | Weaner    | Barrow  | Sheep  | Goats  | Chickens |
| TONGA         | 4,380,002              | 724,749     | 29,700      | 196,810 | 116,743 | 1,037,280 | 698,415 | 1,059,960 | 456,482 | 18,702 | 11,470 | 29,691   |
| Tongatapu     | 2,871,422              | 524,699     | 24,700      | 185,510 | 88,553  | 785,000   | 163,025 | 778,080   | 281,602 | 18,222 | 1,920  | 20,111   |
| Kolofo'ou     | 376,525                | 32,100      | 5,000       | 46,160  | 13,850  | 88,190    | 25,560  | 102,550   | 54,850  | 4,160  | 1,120  | 2,985    |
| Kolomotu'a    | 230,106                | 38,300      | 2,000       | 1,170   | 10,103  | 49,980    | 17,990  | 79,600    | 26,500  | 2,700  | 550    | 1,213    |
| Vaini         | 703,342                | 97,800      | 7,400       | 72,620  | 26,350  | 171,320   | 31,930  | 231,600   | 55,802  | 3,200  | 100    | 5,220    |
| Tatakamotonga | 565,070                | 166,480     | 4,300       | -       | 9,650   | 186,500   | 19,420  | 127,720   | 41,600  | 8,000  | 150    | 1,250    |
| Lapaha        | 670,468                | 117,100     | 5,000       | 53,910  | 10,600  | 199,610   | 46,530  | 169,130   | 61,300  | -      | -      | 7,288    |
| Nukunuku      | 229,182                | 26,100      | 1,000       | 11,650  | 12,700  | 71,650    | 9,285   | 64,830    | 29,900  | 162    | -      | 1,905    |
| Kolovai       | 96,729                 | 46,819      | -           | -       | 5,300   | 17,750    | 12,310  | 2,650     | 11,650  | -      | -      | 250      |
| Vava'u        | 851,720                | 93,950      | 3,500       | 10,600  | 12,260  | 167,440   | 284,920 | 194,300   | 77,580  | 320    | 1,600  | 5,250    |
| Neiafu        | 104,120                | 27,850      | 3,500       | -       | 2,260   | 10,600    | 44,300  | 8,550     | 6,100   | -      | -      | 960      |
| Pangaimotu    | 41,670                 | 6,900       | -           | -       | -       | 5,020     | 5,060   | 24,460    | 200     | -      | -      | 30       |
| Hahake        | 264,780                | 27,100      | -           | 10,500  | 5,700   | 60,830    | 67,570  | 58,920    | 31,680  | 320    | -      | 2,160    |
| Leimatu'a     | 211,115                | 16,700      | -           | -       | 4,300   | 27,500    | 77,760  | 60,630    | 23,000  | -      | -      | 1,225    |
| Hihifo        | 178,205                | 8,400       | -           | 100     | -       | 48,850    | 69,170  | 38,440    | 12,600  | -      | -      | 645      |
| Motu          | 51,830                 | 7,000       | -           | -       | -       | 14,640    | 21,060  | 3,300     | 4,000   | -      | 1,600  | 230      |
| Ha'apai       | 348,230                | 91,800      | 1,500       | -       | 11,530  | 47,140    | 51,030  | 59,210    | 79,000  | -      | 4,850  | 2,170    |
| Pangai Hp     | 89,070                 | 16,700      | 1,500       | -       | 9,930   | 15,690    | 35,710  | 1,960     | 6,500   | -      | -      | 1,080    |
| Foa           | 166,110                | 62,300      | -           | -       | -       | 24,450    | 3,820   | 29,750    | 40,600  | -      | 4,350  | 840      |
| Lulunga       | 17,400                 | -           | -           | -       | 1,600   | 500       | 2,100   | 11,000    | 2,200   | -      | -      | -        |
| Mu'omu'a      |                        | -           | -           |         |         | 174       |         |           |         | -      |        | -        |

|              | 6,300   |        |   | -   | -     | 1,500  | 2,000   | 800    | 2,000  |     | -     |       |
|--------------|---------|--------|---|-----|-------|--------|---------|--------|--------|-----|-------|-------|
| Ha'ano       | 61,650  | 12,800 | - | -   | -     | 4,700  | -       | 15,700 | 27,700 | -   | 500   | 250   |
| Uiha         | 7,700   | -      | - | -   | -     | 300    | 7,400   | -      | -      | -   | -     | -     |
| 'Eua         | 149,800 | 14,300 | - | -   | 3,400 | 23,700 | 73,040  | 15,930 | 15,500 | 160 | 3,000 | 770   |
| 'Eua Motu'a  | 133,670 | 14,300 | - | -   | 2,600 | 23,200 | 70,740  | 3,800  | 15,100 | 160 | 3,000 | 770   |
| 'Eua Fo'ou   | 16,130  | -      | - | -   | 800   | 500    | 2,300   | 12,130 | 400    | -   | -     | -     |
| Niuas        | 158,830 | -      | - | 700 | 1,000 | 14,000 | 126,400 | 12,440 | 2,800  | -   | 100   | 1,390 |
| Niuatoputapu | 116,440 | -      | - | 700 | 1,000 | 13,200 | 99,400  | -      | 700    | -   | 100   | 1,340 |
| Niuafo'ou    | 42,390  | -      | - | -   | _     | 800    | 27,000  | 12,440 | 2,100  | -   | _     | 50    |

Table 61: Number of households active in livestock and uses the veterinary services – 2015

|               | Hou    | sehold use vet | erinary services |  |
|---------------|--------|----------------|------------------|--|
| District      | Total  | Yes            | No               |  |
| TONGA         | 12,859 | 983            | 11,876           |  |
| Tongatapu     | 9,077  | 841            | 8,236            |  |
| Kolofo'ou     | 2,108  | 214            | 1,894            |  |
| Kolomotu'a    | 1,624  | 128            | 1,496            |  |
| Vaini         | 1,673  | 154            | 1,519            |  |
| Tatakamotonga | 1,060  | 68             | 992              |  |
| Lapaha        | 1,072  | 83             | 989              |  |
| Nukunuku      | 1,025  | 139            | 886              |  |
| Kolovai       | 515    | 55             | 460              |  |
| Vava'u        | 2,080  | 21             | 2,059            |  |
| Neiafu        | 774    | 12             | 762              |  |
| Pangaimotu    | 172    | 1              | 171              |  |
| Hahake        | 311    | 1              | 310              |  |
| Leimatu'a     | 371    | 2              | 369              |  |
| Hihifo        | 322    | 2              | 320              |  |
| Motu          | 130    | 3              | 127              |  |
| Ha'apai       | 869    | 42             | 827              |  |
| Pangai Hp     | 319    | 30             | 289              |  |
| Foa           | 182    | 1              | 181              |  |
| Lulunga       | 118    | 3              | 115              |  |
| Mu'omu'a      | 80     | 2              | 78               |  |
| Ha'ano        | 78     | -              | 78               |  |
| Uiha          | 92     | 6              | 86               |  |
| 'Eua          | 598    | 69             | 529              |  |
| 'Eua Motu'a   | 333    | 67             | 266              |  |
| 'Eua Fo'ou    | 265    | 2              | 263              |  |
| Niuas         | 235    | 10             | 225              |  |
| Niuatoputapu  | 137    | 10             | 127              |  |
| Niuafo'ou     | 98     | -              | 98               |  |

 $Table\ 62: Number\ of\ active\ households\ who\ uses\ the\ vaccination\ services\ by\ livestock\ species\ -\ 2015$ 

| Tuble 021 Numi          |          | attle    | 1   | Goat     |          | Pigs     |     | nicken   | Н   | lorse    |        | Dog      |
|-------------------------|----------|----------|-----|----------|----------|----------|-----|----------|-----|----------|--------|----------|
| District                | Yes      | No       | Yes | No       | Yes      | No       | Yes | No       | Yes | No       | Yes    | No       |
| TONGA                   | 160      | 823      | 7   | 976      | 506      | 477      | 12  | 971      | 11  | 972      | 196    | 787      |
| Tongatapu               | 136      | 705      | 5   | 836      | 474      | 367      | 10  | 831      | 7   | 834      | 183    | 658      |
| Kolofo'ou               | 13       | 201      | -   | 214      | 98       | 116      | 3   | 211      | -   | 214      | 88     | 126      |
| Kolomotu'a              | 20       | 108      | -   | 128      | 74       | 54       | -   | 128      | 3   | 125      | 32     | 96       |
| Vaini                   | 33       | 121      | 2   | 152      | 113      | 41       | 4   | 150      | -   | 154      | 40     | 114      |
| Tatakamotonga<br>Lapaha | 14<br>21 | 54<br>62 | 1 1 | 67<br>82 | 24<br>43 | 44<br>40 | 2   | 66<br>83 | 1   | 67<br>83 | 4<br>8 | 64<br>75 |
| Nukunuku                | 33       | 106      | 1   | 138      | 109      | 30       | 1   | 138      | 3   | 136      | 9      | 130      |
| Kolovai                 | 2        | 53       | _   | 55       | 13       | 42       | -   | 55       | -   | 55       | 2      | 53       |
| Vava'u                  | 12       | 9        | 1   | 20       | 7        | 14       | -   | 21       | _   | 21       | 2      | 19       |
| Neiafu                  | 6        | 6        | -   | 12       | 3        | 9        | -   | 12       | -   | 12       | 2      | 10       |
| Pangaimotu              | 1        | -        | -   | 1        | -        | 1        | -   | 1        | -   | 1        | -      | 1        |
| Hahake                  | 1        | -        | -   | 1        | 1        | -        | -   | 1        | -   | 1        | -      | 1        |
| Leimatu'a               | 2        | -        | -   | 2        | 1        | 1        | -   | 2        | -   | 2        | -      | 2        |
| Hihifo                  | 1        | 1        | 1   | 1        | 2        | -        | -   | 2        | -   | 2        | -      | 2        |
| Motu                    | 1        | 2        | -   | 3        | -        | 3        | -   | 3        | -   | 3        | -      | 3        |
| Ha'apai                 | 5        | 37       | -   | 42       | 11       | 31       | -   | 42       | 1   | 41       | 2      | 40       |
| Pangai Hp               | 4        | 26       | -   | 30       | 8        | 22       | -   | 30       | -   | 30       | 2      | 28       |
| Foa                     | -        | 1        | -   | 1        | -        | 1        | -   | 1        | 1   | -        | -      | 1        |
| Lulunga                 | -        | 3        | -   | 3        | 2        | 1        | -   | 3        | -   | 3        | -      | 3        |
| Mu'omu'a                | -        | 2        | -   | 2        | -        | 2        | -   | 2        | -   | 2        | -      | 2        |
| Ha'ano                  | -        | -        | -   | -        | -        | -        | -   | -        | -   | -        | -      | -        |
| Uiha                    | 1        | 5        | -   | 6        | 1        | 5        | -   | 6        | -   | 6        | -      | 6        |
| 'Eua                    | 7        | 62       | 1   | 68       | 14       | 55       | 1   | 68       | 3   | 66       | -      | 69       |
| 'Eua Motu'a             | 7        | 60       | 1   | 66       | 14       | 53       | 1   | 66       | 3   | 64       | -      | 67       |
| 'Eua Fo'ou              | -        | 2        | -   | 2        | -        | 2        | -   | 2        | -   | 2        | -      | 2        |
| Niuas                   | -        | 10       | -   | 10       | -        | 10       | 1   | 9        | -   | 10       | 9      | 1        |
| Niuatoputapu            | -        | 10       | -   | 10       | -        | 10       | 1   | 9        | -   | 10       | 9      | 1        |
| Niuafo'ou               | -        | -        | -   | -        | -        | -        | -   | -        | -   | -        | -      | -        |

Table 63: Number of active households who uses the artificial insemination services by livestock species - 2015

|                         | Cat | tle      | Goa | at       | Pig    | S        | Chic | ken      | Hors | se       | Dog    | g        |
|-------------------------|-----|----------|-----|----------|--------|----------|------|----------|------|----------|--------|----------|
| District                | Yes | No       | Yes | No       | Yes    | No       | Yes  | No       | Yes  | No       | Yes    | No       |
| TONGA                   | 11  | 972      | 1   | 982      | 38     | 945      | 12   | 971      | 11   | 972      | 13     | 970      |
| Tongatapu               | 10  | 831      | 1   | 840      | 36     | 805      | 10   | 831      | 7    | 834      | 13     | 828      |
| Kolofo'ou               | 1   | 213      | -   | 214      | 4      | 210      | 3    | 211      | -    | 214      | 5      | 209      |
| Kolomotu'a              | 1   | 127      | -   | 128      | 10     | 118      | -    | 128      | 3    | 125      | 2      | 126      |
| Vaini                   | -   | 154      | -   | 154      | 1      | 153      | 4    | 150      | -    | 154      | 2      | 152      |
| Tatakamotonga<br>Lapaha | 2 2 | 66<br>81 | 1   | 67<br>83 | 2<br>1 | 66<br>82 | 2    | 66<br>83 | 1    | 67<br>83 | 3<br>1 | 65<br>82 |
| Nukunuku                | 3   | 136      | _   | 139      | 18     | 121      | 1    | 138      | 3    | 136      | -      | 139      |
| Kolovai                 | 1   | 54       | -   | 55       | -      | 55       | -    | 55       | -    | 55       | -      | 55       |
| Vava'u                  | 1   | 20       | -   | 21       | 1      | 20       | -    | 21       | -    | 21       | -      | 21       |
| Neiafu                  | 1   | 11       | -   | 12       | 1      | 11       | -    | 12       | -    | 12       | -      | 12       |
| Pangaimotu              | -   | 1        | -   | 1        | -      | 1        | -    | 1        | -    | 1        | -      | 1        |
| Hahake                  | -   | 1        | -   | 1        | -      | 1        | -    | 1        | -    | 1        | -      | 1        |
| Leimatu'a               | -   | 2        | -   | 2        | -      | 2        | -    | 2        | -    | 2        | -      | 2        |
| Hihifo                  | -   | 2        | -   | 2        | -      | 2        | -    | 2        | -    | 2        | -      | 2        |
| Motu                    | -   | 3        | -   | 3        | -      | 3        | -    | 3        | -    | 3        | -      | 3        |
| Ha'apai                 | -   | 42       | -   | 42       | 1      | 41       | -    | 42       | 1    | 41       | -      | 42       |
| Pangai Hp               | -   | 30       | -   | 30       | 1      | 29       | -    | 30       | -    | 30       | -      | 30       |
| Foa                     | -   | 1        | -   | 1        | -      | 1        | -    | 1        | 1    | -        | -      | 1        |
| Lulunga                 | -   | 3        | -   | 3        | -      | 3        | -    | 3        | -    | 3        | -      | 3        |
| Mu'omu'a                | -   | 2        | -   | 2        | -      | 2        | -    | 2        | -    | 2        | -      | 2        |
| Ha'ano                  | -   | -        | -   | -        | -      | -        | -    | -        | -    | -        | -      | -        |
| Uiha                    | -   | 6        | -   | 6        | -      | 6        | -    | 6        | -    | 6        | -      | 6        |
| 'Eua                    | -   | 69       | -   | 69       | -      | 69       | 1    | 68       | 3    | 66       | -      | 69       |
| 'Eua Motu'a             | -   | 67       | -   | 67       | -      | 67       | 1    | 66       | 3    | 64       | -      | 67       |
| 'Eua Fo'ou              | -   | 2        | -   | 2        | -      | 2        | -    | 2        | -    | 2        | -      | 2        |
| Niuas                   | -   | 10       | -   | 10       | -      | 10       | 1    | 9        | -    | 10       | -      | 10       |
| Niuatoputapu            | -   | 10       | -   | 10       | -      | 10       | 1    | 9        | -    | 10       | -      | 10       |
| Niuafo'ou               | -   | -        | -   | -        | -      | -        | -    | -        | -    | _        | -      | -        |

Table 64: Number of active households who uses the castration services by livestock species - 2015

|                     | Ca  | ttle       | Goa |            | Pigs     |           | Chick | ken        | Но  | orse       | Do      | og         |
|---------------------|-----|------------|-----|------------|----------|-----------|-------|------------|-----|------------|---------|------------|
| District            | Yes | No         | Yes | No         | Yes      | No        | Yes   | No         | Yes | No         | Yes     | No         |
| TONGA               | 18  | 965        | -   | 983        | 298      | 685       | 3     | 980        | 3   | 980        | 83      | 900        |
| Tongatapu           | 13  | 828        | -   | 841        | 213      | 628       | 2     | 839        | 1   | 840        | 72      | 769        |
| Kolofo'ou           | 3   | 211        | -   | 214        | 41       | 173       | 1     | 213        | -   | 214        | 32      | 182        |
| Kolomotu'a<br>Vaini | 1   | 127<br>154 | -   | 128<br>154 | 32<br>7  | 96<br>147 | -     | 128<br>154 | -   | 128<br>154 | 23<br>1 | 105<br>153 |
| Tatakamotonga       | 4   |            |     |            |          | 57        |       |            |     |            |         |            |
| Lapaha              | -   | 64<br>83   | -   | 68<br>83   | 11<br>21 | 62        | 1 -   | 67<br>83   | 1   | 67<br>83   | 13<br>2 | 55<br>81   |
| Nukunuku            | 2   | 137        | -   | 139        | 61       | 78        | -     | 139        | -   | 139        | 1       | 138        |
| Kolovai             | 3   | 52         | -   | 55         | 40       | 15        | -     | 55         | -   | 55         | -       | 55         |
| Vava'u              | 3   | 18         | -   | 21         | 1        | 20        | 1     | 20         | -   | 21         | -       | 21         |
| Neiafu              | 1   | 11         | -   | 12         | -        | 12        | 1     | 11         | -   | 12         | -       | 12         |
| Pangaimotu          | -   | 1          | -   | 1          | -        | 1         | -     | 1          | -   | 1          | -       | 1          |
| Hahake              | -   | 1          | -   | 1          | -        | 1         | -     | 1          | -   | 1          | -       | 1          |
| Leimatu'a           | -   | 2          | -   | 2          | -        | 2         | -     | 2          | -   | 2          | -       | 2          |
| Hihifo              | -   | 2          | -   | 2          | -        | 2         | -     | 2          | -   | 2          | -       | 2          |
| Motu                | 2   | 1          | -   | 3          | 1        | 2         | -     | 3          | -   | 3          | -       | 3          |
| Ha'apai             | -   | 42         | -   | 42         | 27       | 15        | -     | 42         | 1   | 41         | 3       | 39         |
| Pangai Hp           | -   | 30         | -   | 30         | 20       | 10        | -     | 30         | 1   | 29         | 3       | 27         |
| Foa                 | -   | 1          | -   | 1          | -        | 1         | -     | 1          | -   | 1          | -       | 1          |
| Lulunga             | -   | 3          | -   | 3          | 1        | 2         | -     | 3          | -   | 3          | -       | 3          |
| Mu'omu'a            | -   | 2          | -   | 2          | 2        | -         | -     | 2          | -   | 2          | -       | 2          |
| Ha'ano              | -   | -          | -   | -          | -        | -         | -     | -          | -   | -          | -       | -          |
| Uiha                | -   | 6          | -   | 6          | 4        | 2         | -     | 6          | -   | 6          | -       | 6          |
| 'Eua                | 2   | 67         | -   | 69         | 57       | 12        | -     | 69         | 1   | 68         | 8       | 61         |
| 'Eua Motu'a         | 1   | 66         | -   | 67         | 56       | 11        | -     | 67         | 1   | 66         | 7       | 60         |
| 'Eua Fo'ou          | 1   | 1          | -   | 2          | 1        | 1         | -     | 2          | -   | 2          | 1       | 1          |
| Niuas               | -   | 10         | -   | 10         | -        | 10        | -     | 10         | -   | 10         | -       | 10         |
| Niuatoputapu        | -   | 10         | -   | 10         | -        | 10        | -     | 10         | -   | 10         | -       | 10         |
| Niuafo'ou           | -   | -          | -   | -          | -        | -         | -     | -          | -   | -          | -       | -          |

Table 65: Number of active households who uses each type of fishing - 2015

|               |            | enolus Willo use |         | 01 113111116 | Ту            | pe of Fishing |          |         |          |       |            |
|---------------|------------|------------------|---------|--------------|---------------|---------------|----------|---------|----------|-------|------------|
|               | Handline / | Handline /       |         |              | Spear fishing | Spear fishing | Reef     | Octopus |          | Fish  | Other type |
| District      | shallow    | deepsea          | Gillnet | Cast net     | (night)       | (day)         | gleaning | fishing | Trolling | fence | of fishing |
| TONGA         | 699        | 495              | 271     | 273          | 692           | 347           | 639      | 151     | 69       | 28    | 68         |
| Tongatapu     | 258        | 166              | 129     | 111          | 258           | 147           | 189      | 54      | 14       | 20    | 41         |
| Kolofo'ou     | 79         | 67               | 23      | 14           | 64            | 41            | 68       | 13      | 4        | 6     | 9          |
| Kolomotu'a    | 36         | 24               | 10      | 13           | 18            | 7             | 5        | 8       | 2        | 3     | 3          |
| Vaini         | 34         | 18               | 53      | 20           | 29            | 10            | 6        | 6       | 0        | 1     | 16         |
| Tatakamotonga | 25         | 13               | 15      | 16           | 37            | 24            | 9        | 8       | 2        | 1     | 0          |
| Lapaha        | 38         | 31               | 21      | 17           | 58            | 34            | 44       | 6       | 5        | 3     | 2          |
| Nukunuku      | 28         | 7                | 2       | 13           | 18            | 13            | 24       | 7       | 1        | 3     | 8          |
| Kolovai       | 18         | 6                | 5       | 18           | 34            | 18            | 33       | 6       | 0        | 3     | 3          |
| Vava'u        | 230        | 155              | 86      | 106          | 211           | 85            | 387      | 48      | 29       | 5     | 20         |
| Neiafu        | 64         | 56               | 18      | 25           | 37            | 16            | 100      | 13      | 4        | 0     | 0          |
| Pangaimotu    | 20         | 14               | 7       | 5            | 33            | 10            | 46       | 0       | 0        | 1     | 0          |
| Hahake        | 33         | 7                | 17      | 22           | 45            | 9             | 81       | 1       | 0        | 2     | 8          |
| Leimatu'a     | 18         | 9                | 13      | 11           | 31            | 7             | 68       | 0       | 1        | 0     | 1          |
| Hihifo        | 39         | 22               | 18      | 9            | 30            | 14            | 48       | 1       | 1        | 1     | 10         |
| Motu          | 56         | 47               | 13      | 34           | 35            | 29            | 44       | 33      | 23       | 1     | 1          |
| Ha'apai       | 116        | 133              | 23      | 38           | 186           | 90            | 30       | 49      | 16       | 0     | 0          |
| Pangai Hp     | 49         | 33               | 8       | 22           | 46            | 29            | 15       | 20      | 4        | 0     | 0          |
| Foa           | 12         | 20               | 5       | 10           | 38            | 8             | 1        | 4       | 0        | 0     | 0          |
| Lulunga       | 14         | 18               | 2       | 2            | 39            | 14            | 3        | 1       | 2        | 0     | 0          |
| Mu'omu'a      | 25         | 29               | 2       | 3            | 23            | 17            | 4        | 14      | 6        | 0     | 0          |
| Ha'ano        | 2          | 20               | 5       | 1            | 22            | 7             | 4        | 4       | 2        | 0     | 0          |
| Uiha          | 14         | 13               | 1       | 0            | 18            | 15            | 3        | 6       | 2        | 0     | 0          |
| 'Eua          | 21         | 20               | 0       | 4            | 14            | 16            | 15       | 0       | 4        | 0     | 0          |
| 'Eua Motu'a   | 4          | 10               | 0       | 3            | 11            | 11            | 6        | 0       | 4        | 0     | 0          |
| 'Eua Fo'ou    | 17         | 10               | 0       | 1            | 3             | 5             | 9        | 0       | 0        | 0     | 0          |
| Niuas         | 74         | 21               | 33      | 14           | 23            | 9             | 18       | 0       | 6        | 3     | 7          |
| Niuatoputapu  | 30         | 14               | 10      | 14           | 16            | 5             | 18       | 0       | 4        | 3     | 6          |
| Niuafo'ou     | 44         | 7                | 23      | 0            | 7             | 4             | 0        | 0       | 2        | 0     | 1          |

Table 66: Number of active households and species harvested - 2015

|                         |              |          |           | Spe         | ecies Harvested | i             |              |            |         |
|-------------------------|--------------|----------|-----------|-------------|-----------------|---------------|--------------|------------|---------|
|                         | Tuna &       |          |           |             |                 | Ornamental    |              |            | Other   |
| District                | pelagic fish | Lobster  | Shellfish | Sea cucmber | Seaweeds        | coral or fish | Reef finfish | Sea urchin | species |
| Total                   | 936          | 504      | 710       | 527         | 389             | 389           | 1386         | 377        | 749     |
| Tongatapu               | 326          | 142      | 241       | 131         | 102             | 76            | 570          | 173        | 328     |
| Kolofo'ou               | 85           | 18       | 97        | 25          | 17              | 15            | 179          | 72         | 129     |
| Kolomotu'a              | 21           | 10       | 9         | 5           | 6               | 7             | 59           | 20         | 50      |
| Vaini                   | 26           | 11       | 10        | 3           | 3               | 2             | 109          | 6          | 55      |
| Tatakamotonga<br>Lapaha | 14<br>106    | 32<br>14 | 24<br>39  | 1<br>52     | 3<br>34         | 1 8           | 59<br>98     | 25<br>25   | 9<br>15 |
| Nukunuku                | 35           | 26       | 29        | 26          | 20              | 27            | 31           | 12         | 30      |
| Kolovai                 | 39           | 31       | 33        | 19          | 19              | 16            | 35           | 13         | 40      |
| Vava'u                  | 352          | 229      | 352       | 325         | 253             | 233           | 465          | 145        | 316     |
| Neiafu                  | 132          | 113      | 132       | 101         | 92              | 62            | 95           | 33         | 36      |
| Pangaimotu              | 43           | 11       | 28        | 38          | 34              | 22            | 60           | 19         | 68      |
| Hahake                  | 29           | 30       | 65        | 62          | 45              | 20            | 105          | 44         | 69      |
| Leimatu'a               | 34           | 18       | 58        | 43          | 43              | 30            | 61           | 26         | 57      |
| Hihifo                  | 69           | 27       | 55        | 39          | 34              | 87            | 88           | 16         | 41      |
| Motu                    | 45           | 30       | 14        | 42          | 5               | 12            | 56           | 7          | 45      |
| Ha'apai                 | 207          | 112      | 93        | 57          | 25              | 74            | 190          | 53         | 53      |
| Pangai Hp               | 41           | 30       | 29        | 20          | 6               | 20            | 40           | 17         | 19      |
| Foa                     | 53           | 15       | 10        | 12          | 3               | 10            | 43           | 7          | 13      |
| Lulunga                 | 40           | 21       | 21        | 12          | 7               | 22            | 43           | 7          | 14      |
| Mu'omu'a                | 27           | 22       | 17        | 5           | 2               | 11            | 23           | 12         | 4       |
| Ha'ano                  | 25           | 10       | 8         | 8           | 5               | 2             | 25           | 6          | (       |
| Uiha                    | 21           | 14       | 8         | 0           | 2               | 9             | 16           | 4          | 3       |
| 'Eua                    | 35           | 16       | 7         | 6           | 3               | 4             | 31           | 4          | 35      |
| 'Eua Motu'a             | 22           | 9        | 4         | 5           | 2               | 4             | 13           | 1          | 17      |
| 'Eua Fo'ou              | 13           | 7        | 3         | 1           | 1               | 0             | 18           | 3          | 18      |
| Niuas                   | 16           | 5        | 17        | 8           | 6               | 2             | 130          | 2          | 17      |
| Niuatoputapu            | 13           | 3        | 16        | 8           | 6               | 2             | 69           | 2          | 10      |
| Niuafo'ou               | 3            | 2        | 1         | 0           | 0               | 0             | 61           | 0          | 7       |

Table 67: Number of fishing households by habitat type - 2015

|                     |           |        |           |           |           | HABITA   |           |          |           |          |           |            |
|---------------------|-----------|--------|-----------|-----------|-----------|----------|-----------|----------|-----------|----------|-----------|------------|
|                     |           |        | ef flat   |           |           |          | goon      |          |           |          | grass     |            |
| District            | Total     | Always | Sometimes | Never     | Total     | Always   | Sometimes | Never    | Total     | Always   | Sometimes | Never      |
| Total               | 2,360     | 514    | 1,092     | 754       | 2,360     | 625      | 1,036     | 699      | 2,360     | 555      | 916       | 88         |
| Tongatapu           | 980       | 201    | 292       | 487       | 980       | 271      | 338       | 371      | 980       | 238      | 276       | 46         |
| Kolofo'ou           | 286       | 74     | 82        | 130       | 286       | 81       | 74        | 131      | 286       | 58       | 49        | 17         |
| Kolomotu'a<br>Vaini | 96<br>137 | 9<br>5 | 55<br>13  | 32<br>119 | 96<br>137 | 31<br>31 | 44<br>19  | 21<br>87 | 96<br>137 | 19<br>78 | 51<br>9   | 2<br>5     |
| Tatakamotonga       | 74        | 27     | 16        | 31        | 74        | 45       | 19        | 15       | 74        | 9        | 17        | 4          |
| Lapaha              | 202       | 40     | 36        | 126       | 202       | 45       | 80        | 77       | 202       | 19       | 52        | 13         |
| Nukunuku            | 79        | 9      | 46        | 24        | 79        | 9        | 44        | 26       | 79        | 30       | 33        | 1          |
| Kolovai             | 106       | 37     | 44        | 25        | 106       | 29       | 63        | 14       | 106       | 25       | 65        | 1          |
| Vava'u              | 835       | 180    | 509       | 146       | 835       | 264      | 374       | 197      | 835       | 272      | 356       | 20         |
| Neiafu              | 214       | 29     | 154       | 31        | 214       | 31       | 109       | 74       | 214       | 13       | 112       | 8          |
| Pangaimotu          | 101       | 18     | 64        | 19        | 101       | 42       | 36        | 23       | 101       | 38       | 43        | 2          |
| Hahake              | 166       | 16     | 112       | 38        | 166       | 63       | 70        | 33       | 166       | 85       | 59        | 2          |
| Leimatu'a           | 123       | 10     | 89        | 24        | 123       | 35       | 56        | 32       | 123       | 58       | 44        | 2          |
| Hihifo              | 143       | 59     | 51        | 33        | 143       | 63       | 50        | 30       | 143       | 62       | 35        | 4          |
| Motu                | 88        | 48     | 39        | 1         | 88        | 30       | 53        | 5        | 88        | 16       | 63        |            |
| Ha'apai             | 317       | 44     | 230       | 43        | 317       | 21       | 242       | 54       | 317       | 26       | 224       | 6          |
| Pangai Hp           | 83        | 14     | 53        | 16        | 83        | 5        | 54        | 24       | 83        | 6        | 45        | 3          |
| Foa                 | 69        | 20     | 38        | 11        | 69        | 2        | 57        | 10       | 69        | 5        | 54        | 1          |
| Lulunga             | 54        | 3      | 50        | 1         | 54        | 8        | 38        | 8        | 54        | 5        | 42        |            |
| Mu'omu'a            | 38        | 4      | 27        | 7         | 38        | 4        | 29        | 5        | 38        | 4        | 29        |            |
| Ha'ano              | 45        | 2      | 36        | 7         | 45        | 1        | 39        | 5        | 45        | 5        | 35        |            |
| Uiha                | 28        | 1      | 26        | 1         | 28        | 1        | 25        | 2        | 28        | 1        | 19        |            |
| 'Eua                | 69        | 26     | 25        | 18        | 69        | 17       | 31        | 21       | 69        | 2        | 22        | 4          |
| 'Eua Motu'a         | 36        | 11     | 14        | 11        | 36        | 6        | 17        | 13       | 36        | 2        | 20        | 1          |
| 'Eua Fo'ou          | 33        | 15     | 11        | 7         | 33        | 11       | 14        | 8        | 33        | 0        | 2         | 3          |
| Niuas               | 159       | 63     | 36        | 60        | 159       | 52       | 51        | 56       | 159       | 17       | 38        | 10         |
| Niuatoputapu        | 94        | 43     | 34        | 17        | 94        | 19       | 46        | 29       | 94        | 17       | 38        | 3          |
| Niuafo'ou           | 65        | 20     | 2         | 43        | 65        | 33       | 5         | 27       | 65        | 0        | 0         | $\epsilon$ |

|               |       |        |           | HABITA | T TYPE |        |           |       |
|---------------|-------|--------|-----------|--------|--------|--------|-----------|-------|
|               |       | Ree    | f slope   |        |        | 0      | pen sea   |       |
| District      | Total | Always | Sometimes | Never  | Total  | Always | Sometimes | Never |
| Total         | 2,360 | 421    | 991       | 948    | 2,360  | 371    | 758       | 1,231 |
| Tongatapu     | 980   | 181    | 266       | 533    | 980    | 193    | 209       | 578   |
| Kolofo'ou     | 286   | 78     | 56        | 152    | 286    | 83     | 42        | 161   |
| Kolomotu'a    | 96    | 22     | 41        | 33     | 96     | 14     | 37        | 45    |
| Vaini         | 137   | 20     | 18        | 99     | 137    | 34     | 7         | 96    |
| Tatakamotonga | 74    | 23     | 21        | 30     | 74     | 16     | 20        | 38    |
| Lapaha        | 202   | 19     | 49        | 134    | 202    | 24     | 60        | 118   |
| Nukunuku      | 79    | 3      | 40        | 36     | 79     | 8      | 14        | 57    |
| Kolovai       | 106   | 16     | 41        | 49     | 106    | 14     | 29        | 63    |
| Vava'u        | 835   | 148    | 403       | 284    | 835    | 69     | 318       | 448   |
| Neiafu        | 214   | 12     | 95        | 107    | 214    | 9      | 78        | 127   |
| Pangaimotu    | 101   | 9      | 63        | 29     | 101    | 6      | 39        | 56    |
| Hahake        | 166   | 26     | 90        | 50     | 166    | 6      | 71        | 89    |
| Leimatu'a     | 123   | 13     | 66        | 44     | 123    | 9      | 44        | 70    |
| Hihifo        | 143   | 41     | 48        | 54     | 143    | 21     | 30        | 92    |
| Motu          | 88    | 47     | 41        | 0      | 88     | 18     | 56        | 14    |
| Ha'apai       | 317   | 31     | 242       | 44     | 317    | 42     | 193       | 82    |
| Pangai Hp     | 83    | 10     | 55        | 18     | 83     | 11     | 44        | 28    |
| Foa           | 69    | 6      | 50        | 13     | 69     | 11     | 41        | 17    |
| Lulunga       | 54    | 6      | 44        | 4      | 54     | 12     | 34        | 8     |
| Mu'omu'a      | 38    | 5      | 30        | 3      | 38     | 4      | 24        | 10    |
| Ha'ano        | 45    | 3      | 39        | 3      | 45     | 4      | 37        | 4     |
| Uiha          | 28    | 1      | 24        | 3      | 28     | 0      | 13        | 15    |
| 'Eua          | 69    | 16     | 35        | 18     | 69     | 34     | 12        | 23    |
| 'Eua Motu'a   | 36    | 7      | 20        | 9      | 36     | 18     | 8         | 10    |
| 'Eua Fo'ou    | 33    | 9      | 15        | 9      | 33     | 16     | 4         | 13    |
| Niuas         | 159   | 45     | 45        | 69     | 159    | 33     | 26        | 100   |
| Niuatoputapu  | 94    | 18     | 42        | 34     | 94     | 26     | 25        | 43    |
| Niuafo'ou     | 65    | 27     | 3         | 35     | 65     | 7      | 1         | 57    |

Table 68: Average number of trips per week by each type of fishing - 2015

| 14010 00111101 | Type of Fishing |                       |                       |         |          |                       |                     |                  |                    |          |            |                             |  |  |
|----------------|-----------------|-----------------------|-----------------------|---------|----------|-----------------------|---------------------|------------------|--------------------|----------|------------|-----------------------------|--|--|
| District       | Total           | Handline<br>/ shallow | Handline<br>/ deepsea | Gillnet | Cast net | Spear fishing (night) | Spear fishing (day) | Reef<br>gleaning | Octopus<br>fishing | Trolling | Fish fence | Other<br>type of<br>fishing |  |  |
| Total          | 9,368           | 1,560                 | 1,200                 | 837     | 777      | 1,801                 | 894                 | 1,346            | 438                | 203      | 120        | 192                         |  |  |
| Tongatapu      | 4,018           | 649                   | 417                   | 407     | 376      | 797                   | 451                 | 458              | 171                | 36       | 100        | 156                         |  |  |
| Kolofo'ou      | 1,179           | 214                   | 161                   | 81      | 35       | 244                   | 167                 | 161              | 45                 | 12       | 25         | 34                          |  |  |
| Kolomotu'a     | 476             | 129                   | 65                    | 32      | 84       | 66                    | 20                  | 13               | 23                 | 3        | 30         | 11                          |  |  |
| Vaini          | 488             | 51                    | 41                    | 170     | 51       | 71                    | 30                  | 5                | 19                 | 0        | 3          | 47                          |  |  |
| Tatakamotonga  | 376             | 41                    | 39                    | 49      | 40       | 90                    | 62                  | 17               | 30                 | 2        | 6          | 0                           |  |  |
| Lapaha         | 733             | 91                    | 84                    | 61      | 60       | 167                   | 98                  | 124              | 14                 | 13       | 14         | 7                           |  |  |
| Nukunuku       | 367             | 67                    | 14                    | 2       | 46       | 58                    | 26                  | 68               | 20                 | 6        | 10         | 50                          |  |  |
| Kolovai        | 399             | 56                    | 13                    | 12      | 60       | 101                   | 48                  | 70               | 20                 | 0        | 12         | 7                           |  |  |
| Vava'u         | 2,776           | 427                   | 346                   | 174     | 248      | 459                   | 159                 | 710              | 111                | 101      | 13         | 28                          |  |  |
| Neiafu         | 595             | 101                   | 98                    | 37      | 48       | 76                    | 29                  | 181              | 21                 | 4        | 0          | 0                           |  |  |
| Pangaimotu     | 326             | 45                    | 38                    | 19      | 10       | 72                    | 18                  | 120              | 0                  | 0        | 4          | 0                           |  |  |
| Hahake         | 350             | 56                    | 11                    | 31      | 35       | 65                    | 13                  | 121              | 2                  | 0        | 7          | 9                           |  |  |
| Leimatu'a      | 270             | 33                    | 15                    | 19      | 17       | 61                    | 9                   | 114              | 0                  | 1        | 0          | 1                           |  |  |
| Hihifo         | 355             | 69                    | 40                    | 32      | 27       | 70                    | 28                  | 68               | 3                  | 1        | 1          | 16                          |  |  |
| Motu           | 880             | 123                   | 144                   | 36      | 111      | 115                   | 62                  | 106              | 85                 | 95       | 1          | 2                           |  |  |
| Ha'apai        | 1,913           | 303                   | 326                   | 185     | 110      | 471                   | 208                 | 111              | 156                | 43       | 0          | 0                           |  |  |
| Pangai Hp      | 430             | 96                    | 51                    | 14      | 56       | 93                    | 49                  | 24               | 43                 | 4        | 0          | 0                           |  |  |
| Foa            | 252             | 45                    | 42                    | 13      | 37       | 81                    | 16                  | 2                | 16                 | 0        | 0          | 0                           |  |  |
| Lulunga        | 264             | 35                    | 51                    | 5       | 4        | 113                   | 37                  | 12               | 3                  | 4        | 0          | 0                           |  |  |
| Mu'omu'a       | 620             | 89                    | 111                   | 130     | 10       | 83                    | 55                  | 53               | 61                 | 28       | 0          | 0                           |  |  |
| Ha'ano         | 182             | 5                     | 39                    | 21      | 3        | 61                    | 17                  | 15               | 16                 | 5        | 0          | 0                           |  |  |
| Uiha           | 165             | 33                    | 32                    | 2       | 0        | 40                    | 34                  | 5                | 17                 | 2        | 0          | 0                           |  |  |
| 'Eua           | 308             | 65                    | 79                    | 0       | 17       | 33                    | 60                  | 39               | 0                  | 15       | 0          | 0                           |  |  |
| 'Eua Motu'a    | 170             | 11                    | 45                    | 0       | 15       | 23                    | 43                  | 18               | 0                  | 15       | 0          | 0                           |  |  |
| 'Eua Fo'ou     | 138             | 54                    | 34                    | 0       | 2        | 10                    | 17                  | 21               | 0                  | 0        | 0          | 0                           |  |  |
| Niuas          | 353             | 116                   | 32                    | 71      | 26       | 41                    | 16                  | 28               | 0                  | 8        | 7          | 8                           |  |  |
| Niuatoputapu   | 226             | 56                    | 25                    | 29      | 26       | 30                    | 12                  | 28               | 0                  | 6        | 7          | 7                           |  |  |
| Niuafo'ou      | 127             | 60                    | 7                     | 42      | 0        | 11                    | 4                   | 0                | 0                  | 2        | 0          | 1                           |  |  |

Table 69: Average person hour per trip by each type of fishing - 2015

|               |       |       |        |       |               |        | Fishing |               |        | •     |         |        |
|---------------|-------|-------|--------|-------|---------------|--------|---------|---------------|--------|-------|---------|--------|
|               |       | Total |        |       | ndline / shal |        |         | ndline / deep |        |       | Gillnet |        |
| District      | TOTAI | MALE  | FEMALE | TOTAI | MALE          | FEMALE | TOTAI   | MALE          | FEMALE | TOTAI | MALE    | FEMALE |
| Total         | 14006 | 12461 | 1545   | 2545  | 2417          | 128    | 3115    | 3014          | 101    | 1128  | 1029    | 99     |
| Tongatapu     | 7003  | 6440  | 563    | 1233  | 1212          | 21     | 1647    | 1559          | 88     | 698   | 622     | 76     |
| Kolofo'ou     | 2933  | 2663  | 270    | 497   | 477           | 20     | 766     | 758           | 8      | 226   | 161     | 65     |
| Kolomotu'a    | 709   | 682   | 27     | 170   | 170           | 0      | 257     | 257           | 0      | 59    | 51      | 8      |
| Vaini         | 1192  | 1166  | 26     | 243   | 243           | 0      | 256     | 256           | 0      | 247   | 247     | 0      |
| Tatakamotonga | 743   | 645   | 98     | 121   | 121           | 0      | 205     | 125           | 80     | 89    | 89      | 0      |
| Lapaha        | 680   | 623   | 57     | 100   | 100           | 0      | 113     | 113           | 0      | 53    | 51      | 2      |
| Nukunuku      | 369   | 332   | 37     | 53    | 52            | 1      | 31      | 31            | 0      | 8     | 8       | 0      |
| Kolovai       | 377   | 329   | 48     | 49    | 49            | 0      | 19      | 19            | 0      | 16    | 15      | 1      |
| Vava'u        | 3536  | 2709  | 827    | 542   | 509           | 33     | 491     | 478           | 13     | 248   | 236     | 12     |
| Neiafu        | 637   | 476   | 161    | 112   | 99            | 13     | 150     | 144           | 6      | 33    | 30      | 3      |
| Pangaimotu    | 579   | 421   | 158    | 64    | 63            | 1      | 118     | 118           | 0      | 27    | 27      | 0      |
| Hahake        | 850   | 630   | 220    | 125   | 113           | 12     | 48      | 48            | 0      | 71    | 70      | 1      |
| Leimatu'a     | 526   | 395   | 131    | 60    | 59            | 1      | 47      | 47            | 0      | 41    | 41      | 0      |
| Hihifo        | 495   | 442   | 53     | 109   | 109           | 0      | 60      | 60            | 0      | 55    | 52      | 3      |
| Motu          | 449   | 345   | 104    | 72    | 66            | 6      | 68      | 61            | 7      | 21    | 16      | 5      |
| Ha'apai       | 2667  | 2559  | 108    | 486   | 418           | 68     | 838     | 838           | 0      | 81    | 75      | 6      |
| Pangai Hp     | 674   | 661   | 13     | 152   | 150           | 2      | 140     | 140           | 0      | 16    | 16      | 0      |
| Foa           | 587   | 497   | 90     | 123   | 57            | 66     | 219     | 219           | 0      | 44    | 38      | 6      |
| Lulunga       | 452   | 449   | 3      | 53    | 53            | 0      | 155     | 155           | 0      | 4     | 4       | 0      |
| Mu'omu'a      | 455   | 455   | 0      | 95    | 95            | 0      | 139     | 139           | 0      | 4     | 4       | 0      |
| Ha'ano        | 226   | 224   | 2      | 5     | 5             | 0      | 121     | 121           | 0      | 12    | 12      | 0      |
| Uiha          | 273   | 273   | 0      | 58    | 58            | 0      | 64      | 64            | 0      | 1     | 1       | 0      |
| 'Eua          | 186   | 165   | 21     | 39    | 36            | 3      | 42      | 42            | 0      | 0     | 0       | 0      |
| 'Eua Motu'a   | 118   | 108   | 10     | 13    | 13            | 0      | 24      | 24            | 0      | 0     | 0       | 0      |
| 'Eua Fo'ou    | 68    | 57    | 11     | 26    | 23            | 3      | 18      | 18            | 0      | 0     | 0       | 0      |
| Niuas         | 614   | 588   | 26     | 245   | 242           | 3      | 97      | 97            | 0      | 101   | 96      | 5      |
| Niuatoputapu  | 270   | 251   | 19     | 68    | 68            | 0      | 62      | 62            | 0      | 15    | 14      | 1      |
| Niuafo'ou     | 344   | 337   | 7      | 177   | 174           | 3      | 35      | 35            | 0      | 86    | 82      | 4      |

|                         |          |          |        |           |                    | Type of F |           |                 |         |               |               |          |
|-------------------------|----------|----------|--------|-----------|--------------------|-----------|-----------|-----------------|---------|---------------|---------------|----------|
|                         |          | Cast net | 1      |           | Spear fishing (nig |           |           | ear fishing (da |         |               | Reef gleaning |          |
| District                | TOTAL    | MALE     | FEMALE | TOTAI     | MALE               | FEMALE    | TOTAI     | MALE            | FEMALE  | TOTAL         | MALE          | FEMALE   |
| Total                   | 697      | 655      | 42     | 2586      | 2520               | 66        | 1144      | 1104            | 40      | 50442         | 904           | 992      |
| Tongatapu               | 344      | 328      | 16     | 1235      | 1195               | 40        | 622       | 595             | 27      | 25564         | 449           | 270      |
| Kolofo'ou<br>Kolomotu'a | 51<br>37 | 48<br>37 | 3      | 516<br>87 | 508<br>77          | 8<br>10   | 311<br>20 | 289<br>20       | 22<br>0 | 10600<br>2678 | 262<br>7      | 138<br>7 |
|                         |          |          |        |           |                    |           |           |                 |         |               |               |          |
| Vaini                   | 86       | 86       | 0      | 169       | 161                | 8         | 51        | 51              | 0       | 4488          | 11            | 13       |
| Tatakamotonga<br>       | 61       | 54       | 7      | 137       | 130                | 7         | 78        | 78<br>          | 0       | 2868          | 22            | 4        |
| Lapaha                  | 33       | 30       | 3      | 179       | 174                | 5         | 78        | 78              | 0       | 2472          | 39            | 45       |
| Nukunuku                | 39       | 39       | 0      | 57        | 57                 | 0         | 41        | 38              | 3       | 1196          | 58            | 26       |
| Kolovai                 | 37       | 34       | 3      | 90        | 88                 | 2         | 43        | 41              | 2       | 1262          | 50            | 37       |
| Vava'u                  | 215      | 194      | 21     | 631       | 617                | 14        | 199       | 186             | 13      | 11724         | 363           | 687      |
| Neiafu                  | 28       | 28       | 0      | 76        | 76                 | 0         | 41        | 29              | 12      | 2154          | 58            | 117      |
| Pangaimotu              | 10       | 10       | 0      | 134       | 133                | 1         | 44        | 44              | 0       | 1952          | 24            | 156      |
| Hahake                  | 54       | 54       | 0      | 185       | 175                | 10        | 30        | 30              | 0       | 2726          | 109           | 196      |
| Leimatu'a               | 35       | 35       | 0      | 108       | 108                | 0         | 26        | 26              | 0       | 1686          | 77            | 130      |
| Hihifo                  | 29       | 29       | 0      | 85        | 85                 | 0         | 24        | 24              | 0       | 1714          | 54            | 50       |
| Motu                    | 59       | 38       | 21     | 43        | 40                 | 3         | 34        | 33              | 1       | 1492          | 41            | 38       |
| Ha'apai                 | 99       | 96       | 3      | 637       | 626                | 11        | 284       | 284             | 0       | 10184         | 62            | 8        |
| Pangai Hp               | 51       | 51       | 0      | 153       | 153                | 0         | 73        | 73              | 0       | 2518          | 25            | 5        |
| Foa                     | 31       | 28       | 3      | 131       | 123                | 8         | 27        | 27              | 0       | 2324          | 0             | 3        |
| Lulunga                 | 4        | 4        | 0      | 151       | 148                | 3         | 60        | 60              | 0       | 1758          | 10            | 0        |
| Mu'omu'a                | 12       | 12       | 0      | 88        | 88                 | 0         | 57        | 57              | 0       | 1700          | 9             | 0        |
| Ha'ano                  | 1        | 1        | 0      | 49        | 49                 | 0         | 15        | 15              | 0       | 858           | 7             | 0        |
| Uiha                    | 0        | 0        | 0      | 65        | 65                 | 0         | 52        | 52              | 0       | 1026          | 11            | 0        |
| 'Eua                    | 9        | 9        | 0      | 25        | 25                 | 0         | 20        | 20              | 0       | 642           | 18            | 16       |
| 'Eua Motu'a             | 8        | 8        | 0      | 22        | 22                 | 0         | 15        | 15              | 0       | 400           | 11            | 8        |
| 'Eua Fo'ou              | 1        | 1        | 0      | 3         | 3                  | 0         | 5         | 5               | 0       | 242           | 7             | 8        |
| Niuas                   | 30       | 28       | 2      | 58        | 57                 | 1         | 19        | 19              | 0       | 2328          | 12            | 11       |
| Niuatoputapu            | 30       | 28       | 2      | 35        | 34                 | 1         | 7         | 7               | 0       | 974           | 12            | 11       |
| Μαστοραταρα             |          | 20       | 2      | 33        | 34                 | 1         | ,         | ,               | Ü       | 374           | 12            | 11       |
| Niuafo'ou               | 0        | 0        | 0      | 23        | 23                 | 0         | 12        | 12              | 0       | 1354          | 0             | 0        |

|               |       |             |        |       |          | Type of F | ishing |            |          |       |               |        |
|---------------|-------|-------------|--------|-------|----------|-----------|--------|------------|----------|-------|---------------|--------|
|               |       | Octopus fis | hing   |       | Trolling | 3         |        | Fish fence | <u>;</u> | Oth   | ner type of f | ishing |
| District      | TOTAL | MALE        | FEMALE | TOTAI | MALE     | FEMALE    | TOTAI  | MALE       | FEMALE   | TOTAI | MALE          | FEMALE |
| Total         | 402   | 353         | 49     | 167   | 163      | 4         | 68     | 64         | 4        | 258   | 238           | 20     |
| Tongatapu     | 214   | 207         | 7      | 43    | 43       | 0         | 52     | 50         | 2        | 196   | 180           | 16     |
| Kolofo'ou     | 59    | 54          | 5      | 13    | 13       | 0         | 19     | 19         | 0        | 75    | 74            | 1      |
| Kolomotu'a    | 37    | 37          | 0      | 10    | 10       | 0         | 5      | 5          | 0        | 13    | 11            | 2      |
| Vaini         | 34    | 34          | 0      | 0     | 0        | 0         | 4      | 4          | 0        | 78    | 73            | 5      |
| Tatakamotonga | 21    | 21          | 0      | 4     | 4        | 0         | 1      | 1          | 0        | 0     | 0             | 0      |
| Lapaha        | 14    | 13          | 1      | 8     | 8        | 0         | 8      | 8          | 0        | 10    | 9             | 1      |
| Nukunuku      | 34    | 33          | 1      | 8     | 8        | 0         | 4      | 4          | 0        | 10    | 4             | 6      |
| Kolovai       | 15    | 15          | 0      | 0     | 0        | 0         | 11     | 9          | 2        | 10    | 9             | 1      |
| Vava'u        | 67    | 37          | 30     | 35    | 33       | 2         | 12     | 10         | 2        | 46    | 46            | 0      |
| Neiafu        | 17    | 8           | 9      | 5     | 4        | 1         | 0      | 0          | 0        | 0     | 0             | 0      |
| Pangaimotu    | 0     | 0           | 0      | 0     | 0        | 0         | 2      | 2          | 0        | 0     | 0             | 0      |
| Hahake        | 2     | 2           | 0      | 0     | 0        | 0         | 2      | 1          | 1        | 28    | 28            | 0      |
| Leimatu'a     | 0     | 0           | 0      | 1     | 1        | 0         | 0      | 0          | 0        | 1     | 1             | 0      |
| Hihifo        | 3     | 3           | 0      | 4     | 4        | 0         | 6      | 6          | 0        | 16    | 16            | 0      |
| Motu          | 45    | 24          | 21     | 25    | 24       | 1         | 2      | 1          | 1        | 1     | 1             | 0      |
| Ha'apai       | 121   | 109         | 12     | 51    | 51       | 0         | 0      | 0          | 0        | 0     | 0             | 0      |
| Pangai Hp     | 51    | 45          | 6      | 8     | 8        | 0         | 0      | 0          | 0        | 0     | 0             | 0      |
| Foa           | 9     | 5           | 4      | 0     | 0        | 0         | 0      | 0          | 0        | 0     | 0             | 0      |
| Lulunga       | 1     | 1           | 0      | 14    | 14       | 0         | 0      | 0          | 0        | 0     | 0             | 0      |
| Mu'omu'a      | 35    | 35          | 0      | 16    | 16       | 0         | 0      | 0          | 0        | 0     | 0             | 0      |
| Ha'ano        | 8     | 6           | 2      | 8     | 8        | 0         | 0      | 0          | 0        | 0     | 0             | 0      |
| Uiha          | 17    | 17          | 0      | 5     | 5        | 0         | 0      | 0          | 0        | 0     | 0             | 0      |
| 'Eua          | 0     | 0           | 0      | 17    | 15       | 2         | 0      | 0          | 0        | 0     | 0             | 0      |
| 'Eua Motu'a   | 0     | 0           | 0      | 17    | 15       | 2         | 0      | 0          | 0        | 0     | 0             | 0      |
| 'Eua Fo'ou    | 0     | 0           | 0      | 0     | 0        | 0         | 0      | 0          | 0        | 0     | 0             | 0      |
| Niuas         | 0     | 0           | 0      | 21    | 21       | 0         | 4      | 4          | 0        | 16    | 12            | 4      |
| Niuatoputapu  | 0     | 0           | 0      | 12    | 12       | 0         | 4      | 4          | 0        | 14    | 10            | 4      |
| Niuafo'ou     | 0     | 0           | 0      | 9     | 9        | 0         | 0      | 0          | 0        | 2     | 2             | 0      |

Table 70: Average value of fish sold by district and type of fishing (Tongan pa'anga) - 2015

|               | Type of Fishing (TOP\$) |                       |           |          |          |           |          |          |                    |          |            |                       |  |
|---------------|-------------------------|-----------------------|-----------|----------|----------|-----------|----------|----------|--------------------|----------|------------|-----------------------|--|
| District      |                         | Handline /<br>shallow |           | Gillnet  |          | •         | U        |          | Octopus<br>fishing | Trolling | Fish fence | Other type of fishing |  |
| Total         | \$642,603               | \$85,107              | \$194,677 | \$61,329 | \$21,662 | \$133,529 | \$63,302 | \$31,861 | \$21,506           | \$10,576 | \$6,784    | \$12,270              |  |
| Tongatapu     | \$433,432               | \$45,324              | \$151,805 | \$46,695 | \$13,059 | \$80,137  | \$42,550 | \$18,325 | \$13,360           | \$4,060  | \$6,327    | \$11,790              |  |
| Kolofo'ou     | \$208,514               | \$16,915              | \$103,540 | \$8,790  | \$940    | \$34,409  | \$25,655 | \$7,280  | \$3,125            | \$2,200  | \$2,900    | \$2,760               |  |
| Kolomotu'a    | \$33,270                | \$7,055               | \$10,590  | \$4,725  | \$1,370  | \$5,290   | \$980    | \$110    | \$2,530            | \$170    | \$180      | \$270                 |  |
| Vaini         | \$77,040                | \$8,250               | \$17,290  | \$21,970 | \$2,890  | \$11,750  | \$3,730  | \$60     | \$2,960            | \$0      | \$200      | \$7,940               |  |
| Tatakamotonga | \$21,106                | \$1,419               | \$8,410   | \$3,800  | \$1,569  | \$4,048   | \$980    | \$10     | \$350              | \$20     | \$500      | \$0                   |  |
| Lapaha        | \$52,002                | \$9,310               | \$10,540  | \$5,000  | \$3,300  | \$9,990   | \$5,290  | \$5,630  | \$470              | \$870    | \$1,412    | \$190                 |  |
| Nukunuku      | \$13,115                | \$825                 | \$470     | \$40     | \$1,510  | \$3,190   | \$1,210  | \$2,490  | \$2,255            | \$800    | \$155      | \$170                 |  |
| Kolovai       | \$28,385                | \$1,550               | \$965     | \$2,370  | \$1,480  | \$11,460  | \$4,705  | \$2,745  | \$1,670            | \$0      | \$980      | \$460                 |  |
| Vava'u        | \$70,423                | \$19,326              | \$7,544   | \$6,909  | \$2,962  | \$16,075  | \$5,114  | \$10,186 | \$630              | \$750    | \$457      | \$470                 |  |
| Neiafu        | \$17,804                | \$10,735              | \$806     | \$752    | \$500    | \$1,830   | \$270    | \$2,501  | \$160              | \$250    | \$0        | \$0                   |  |
| Pangaimotu    | \$11,808                | \$450                 | \$1,788   | \$480    | \$180    | \$5,210   | \$1,010  | \$2,690  | \$0                | \$0      | \$0        | \$0                   |  |
| Hahake        | \$14,646                | \$1,905               | \$400     | \$3,152  | \$1,241  | \$3,667   | \$159    | \$3,625  | \$0                | \$0      | \$447      | \$50                  |  |
| Leimatu'a     | \$3,728                 | \$136                 | \$160     | \$300    | \$166    | \$1,506   | \$190    | \$670    | \$0                | \$500    | \$0        | \$100                 |  |
| Hihifo        | \$7,694                 | \$2,790               | \$970     | \$840    | \$10     | \$1,264   | \$1,090  | \$470    | \$0                | \$0      | \$0        | \$260                 |  |
| Motu          | \$14,743                | \$3,310               | \$3,420   | \$1,385  | \$865    | \$2,598   | \$2,395  | \$230    | \$470              | \$0      | \$10       | \$60                  |  |

|              |           |          |                       |         |         | Type of F | ishing (TO | P\$)             |                    |          |            |                       |
|--------------|-----------|----------|-----------------------|---------|---------|-----------|------------|------------------|--------------------|----------|------------|-----------------------|
| District     |           |          | Handline /<br>deepsea | Gillnet |         | fishing   | - 3        | Reef<br>gleaning | Octopus<br>fishing | Trolling | Fish fence | Other type of fishing |
| Ha'apai      | \$110,513 | \$16,757 | \$26,328              | \$5,950 | \$4,631 | \$33,187  | \$11,828   | \$2,500          | \$7,516            | \$1,816  | \$0        | \$0                   |
| Pangai Hp    | \$34,732  | \$7,002  | \$6,295               | \$2,605 | \$2,216 | \$8,265   | \$3,359    | \$1,445          | \$3,205            | \$340    | \$0        | \$0                   |
| Foa          | \$14,259  | \$1,305  | \$3,451               | \$1,600 | \$1,805 | \$5,413   | \$545      | \$0              | \$140              | \$0      | \$0        | \$0                   |
| Lulunga      | \$16,844  | \$1,511  | \$2,408               | \$210   | \$210   | \$8,305   | \$3,240    | \$530            | \$100              | \$330    | \$0        | \$0                   |
| Mu'omu'a     | \$30,907  | \$6,028  | \$9,808               | \$100   | \$300   | \$7,240   | \$3,525    | \$80             | \$2,996            | \$830    | \$0        | \$0                   |
| Ha'ano       | \$8,075   | \$0      | \$3,450               | \$1,385 | \$100   | \$1,745   | \$100      | \$355            | \$660              | \$280    | \$0        | \$0                   |
| Uiha         | \$5,696   | \$911    | \$916                 | \$50    | \$0     | \$2,219   | \$1,059    | \$90             | \$415              | \$36     | \$0        | \$0                   |
| 'Eua         | \$15,525  | \$1,335  | \$5,220               | \$0     | \$700   | \$2,820   | \$3,020    | \$380            | \$0                | \$2,050  | \$0        | \$0                   |
| 'Eua Motu'a  | \$11,555  | \$165    | \$3,870               | \$0     | \$700   | \$2,270   | \$2,250    | \$250            | \$0                | \$2,050  | \$0        | \$0                   |
| 'Eua Fo'ou   | \$3,970   | \$1,170  | \$1,350               | \$0     | \$0     | \$550     | \$770      | \$130            | \$0                | \$0      | \$0        | \$0                   |
| Niuas        | \$12,710  | \$2,365  | \$3,780               | \$1,775 | \$310   | \$1,310   | \$790      | \$470            | \$0                | \$1,900  | \$0        | \$10                  |
| Niuatoputapu | \$12,030  | \$2,200  | \$3,780               | \$1,660 | \$310   | \$1,110   | \$590      | \$470            | \$0                | \$1,900  | \$0        | \$10                  |
| Niuafo'ou    | \$680     | \$165    | \$0                   | \$115   | \$0     | \$200     | \$200      | \$0              | \$0                | \$0      | \$0        | \$0                   |

Table 71: Season of fishing and time of fishing by number of households - 2015

|                    | Season of fishing |           |          |          |           |         |          |          |          |          |           |         |        |     |          |         |
|--------------------|-------------------|-----------|----------|----------|-----------|---------|----------|----------|----------|----------|-----------|---------|--------|-----|----------|---------|
|                    |                   |           | Total    |          |           | Α       | ll year  |          |          | Sı       | ımmer     |         |        | W   | inter    |         |
| District           | T-4-1             | D         | NIC-LA   | Day and  | T-4-1     | D       | NI: -l-+ | Day and  | T-4-1    | D        | NI: -l- + | Day and | T-4-1  | D   | N1: -1-+ | Day and |
| District           | Total             | Day       | Night    | night    | Total     | Day     | Night    | night    | Total    | Day      | Night     | night   | Total  | Day | Night    | night   |
| Total              | 2360              | 907       | 494      | 959      | 1782      | 678     | 370      | 734      | 541      | 209      | 116       | 216     | 37     | 20  | 8        | 9       |
| Tongatapu          | 980               | 371       | 215      | 394      | 788       | 282     | 168      | 338      | 178      | 86       | 42        | 50      | 14     | 3   | 5        | 6       |
| Kolofo'ou          | 286               | 108       | 69       | 109      | 251       | 93      | 58       | 100      | 31       | 14       | 11        | 6       | 4      | 1   | 0        | 3       |
| Kolomotu'a         | 96                | 23        | 26       | 47       | 83        | 16      | 23       | 44       | 12       | 7        | 2         | 3       | 1      | 0   | 1        | 0       |
| Vaini              | 137               | 41        | 21       | 75<br>46 | 107       | 28      | 16       | 63       | 26       | 12       | 3         | 11      | 4      | 1   | 2        | 1       |
| Tatakamotonga      | 74                | 11<br>102 | 17       | 46<br>56 | 48<br>178 | 5<br>91 | 11<br>35 | 32<br>53 | 24<br>24 | 6        | 5         | 13<br>4 | 2<br>0 | 0   | 1<br>0   | 1<br>0  |
| Lapaha<br>Nukunuku | 202<br>79         | 50        | 44<br>11 | 36<br>18 | 52        | 31      | 35<br>7  | 52<br>14 | 24       | 11<br>18 | 9<br>4    | 4       | 1      | 1   | 0        | 0       |
| Kolovai            | 106               | 36        | 27       | 43       | 69        | 18      | 18       | 33       | 35       | 18       | 8         | 9       | 2      | 0   | 1        | 1       |
| Vava'u             | 835               | 390       | 161      | 284      | 535       | 276     | 96       | 163      | 283      | 99       | 63        | 121     | 17     | 15  | 2        | 0       |
| Neiafu             | 214               | 88        | 53       | 73       | 68        | 23      | 16       | 29       | 129      | 50       | 35        | 44      | 17     | 15  | 2        | 0       |
| Pangaimotu         | 101               | 69        | 17       | 15       | 101       | 69      | 17       | 15       | 0        | 0        | 0         | 0       | 0      | 0   | 0        | 0       |
| Hahake             | 166               | 88        | 31       | 47       | 146       | 78      | 29       | 39       | 20       | 10       | 2         | 8       | 0      | 0   | 0        | 0       |
| Leimatu'a          | 123               | 76        | 18       | 29       | 105       | 65      | 14       | 26       | 18       | 11       | 4         | 3       | 0      | 0   | 0        | 0       |
| Hihifo             | 143               | 52        | 30       | 61       | 101       | 37      | 20       | 44       | 42       | 15       | 10        | 17      | 0      | 0   | 0        | 0       |
| Motu               | 88                | 17        | 12       | 59       | 14        | 4       | 0        | 10       | 74       | 13       | 12        | 49      | 0      | 0   | 0        | 0       |
| Ha'apai            | 317               | 56        | 101      | 160      | 254       | 40      | 90       | 124      | 58       | 14       | 10        | 34      | 5      | 2   | 1        | 2       |
| Pangai Hp          | 83                | 19        | 20       | 44       | 52        | 9       | 11       | 32       | 29       | 9        | 9         | 11      | 2      | 1   | 0        | 1       |
| Foa                | 69                | 13        | 35       | 21       | 69        | 13      | 35       | 21       | 0        | 0        | 0         | 0       | 0      | 0   | 0        | 0       |
| Lulunga            | 54                | 10        | 21       | 23       | 43        | 6       | 20       | 17       | 10       | 4        | 0         | 6       | 1      | 0   | 1        | 0       |
| Mu'omu'a           | 38                | 2         | 0        | 36       | 34        | 2       | 0        | 32       | 3        | 0        | 0         | 3       | 1      | 0   | 0        | 1       |
| Ha'ano             | 45                | 9         | 20       | 16       | 45        | 9       | 20       | 16       | 0        | 0        | 0         | 0       | 0      | 0   | 0        | 0       |
| Uiha               | 28                | 3         | 5        | 20       | 11        | 1       | 4        | 6        | 16       | 1        | 1         | 14      | 1      | 1   | 0        | 0       |
| 'Eua               | 69                | 20        | 6        | 43       | 48        | 11      | 5        | 32       | 21       | 9        | 1         | 11      | 0      | 0   | 0        | 0       |
| 'Eua Motu'a        | 36                | 14        | 6        | 16       | 18        | 5       | 5        | 8        | 18       | 9        | 1         | 8       | 0      | 0   | 0        | 0       |
| 'Eua Fo'ou         | 33                | 6         | 0        | 27       | 30        | 6       | 0        | 24       | 3        | 0        | 0         | 3       | 0      | 0   | 0        | 0       |
| Niuas              | 159               | 70        | 11       | 78       | 157       | 69      | 11       | 77       | 1        | 1        | 0         | 0       | 1      | 0   | 0        | 1       |
| Niuatoputapu       | 94                | 39        | 8        | 47       | 92        | 38      | 8        | 46       | 1        | 1        | 0         | 0       | 1      | 0   | 0        | 1       |
| Niuafo'ou          | 65                | 31        | 3        | 31       | 65        | 31      | 3        | 31       | 0        | 0        | 0         | 0       | 0      | 0   | 0        | 0       |

Table 72: Ten most common trees in town allotment (nos.) - 2015

| District      | Breadfruit | Mango | Banana | Moli  | Coconut | Sandalwood | LOUÁKAU | Pacific litchi | Plantain | Papaya |
|---------------|------------|-------|--------|-------|---------|------------|---------|----------------|----------|--------|
| TONGA         | 27168      | 24188 | 16772  | 16277 | 14765   | 13976      | 11089   | 9454           | 6529     | 6364   |
| Tongatapu     | 17948      | 18032 | 10719  | 14506 | 11238   | 9674       | 1968    | 7906           | 2542     | 3428   |
| Kolofo'ou     | 3372       | 3721  | 3742   | 664   | 3333    | 366        | 443     | 1605           | 487      | 680    |
| Kolomotu'a    | 2869       | 3131  | 2010   | 10566 | 1912    | 420        | 343     | 1486           | 336      | 656    |
| Vaini         | 3836       | 4314  | 145    | 975   | 2626    | 7918       | 254     | 1943           | 94       | 649    |
| Tatakamotonga | 2552       | 2270  | 941    | 761   | 968     | 259        | 422     | 796            | 197      | 309    |
| Lapaha        | 2108       | 1725  | 2261   | 434   | 1573    | 107        | 284     | 890            | 282      | 305    |
| Nukunuku      | 1855       | 1814  | 909    | 840   | 656     | 360        | 179     | 767            | 831      | 560    |
| Kolovai       | 1356       | 1057  | 711    | 266   | 170     | 244        | 43      | 419            | 315      | 269    |
| Vava'u        | 5204       | 3129  | 3943   | 819   | 1609    | 1079       | 4753    | 1019           | 2194     | 1383   |
| Neiafu        | 1321       | 1027  | 1531   | 195   | 621     | 258        | 539     | 258            | 773      | 628    |
| Pangaimotu    | 814        | 237   | 347    | 90    | 114     | 10         | 816     | 78             | 116      | 116    |
| Hahake        | 928        | 552   | 658    | 98    | 277     | 250        | 1519    | 259            | 233      | 237    |
| Leimatu'a     | 849        | 489   | 707    | 172   | 186     | 94         | 905     | 206            | 543      | 152    |
| Hihifo        | 774        | 454   | 636    | 99    | 192     | 181        | 682     | 142            | 490      | 201    |
| Motu          | 518        | 370   | 64     | 165   | 219     | 286        | 292     | 76             | 39       | 49     |
| Ha'apai       | 1820       | 1209  | 1008   | 152   | 641     | 281        | 2416    | 185            | 440      | 1033   |
| Pangai Hp     | 645        | 309   | 553    | 52    | 222     | 90         | 1069    | 82             | 178      | 601    |
| Foa           | 417        | 296   | 45     | 48    | 40      | 142        | 382     | 38             | 6        | 108    |
| Lulunga       | 242        | 209   | 83     | 16    | 59      | 1          | 427     | 31             | 16       | 59     |
| Mu'omu'a      | 179        | 163   | 139    | 9     | 105     | 30         | 194     | 21             | 2        | 35     |
| Ha'ano        | 148        | 103   | 33     | 15    | 35      | 12         | 171     | 0              | 114      | 106    |
| Uiha          | 189        | 129   | 155    | 12    | 180     | 6          | 173     | 13             | 124      | 124    |
| 'Eua          | 1047       | 993   | 983    | 710   | 615     | 1967       | 490     | 270            | 934      | 479    |
| 'Eua Motu'a   | 578        | 639   | 251    | 461   | 286     | 1221       | 195     | 165            | 268      | 212    |
| 'Eua Fo'ou    | 469        | 354   | 732    | 249   | 329     | 746        | 295     | 105            | 666      | 267    |
| Niuas         | 1149       | 825   | 119    | 90    | 662     | 975        | 1462    | 74             | 419      | 41     |
| Niuatoputapu  | 746        | 499   | 109    | 39    | 268     | 666        | 1238    | 59             | 399      | 25     |
| Niuafo'ou     | 403        | 326   | 10     | 51    | 394     | 309        | 224     | 15             | 20       | 16     |

Table 73: Number of trees grown in bush allotment as source of food - 2015

| Table 73: Number |         |        |            |                |       | OURCE OF | FOOD  |            |         |               |        |
|------------------|---------|--------|------------|----------------|-------|----------|-------|------------|---------|---------------|--------|
|                  |         |        |            | Pacific litchi |       |          |       | Rose apple |         | Indian        |        |
| District         | Coconut | Mango  | Breadfruit | (Tava)         | Moli  | Ifi      | Guava | (Fekika)   | Avocado | mulberry Noni | Others |
| TONGA            | 705,511 | 29,119 | 17,577     | 9,953          | 8,115 | 4,923    | 4,231 | 3,015      | 2,862   | 2,534         | 10,871 |
| Tongatapu        | 498,569 | 20,857 | 11,829     | 7,507          | 3,514 | 3,481    | 3,607 | 692        | 2,584   | 1,448         | 7,367  |
| Kolofo'ou        | 43,527  | 1,753  | 662        | 441            | 163   | 140      | 238   | 34         | 110     | 155           | 296    |
| Kolomotu'a       | 60,101  | 1,937  | 1,544      | 851            | 353   | 262      | 1,424 | 111        | 181     | 66            | 1,794  |
| Vaini            | 111,591 | 4,485  | 2,301      | 1,078          | 395   | 681      | 406   | 86         | 1,417   | 169           | 534    |
| Tatakamotonga    | 97,020  | 4,902  | 2,334      | 1,477          | 784   | 669      | 406   | 206        | 372     | 788           | 1,593  |
| Lapaha           | 136,791 | 4,272  | 2,070      | 1,983          | 1,031 | 923      | 347   | 32         | 96      | 104           | 1,915  |
| Nukunuku         | 43,362  | 2,171  | 1,876      | 937            | 592   | 488      | 682   | 169        | 279     | 146           | 826    |
| Kolovai          | 6,177   | 1,337  | 1,042      | 740            | 196   | 318      | 104   | 54         | 129     | 20            | 409    |
| Vava'u           | 188,448 | 6,592  | 4,397      | 2,140          | 2,839 | 1,084    | 516   | 1,544      | 206     | 937           | 2,900  |
| Neiafu           | 3,923   | 459    | 175        | 142            | 97    | 42       | 48    | 76         | 12      | 9             | 144    |
| Pangaimotu       | 26,235  | 983    | 647        | 348            | 592   | 57       | 12    | 108        | 40      | 24            | 225    |
| Hahake           | 49,468  | 1,341  | 823        | 464            | 699   | 189      | 210   | 356        | 72      | 553           | 731    |
| Leimatu'a        | 50,351  | 1,767  | 1,344      | 477            | 603   | 258      | 37    | 500        | 21      | 203           | 339    |
| Hihifo           | 39,234  | 1,203  | 1,051      | 295            | 269   | 289      | 110   | 436        | 26      | 119           | 1,012  |
| Motu             | 19,237  | 839    | 357        | 414            | 579   | 249      | 99    | 68         | 35      | 29            | 449    |
| Ha'apai          | 22      | 5      | 6          | 0              | 0     | 0        | 0     | 0          | 0       | 0             | 2      |
| Pangai Hp        | 12      | 5      | 1          | 0              | 0     | 0        | 0     | 0          | 0       | 0             | 2      |
| Foa              | 10      | 0      | 5          | 0              | 0     | 0        | 0     | 0          | 0       | 0             | 0      |
| Lulunga          | 0       | 0      | 0          | 0              | 0     | 0        | 0     | 0          | 0       | 0             | 0      |
| Mu'omu'a         | 0       | 0      | 0          | 0              | 0     | 0        | 0     | 0          | 0       | 0             | 0      |
| Ha'ano           | 0       | 0      | 0          | 0              | 0     | 0        | 0     | 0          | 0       | 0             | 0      |
| Uiha             | 0       | 0      | 0          | 0              | 0     | 0        | 0     | 0          | 0       | 0             | 0      |
| 'Eua             | 1,476   | 455    | 600        | 248            | 1,318 | 165      | 108   | 105        | 72      | 139           | 286    |
| 'Eua Motu'a      | 115     | 224    | 190        | 100            | 299   | 105      | 86    | 65         | 15      | 48            | 119    |
| 'Eua Fo'ou       | 1,361   | 231    | 410        | 148            | 1,019 | 60       | 22    | 40         | 57      | 91            | 167    |
| Niuas            | 16,996  | 1,210  | 745        | 58             | 444   | 193      | 0     | 674        | 0       | 10            | 316    |
| Niuatoputapu     | 12,271  | 482    | 159        | 34             | 351   | 22       | 0     | 45         | 0       | 2             | 73     |
| Niuafo'ou        | 4,725   | 728    | 586        | 24             | 93    | 171      | 0     | 629        | 0       | 8             | 243    |

Table 74: Number of trees grown for timber and high value wood in bush allotments - 2015

| Table 74: Numbe | , 0, 1,000 ; | <u> </u> |       | g va.ac |          | 1BER |      |           |       |              | HIGH VALUE WOOD |
|-----------------|--------------|----------|-------|---------|----------|------|------|-----------|-------|--------------|-----------------|
| District        | Pine         | Pulukamu | Sita  | Kauli   | Mahokani | Kofe | 'oke | Kofe pitu | Kotia | Cauli flower | Sandalwood      |
| TONGA           | 15,055       | 10,290   | 6,057 | 4,129   | 556      | 475  | 294  | 264       | 513   | 30           | 6,355           |
| Tongatapu       | 7,125        | 7,890    | 2,256 | 2,982   | 104      | 439  | 256  | 104       | 110   | 0            | 3,633           |
| Kolofo'ou       | 579          | 626      | 495   | 384     | 16       | 0    | 2    | 0         | 0     | 0            | 67              |
| Kolomotu'a      | 651          | 549      | 265   | 567     | 4        | 6    | 0    | 0         | 55    | 0            | 83              |
| Vaini           | 779          | 1,031    | 321   | 515     | 0        | 129  | 74   | 90        | 0     | 0            | 1,007           |
| Tatakamotonga   | 3,226        | 2,985    | 798   | 1,334   | 43       | 145  | 116  | 0         | 55    | 0            | 2,069           |
| Lapaha          | 799          | 1,251    | 195   | 63      | 0        | 121  | 7    | 0         | 0     | 0            | 80              |
| Nukunuku        | 431          | 1,135    | 158   | 25      | 4        | 10   | 50   | 14        | 0     | 0            | 159             |
| Kolovai         | 660          | 313      | 24    | 94      | 37       | 28   | 7    | 0         | 0     | 0            | 168             |
| Vava'u          | 978          | 1,961    | 1,279 | 489     | 180      | 36   | 0    | 160       | 390   | 30           | 1,153           |
| Neiafu          | 54           | 549      | 34    | 0       | 0        | 0    | 0    | 0         | 80    | 0            | 158             |
| Pangaimotu      | 0            | 146      | 68    | 60      | 0        | 20   | 0    | 0         | 0     | 0            | 10              |
| Hahake          | 360          | 376      | 297   | 419     | 50       | 0    | 0    | 0         | 60    | 0            | 599             |
| Leimatu'a       | 282          | 215      | 165   | 2       | 130      | 16   | 0    | 160       | 0     | 0            | 137             |
| Hihifo          | 282          | 517      | 715   | 8       | 0        | 0    | 0    | 0         | 250   | 30           | 181             |
| Motu            | 0            | 158      | 0     | 0       | 0        | 0    | 0    | 0         | 0     | 0            | 68              |
| Ha'apai         | 187          | 16       | 30    | 18      | 0        | 0    | 0    | 0         | 0     | 0            | 0               |
| Pangai Hp       | 0            | 0        | 0     | 0       | 0        | 0    | 0    | 0         | 0     | 0            | 0               |
| Foa             | 187          | 16       | 30    | 18      | 0        | 0    | 0    | 0         | 0     | 0            | 0               |
| Lulunga         | 0            | 0        | 0     | 0       | 0        | 0    | 0    | 0         | 0     | 0            | 0               |
| Mu'omu'a        | 0            | 0        | 0     | 0       | 0        | 0    | 0    | 0         | 0     | 0            | 0               |
| Ha'ano          | 0            | 0        | 0     | 0       | 0        | 0    | 0    | 0         | 0     | 0            | 0               |
| Uiha            | 0            | 0        | 0     | 0       | 0        | 0    | 0    | 0         | 0     | 0            | 0               |
| 'Eua            | 6,765        | 423      | 2,492 | 600     | 272      | 0    | 38   | 0         | 13    | 0            | 1,564           |
| 'Eua Motu'a     | 2,001        | 59       | 1,108 | 16      | 209      | 0    | 0    | 0         | 5     | 0            | 979             |
| 'Eua Fo'ou      | 4,764        | 364      | 1,384 | 584     | 63       | 0    | 38   | 0         | 8     | 0            | 585             |
| Niuas           | 0            | 0        | 0     | 40      | 0        | 0    | 0    | 0         | 0     | 0            | 5               |
| Niuatoputapu    | 0            | 0        | 0     | 0       | 0        | 0    | 0    | 0         | 0     | 0            | 0               |
| Niuafo'ou       | 0            | 0        | 0     | 40      | 0        | 0    | 0    | 0         | 0     | 0            | 5               |

Table 75: Number of trees with a purpose for handicrafts in bush allotments - 2015

| Table 73. Nulliber 0 |         |       |         |        |     | ANDICRAFT | S   |            |       |      |                   |
|----------------------|---------|-------|---------|--------|-----|-----------|-----|------------|-------|------|-------------------|
| District             | LOUÁKAU | Fau   | Fanakio | Paongo | Kie | Pipi tui  | Fa  | Kalosipani | Olive | Huni | Other Handicrafts |
| TONGA                | 16,355  | 7,976 | 7,363   | 2,022  | 379 | 366       | 262 | 140        | 134   | 129  | 320               |
| Tongatapu            | 1,872   | 3,872 | 105     | 143    | 108 | 78        | 184 | 140        | 134   | 128  | 291               |
| Kolofo'ou            | 267     | 580   | 0       | 30     | 11  | 4         | 50  | 0          | 8     | 0    | 16                |
| Kolomotu'a           | 104     | 1,121 | 105     | 8      | 1   | 6         | 0   | 0          | 2     | 2    | 50                |
| Vaini                | 484     | 521   | 0       | 58     | 81  | 16        | 9   | 0          | 0     | 5    | 41                |
| Tatakamotonga        | 537     | 555   | 0       | 5      | 4   | 18        | 118 | 131        | 122   | 121  | 79                |
| Lapaha               | 237     | 503   | 0       | 4      | 0   | 0         | 0   | 0          | 0     | 0    | 6                 |
| Nukunuku             | 172     | 402   | 0       | 38     | 11  | 23        | 7   | 2          | 2     | 0    | 81                |
| Kolovai              | 71      | 190   | 0       | 0      | 0   | 11        | 0   | 7          | 0     | 0    | 18                |
| Vava'u               | 11,098  | 1,224 | 70      | 1,873  | 271 | 254       | 78  | 0          | 0     | 1    | 7                 |
| Neiafu               | 298     | 177   | 0       | 0      | 0   | 4         | 10  | 0          | 0     | 0    | 2                 |
| Pangaimotu           | 1,487   | 172   | 0       | 354    | 40  | 27        | 0   | 0          | 0     | 0    | 0                 |
| Hahake               | 3,227   | 270   | 70      | 135    | 0   | 16        | 0   | 0          | 0     | 0    | 5                 |
| Leimatu'a            | 3,611   | 181   | 0       | 720    | 118 | 48        | 0   | 0          | 0     | 0    | 0                 |
| Hihifo               | 2,124   | 126   | 0       | 664    | 113 | 159       | 68  | 0          | 0     | 1    | 0                 |
| Motu                 | 351     | 298   | 0       | 0      | 0   | 0         | 0   | 0          | 0     | 0    | 0                 |
| Ha'apai              | 20      | 0     | 0       | 0      | 0   | 0         | 0   | 0          | 0     | 0    | 0                 |
| Pangai Hp            | 20      | 0     | 0       | 0      | 0   | 0         | 0   | 0          | 0     | 0    | 0                 |
| Foa                  | 0       | 0     | 0       | 0      | 0   | 0         | 0   | 0          | 0     | 0    | 0                 |
| Lulunga              | 0       | 0     | 0       | 0      | 0   | 0         | 0   | 0          | 0     | 0    | 0                 |
| Mu'omu'a             | 0       | 0     | 0       | 0      | 0   | 0         | 0   | 0          | 0     | 0    | 0                 |
| Ha'ano               | 0       | 0     | 0       | 0      | 0   | 0         | 0   | 0          | 0     | 0    | 0                 |
| Uiha                 | 0       | 0     | 0       | 0      | 0   | 0         | 0   | 0          | 0     | 0    | 0                 |
| 'Eua                 | 2,406   | 273   | 0       | 6      | 0   | 34        | 0   | 0          | 0     | 0    | 22                |
| 'Eua Motu'a          | 209     | 273   | 0       | 6      | 0   | 26        | 0   | 0          | 0     | 0    | 22                |
| 'Eua Fo'ou           | 2,197   | 0     | 0       | 0      | 0   | 8         | 0   | 0          | 0     | 0    | 0                 |
| Niuas                | 959     | 2,607 | 7,188   | 0      | 0   | 0         | 0   | 0          | 0     | 0    | 0                 |
| Niuatoputapu         | 403     | 674   | 0       | 0      | 0   | 0         | 0   | 0          | 0     | 0    | 0                 |
| Niuafo'ou            | 556     | 1,933 | 7,188   | 0      | 0   | 0         | 0   | 0          | 0     | 0    | 0                 |

Table 76: Number of trees with a purpose for medicine in bush allotments - 2015

| Table 76: Number |        | •      | •           |        |       | MEDICINA    | ٩L      |             |                |       |        |
|------------------|--------|--------|-------------|--------|-------|-------------|---------|-------------|----------------|-------|--------|
|                  |        |        |             |        |       |             |         |             | Milo milo tahi | Pua   |        |
| District         | Tavahi | Toi    | Siale tonga | Tuitui | Fo'ui | Manonu kahi | Sipaisi | Ylang Ylang | (Niuas)        | tonga | Others |
| TONGA            | 37,334 | 15,473 | 13,314      | 1,912  | 1,298 | 1,283       | 1,257   | 669         | 505            | 468   | 1,830  |
| Tongatapu        | 3,197  | 342    | 11,869      | 1,189  | 64    | 46          | 308     | 520         | 15             | 150   | 997    |
| Kolofo'ou        | 465    | 18     | 1,066       | 13     | 0     | 11          | 0       | 2           | 0              | 3     | 63     |
| Kolomotu'a       | 282    | 4      | 8           | 111    | 0     | 0           | 0       | 45          | 0              | 8     | 68     |
| Vaini            | 732    | 26     | 1,109       | 163    | 0     | 3           | 45      | 229         | 4              | 15    | 86     |
| Tatakamotonga    | 879    | 150    | 1,352       | 659    | 32    | 30          | 256     | 160         | 0              | 66    | 33     |
| Lapaha           | 563    | 135    | 8,137       | 30     | 32    | 0           | 6       | 54          | 0              | 7     | 655    |
| Nukunuku         | 141    | 9      | 10          | 142    | 0     | 2           | 1       | 14          | 10             | 33    | 71     |
| Kolovai          | 135    | 0      | 187         | 71     | 0     | 0           | 0       | 16          | 1              | 18    | 21     |
| Vava'u           | 28,557 | 14,265 | 1,445       | 588    | 1,233 | 933         | 497     | 148         | 0              | 8     | 604    |
| Neiafu           | 970    | 482    | 12          | 4      | 0     | 0           | 5       | 7           | 0              | 0     | 7      |
| Pangaimotu       | 1,748  | 1,136  | 0           | 0      | 30    | 0           | 88      | 8           | 0              | 0     | 26     |
| Hahake           | 8,755  | 1,928  | 212         | 192    | 20    | 43          | 8       | 84          | 0              | 4     | 245    |
| Leimatu'a        | 6,341  | 3,042  | 474         | 59     | 15    | 58          | 50      | 30          | 0              | 4     | 116    |
| Hihifo           | 5,296  | 4,618  | 461         | 318    | 1,148 | 832         | 346     | 7           | 0              | 0     | 192    |
| Motu             | 5,447  | 3,059  | 286         | 15     | 20    | 0           | 0       | 12          | 0              | 0     | 18     |
| Ha'apai          | 0      | 0      | 0           | 0      | 0     | 0           | 0       | 0           | 0              | 0     | 0      |
| Pangai Hp        | 0      | 0      | 0           | 0      | 0     | 0           | 0       | 0           | 0              | 0     | 0      |
| Foa              | 0      | 0      | 0           | 0      | 0     | 0           | 0       | 0           | 0              | 0     | 0      |
| Lulunga          | 0      | 0      | 0           | 0      | 0     | 0           | 0       | 0           | 0              | 0     | 0      |
| Mu'omu'a         | 0      | 0      | 0           | 0      | 0     | 0           | 0       | 0           | 0              | 0     | 0      |
| Ha'ano           | 0      | 0      | 0           | 0      | 0     | 0           | 0       | 0           | 0              | 0     | 0      |
| Uiha             | 0      | 0      | 0           | 0      | 0     | 0           | 0       | 0           | 0              | 0     | 0      |
| 'Eua             | 952    | 83     | 0           | 4      | 0     | 181         | 316     | 1           | 0              | 10    | 8      |
| 'Eua Motu'a      | 471    | 55     | 0           | 4      | 0     | 121         | 12      | 0           | 0              | 10    | 6      |
| 'Eua Fo'ou       | 481    | 28     | 0           | 0      | 0     | 60          | 304     | 1           | 0              | 0     | 2      |
| Niuas            | 4,628  | 783    | 0           | 131    | 1     | 123         | 136     | 0           | 490            | 300   | 221    |
| Niuatoputapu     | 1,665  | 30     | 0           | 0      | 0     | 0           | 0       | 0           | 0              | 300   | 1      |
| Niuafo'ou        | 2,963  | 753    | 0           | 131    | 1     | 123         | 136     | 0           | 490            | 0     | 220    |

Table 77: Number of trees with a purpose for other uses in bush allotments - 2015

|               | ber of trees with a p | •       |       |                |       | THER US | SES    |                  |                 |       |        |
|---------------|-----------------------|---------|-------|----------------|-------|---------|--------|------------------|-----------------|-------|--------|
| District      | Siale mohemohe        | Loupata | Koka  | Ngatata (kula) | Motou | Lopa    | Ngatae | Tropical America | Malolo masikoka | Piti  | Others |
| TONGA         | 25,829                | 16,403  | 7,628 | 5,319          | 4,895 | 3,756   | 2,293  | 1,563            | 1,186           | 1,099 | 10,162 |
| Tongatapu     | 18,455                | 3,142   | 3,477 | 415            | 77    | 218     | 232    | 51               | 81              | 0     | 3,095  |
| Kolofo'ou     | 2,451                 | 376     | 184   | 0              | 0     | 3       | 15     | 0                | 21              | 0     | 200    |
| Kolomotu'a    | 569                   | 560     | 421   | 0              | 63    | 39      | 34     | 31               | 12              | 0     | 258    |
| Vaini         | 120                   | 469     | 843   | 11             | 0     | 55      | 21     | 0                | 14              | 0     | 496    |
| Tatakamotonga | 2,350                 | 820     | 693   | 306            | 0     | 43      | 26     | 14               | 8               | 0     | 982    |
| Lapaha        | 12,942                | 646     | 527   | 98             | 0     | 43      | 8      | 1                | 5               | 0     | 248    |
| Nukunuku      | 23                    | 221     | 520   | 0              | 14    | 28      | 106    | 5                | 16              | 0     | 437    |
| Kolovai       | 0                     | 50      | 289   | 0              | 0     | 7       | 22     | 0                | 5               | 0     | 474    |
| Vava'u        | 7,052                 | 11,657  | 4,038 | 4,654          | 4,818 | 3,493   | 2,052  | 1,412            | 1,077           | 948   | 6,271  |
| Neiafu        | 0                     | 153     | 271   | 164            | 10    | 12      | 2      | 0                | 124             | 0     | 263    |
| Pangaimotu    | 929                   | 1,206   | 219   | 132            | 330   | 593     | 611    | 100              | 174             | 114   | 328    |
| Hahake        | 1,706                 | 4,027   | 374   | 1,650          | 815   | 231     | 725    | 623              | 335             | 0     | 1,874  |
| Leimatu'a     | 353                   | 2,625   | 454   | 584            | 1,158 | 374     | 595    | 60               | 221             | 20    | 765    |
| Hihifo        | 2,946                 | 3,145   | 2,285 | 1,131          | 2,180 | 1,969   | 119    | 629              | 202             | 814   | 2,461  |
| Motu          | 1,118                 | 501     | 435   | 993            | 325   | 314     | 0      | 0                | 21              | 0     | 580    |
| Ha'apai       | 0                     | 0       | 0     | 0              | 0     | 0       | 0      | 0                | 0               | 0     | 24     |
| Pangai Hp     | 0                     | 0       | 0     | 0              | 0     | 0       | 0      | 0                | 0               | 0     | 0      |
| Foa           | 0                     | 0       | 0     | 0              | 0     | 0       | 0      | 0                | 0               | 0     | 24     |
| Lulunga       | 0                     | 0       | 0     | 0              | 0     | 0       | 0      | 0                | 0               | 0     | 0      |
| Mu'omu'a      | 0                     | 0       | 0     | 0              | 0     | 0       | 0      | 0                | 0               | 0     | 0      |
| Ha'ano        | 0                     | 0       | 0     | 0              | 0     | 0       | 0      | 0                | 0               | 0     | 0      |
| Uiha          | 0                     | 0       | 0     | 0              | 0     | 0       | 0      | 0                | 0               | 0     | 0      |
| 'Eua          | 211                   | 131     | 74    | 66             | 0     | 3       | 3      | 100              | 14              | 151   | 210    |
| 'Eua Motu'a   | 11                    | 128     | 70    | 66             | 0     | 3       | 0      | 100              | 11              | 151   | 147    |
| 'Eua Fo'ou    | 200                   | 3       | 4     | 0              | 0     | 0       | 3      | 0                | 3               | 0     | 63     |
| Niuas         | 111                   | 1,473   | 39    | 184            | 0     | 42      | 6      | 0                | 14              | 0     | 562    |
| Niuatoputapu  | 0                     | 253     | 30    | 150            | 0     | 0       | 0      | 0                | 0               | 0     | 208    |
| Niuafo'ou     | 111                   | 1,220   | 9     | 34             | 0     | 42      | 6      | 0                | 14              | 0     | 354    |

Table 78: Number of households growing trees with a purpose as source of food in bush allotments - 2015

|               | SOURCE OF FOOD |       |            |                |       |       |         |       |     |       |        |  |
|---------------|----------------|-------|------------|----------------|-------|-------|---------|-------|-----|-------|--------|--|
|               |                |       |            |                |       |       |         | Rose  |     |       |        |  |
| District      | Coconut        | Mango | Breadfruit | Pacific litchi | Ifi   | Moli  | Avocado | apple | Vi  | Guava | Others |  |
| TONGA         | 5,605          | 4,991 | 3,064      | 2,199          | 1,362 | 1,200 | 586     | 549   | 335 | 325   | 1,124  |  |
| Tongatapu     | 4,389          | 3,959 | 2,349      | 1,719          | 1,063 | 695   | 528     | 244   | 202 | 273   | 838    |  |
| Kolofo'ou     | 512            | 325   | 152        | 120            | 36    | 31    | 37      | 16    | 16  | 18    | 41     |  |
| Kolomotu'a    | 622            | 459   | 309        | 236            | 89    | 91    | 46      | 56    | 38  | 48    | 138    |  |
| Vaini         | 1,101          | 896   | 450        | 259            | 241   | 114   | 146     | 35    | 34  | 35    | 126    |  |
| Tatakamotonga | 802            | 626   | 355        | 247            | 179   | 111   | 92      | 23    | 23  | 29    | 170    |  |
| Lapaha        | 807            | 667   | 349        | 337            | 192   | 144   | 37      | 16    | 23  | 32    | 102    |  |
| Nukunuku      | 475            | 634   | 486        | 310            | 209   | 143   | 122     | 77    | 40  | 86    | 182    |  |
| Kolovai       | 70             | 352   | 248        | 210            | 117   | 61    | 48      | 21    | 28  | 25    | 79     |  |
| Vava'u        | 1,043          | 799   | 541        | 379            | 213   | 285   | 32      | 246   | 98  | 42    | 207    |  |
| Neiafu        | 72             | 62    | 40         | 32             | 15    | 21    | 3       | 17    | 9   | 3     | 25     |  |
| Pangaimotu    | 134            | 106   | 76         | 46             | 10    | 48    | 5       | 21    | 7   | 1     | 23     |  |
| Hahake        | 260            | 174   | 111        | 91             | 50    | 55    | 7       | 65    | 15  | 15    | 53     |  |
| Leimatu'a     | 271            | 240   | 167        | 82             | 58    | 66    | 8       | 84    | 14  | 6     | 37     |  |
| Hihifo        | 181            | 128   | 101        | 60             | 40    | 35    | 7       | 40    | 30  | 8     | 44     |  |
| Motu          | 125            | 89    | 46         | 68             | 40    | 60    | 2       | 19    | 23  | 9     | 25     |  |
| Ha'apai       | 2              | 1     | 2          | 0              | 0     | 0     | 0       | 0     | 0   | 0     | 2      |  |
| Pangai Hp     | 1              | 1     | 1          | 0              | 0     | 0     | 0       | 0     | 0   | 0     | 2      |  |
| Foa           | 1              | 0     | 1          | 0              | 0     | 0     | 0       | 0     | 0   | 0     | 0      |  |
| Lulunga       | 0              | 0     | 0          | 0              | 0     | 0     | 0       | 0     | 0   | 0     | 0      |  |
| Mu'omu'a      | 0              | 0     | 0          | 0              | 0     | 0     | 0       | 0     | 0   | 0     | 0      |  |
| Ha'ano        | 0              | 0     | 0          | 0              | 0     | 0     | 0       | 0     | 0   | 0     | 0      |  |
| Uiha          | 0              | 0     | 0          | 0              | 0     | 0     | 0       | 0     | 0   | 0     | 0      |  |
| 'Eua          | 61             | 130   | 116        | 84             | 67    | 175   | 26      | 33    | 11  | 10    | 60     |  |
| 'Eua Motu'a   | 8              | 67    | 50         | 44             | 46    | 56    | 8       | 22    | 7   | 7     | 27     |  |
| 'Eua Fo'ou    | 53             | 63    | 66         | 40             | 21    | 119   | 18      | 11    | 4   | 3     | 33     |  |
| Niuas         | 110            | 102   | 56         | 17             | 19    | 45    | 0       | 26    | 24  | 0     | 17     |  |
| Niuatoputapu  | 64             | 54    | 21         | 9              | 9     | 33    | 0       | 10    | 21  | 0     | 2      |  |
| Niuafo'ou     | 46             | 48    | 35         | 8              | 10    | 12    | 0       | 16    | 3   | 0     | 15     |  |

Table 79: Number of households growing trees with a purpose for timber and high value wood in bush allotments - 2015

| Table 75. Number of |      | 88       |      | <b>F F</b> |      | TIMBER   |      |       |           | 013       | HIGH VALUE |
|---------------------|------|----------|------|------------|------|----------|------|-------|-----------|-----------|------------|
| District            | Pine | Pulukamu | Sita | Kauli      | 'oke | Mahokani | Kofe | Kotia | Kofe pitu | Sita kula | Sandalwood |
| TONGA               | 403  | 351      | 211  | 98         | 36   | 21       | 25   | 11    | 9         | 3         | 209        |
| Tongatapu           | 196  | 240      | 68   | 52         | 33   | 11       | 23   | 3     | 7         | 3         | 96         |
| Kolofo'ou           | 20   | 23       | 7    | 3          | 1    | 1        | 0    | 0     | 0         | 1         | 12         |
| Kolomotu'a          | 20   | 18       | 8    | 10         | 0    | 1        | 1    | 1     | 0         | 1         | 11         |
| Vaini               | 28   | 52       | 14   | 13         | 12   | 0        | 10   | 0     | 6         | 1         | 10         |
| Tatakamotonga       | 58   | 60       | 13   | 16         | 11   | 3        | 5    | 2     | 0         | 0         | 24         |
| Lapaha              | 22   | 34       | 8    | 5          | 1    | 0        | 3    | 0     | 0         | 0         | 12         |
| Nukunuku            | 29   | 39       | 15   | 1          | 5    | 3        | 2    | 0     | 1         | 0         | 16         |
| Kolovai             | 19   | 14       | 3    | 4          | 3    | 3        | 2    | 0     | 0         | 0         | 11         |
| Vava'u              | 22   | 67       | 55   | 17         | 0    | 4        | 2    | 4     | 2         | 0         | 31         |
| Neiafu              | 1    | 7        | 3    | 0          | 0    | 0        | 0    | 1     | 0         | 0         | 7          |
| Pangaimotu          | 0    | 8        | 2    | 4          | 0    | 0        | 1    | 0     | 0         | 0         | 1          |
| Hahake              | 9    | 23       | 20   | 11         | 0    | 1        | 0    | 1     | 0         | 0         | 6          |
| Leimatu'a           | 5    | 12       | 14   | 1          | 0    | 3        | 1    | 0     | 2         | 0         | 3          |
| Hihifo              | 7    | 13       | 16   | 1          | 0    | 0        | 0    | 2     | 0         | 0         | 9          |
| Motu                | 0    | 4        | 0    | 0          | 0    | 0        | 0    | 0     | 0         | 0         | 5          |
| Ha'apai             | 10   | 2        | 1    | 2          | 0    | 0        | 0    | 0     | 0         | 0         | 0          |
| Pangai Hp           | 0    | 0        | 0    | 0          | 0    | 0        | 0    | 0     | 0         | 0         | 0          |
| Foa                 | 10   | 2        | 1    | 2          | 0    | 0        | 0    | 0     | 0         | 0         | 0          |
| Lulunga             | 0    | 0        | 0    | 0          | 0    | 0        | 0    | 0     | 0         | 0         | 0          |
| Mu'omu'a            | 0    | 0        | 0    | 0          | 0    | 0        | 0    | 0     | 0         | 0         | 0          |
| Ha'ano              | 0    | 0        | 0    | 0          | 0    | 0        | 0    | 0     | 0         | 0         | 0          |
| Uiha                | 0    | 0        | 0    | 0          | 0    | 0        | 0    | 0     | 0         | 0         | 0          |
| 'Eua                | 175  | 42       | 87   | 25         | 3    | 6        | 0    | 4     | 0         | 0         | 81         |
| 'Eua Motu'a         | 60   | 18       | 39   | 4          | 0    | 3        | 0    | 2     | 0         | 0         | 54         |
| 'Eua Fo'ou          | 115  | 24       | 48   | 21         | 3    | 3        | 0    | 2     | 0         | 0         | 27         |
| Niuas               | 0    | 0        | 0    | 2          | 0    | 0        | 0    | 0     | 0         | 0         | 1          |
| Niuatoputapu        | 0    | 0        | 0    | 0          | 0    | 0        | 0    | 0     | 0         | 0         | 0          |
| Niuafo'ou           | 0    | 0        | 0    | 2          | 0    | 0        | 0    | 0     | 0         | 0         | 1          |

Table 80: Number of households growing trees with a purpose for handicrafts in bush allotments -2015

| 1 able 80: Number of | lousenoius | 51 0 Willig ti ces | with a par | 303C 101 11C |          | DICRAFTS | othichts 2 | 013 |      |            |        |
|----------------------|------------|--------------------|------------|--------------|----------|----------|------------|-----|------|------------|--------|
| District             | Fau        | LOUÁKAU            | Paongo     | Fanakio      | Pipi tui | Hehea    | Kie        | Fa  | Huni | Kalosipani | Others |
| TONGA                | 416        | 401                | 80         | 68           | 57       | 37       | 25         | 20  | 6    | 6          | 6      |
| Tongatapu            | 303        | 96                 | 18         | 1            | 41       | 33       | 12         | 14  | 5    | 6          | 5      |
| Kolofo'ou            | 55         | 17                 | 3          | 0            | 3        | 4        | 3          | 2   | 0    | 0          | 1      |
| Kolomotu'a           | 64         | 8                  | 2          | 1            | 5        | 8        | 1          | 0   | 1    | 0          | 1      |
| Vaini                | 54         | 26                 | 6          | 0            | 10       | 4        | 5          | 5   | 1    | 0          | 3      |
| Tatakamotonga        | 39         | 24                 | 1          | 0            | 4        | 9        | 1          | 5   | 3    | 2          | 0      |
| Lapaha               | 21         | 10                 | 1          | 0            | 0        | 2        | 0          | 0   | 0    | 0          | 0      |
| Nukunuku             | 53         | 6                  | 5          | 0            | 13       | 5        | 2          | 2   | 0    | 2          | 0      |
| Kolovai              | 17         | 5                  | 0          | 0            | 6        | 1        | 0          | 0   | 0    | 2          | 0      |
| Vava'u               | 50         | 233                | 61         | 1            | 11       | 3        | 13         | 6   | 1    | 0          | 0      |
| Neiafu               | 6          | 10                 | 0          | 0            | 2        | 1        | 0          | 1   | 0    | 0          | 0      |
| Pangaimotu           | 8          | 35                 | 10         | 0            | 2        | 0        | 2          | 0   | 0    | 0          | 0      |
| Hahake               | 8          | 45                 | 3          | 1            | 3        | 2        | 0          | 0   | 0    | 0          | 0      |
| Leimatu'a            | 15         | 63                 | 18         | 0            | 1        | 0        | 4          | 0   | 0    | 0          | 0      |
| Hihifo               | 4          | 72                 | 30         | 0            | 3        | 0        | 7          | 5   | 1    | 0          | 0      |
| Motu                 | 9          | 8                  | 0          | 0            | 0        | 0        | 0          | 0   | 0    | 0          | 0      |
| Ha'apai              | 0          | 1                  | 0          | 0            | 0        | 0        | 0          | 0   | 0    | 0          | 0      |
| Pangai Hp            | 0          | 1                  | 0          | 0            | 0        | 0        | 0          | 0   | 0    | 0          | 0      |
| Foa                  | 0          | 0                  | 0          | 0            | 0        | 0        | 0          | 0   | 0    | 0          | 0      |
| Lulunga              | 0          | 0                  | 0          | 0            | 0        | 0        | 0          | 0   | 0    | 0          | 0      |
| Mu'omu'a             | 0          | 0                  | 0          | 0            | 0        | 0        | 0          | 0   | 0    | 0          | 0      |
| Ha'ano               | 0          | 0                  | 0          | 0            | 0        | 0        | 0          | 0   | 0    | 0          | 0      |
| Uiha                 | 0          | 0                  | 0          | 0            | 0        | 0        | 0          | 0   | 0    | 0          | 0      |
| 'Eua                 | 23         | 63                 | 1          | 0            | 5        | 1        | 0          | 0   | 0    | 0          | 1      |
| 'Eua Motu'a          | 23         | 15                 | 1          | 0            | 4        | 1        | 0          | 0   | 0    | 0          | 1      |
| 'Eua Fo'ou           | 0          | 48                 | 0          | 0            | 1        | 0        | 0          | 0   | 0    | 0          | 0      |
| Niuas                | 40         | 8                  | 0          | 66           | 0        | 0        | 0          | 0   | 0    | 0          | 0      |
| Niuatoputapu         | 11         | 2                  | 0          | 0            | 0        | 0        | 0          | 0   | 0    | 0          | 0      |
| Niuafo'ou            | 29         | 6                  | 0          | 66           | 0        | 0        | 0          | 0   | 0    | 0          | 0      |

Table 81: Number of households growing trees with a purpose for medicine in bush allotments - 2015

| Table 81: Number | or nous. | onorao gr | owing trees wi | in a parpose i |         | MEDICN/ |                |         |          |           |         |
|------------------|----------|-----------|----------------|----------------|---------|---------|----------------|---------|----------|-----------|---------|
|                  |          |           |                | Manonu         | Heilala |         | Milo milo tahi |         |          |           | Other   |
| District         | Tavahi   | Tuitui    | Siale tonga    | kahi           | mo'onia | Uhi     | (Niuas)        | Mangele | Volovalo | Langakali | Medical |
| TONGA            | 1,113    | 201       | 110            | 71             | 48      | 33      | 18             | 13      | 9        | 8         | 29      |
| Tongatapu        | 257      | 164       | 86             | 6              | 48      | 30      | 4              | 11      | 6        | 8         | 24      |
| Kolofo'ou        | 30       | 5         | 5              | 2              | 3       | 4       | 0              | 0       | 0        | 2         | 3       |
| Kolomotu'a       | 35       | 30        | 1              | 0              | 6       | 3       | 0              | 1       | 1        | 1         | 6       |
| Vaini            | 57       | 26        | 10             | 2              | 7       | 6       | 1              | 4       | 0        | 0         | 1       |
| Tatakamotonga    | 38       | 34        | 11             | 1              | 11      | 3       | 0              | 1       | 3        | 2         | 2       |
| Lapaha           | 42       | 12        | 51             | 0              | 4       | 1       | 0              | 1       | 0        | 0         | 3       |
| Nukunuku         | 39       | 43        | 1              | 1              | 9       | 12      | 2              | 4       | 0        | 2         | 8       |
| Kolovai          | 16       | 14        | 7              | 0              | 8       | 1       | 1              | 0       | 2        | 1         | 1       |
| Vava'u           | 704      | 31        | 24             | 15             | 0       | 0       | 0              | 1       | 3        | 0         | 5       |
| Neiafu           | 43       | 1         | 1              | 0              | 0       | 0       | 0              | 0       | 1        | 0         | 0       |
| Pangaimotu       | 74       | 0         | 0              | 0              | 0       | 0       | 0              | 0       | 1        | 0         | 1       |
| Hahake           | 173      | 9         | 5              | 3              | 0       | 0       | 0              | 0       | 1        | 0         | 3       |
| Leimatu'a        | 186      | 7         | 14             | 4              | 0       | 0       | 0              | 1       | 0        | 0         | 1       |
| Hihifo           | 147      | 12        | 3              | 8              | 0       | 0       | 0              | 0       | 0        | 0         | 0       |
| Motu             | 81       | 2         | 1              | 0              | 0       | 0       | 0              | 0       | 0        | 0         | 0       |
| Ha'apai          | 0        | 0         | 0              | 0              | 0       | 0       | 0              | 0       | 0        | 0         | 0       |
| Pangai Hp        | 0        | 0         | 0              | 0              | 0       | 0       | 0              | 0       | 0        | 0         | 0       |
| Foa              | 0        | 0         | 0              | 0              | 0       | 0       | 0              | 0       | 0        | 0         | 0       |
| Lulunga          | 0        | 0         | 0              | 0              | 0       | 0       | 0              | 0       | 0        | 0         | 0       |
| Mu'omu'a         | 0        | 0         | 0              | 0              | 0       | 0       | 0              | 0       | 0        | 0         | 0       |
| Ha'ano           | 0        | 0         | 0              | 0              | 0       | 0       | 0              | 0       | 0        | 0         | 0       |
| Uiha             | 0        | 0         | 0              | 0              | 0       | 0       | 0              | 0       | 0        | 0         | 0       |
| 'Eua             | 91       | 2         | 0              | 41             | 0       | 2       | 0              | 1       | 0        | 0         | 0       |
| 'Eua Motu'a      | 60       | 2         | 0              | 28             | 0       | 1       | 0              | 1       | 0        | 0         | 0       |
| 'Eua Fo'ou       | 31       | 0         | 0              | 13             | 0       | 1       | 0              | 0       | 0        | 0         | 0       |
| Niuas            | 61       | 4         | 0              | 9              | 0       | 1       | 14             | 0       | 0        | 0         | 0       |
| Niuatoputapu     | 21       | 0         | 0              | 0              | 0       | 1       | 0              | 0       | 0        | 0         | 0       |
| Niuafo'ou        | 40       | 4         | 0              | 9              | 0       | 0       | 14             | 0       | 0        | 0         | 0       |

Table 82: Number of households growing trees with a purpose for other uses in bush allotments

|               |           | <u> </u> | c   | <b>,</b> | vicii a pui pose ioi o |       | OTHERS  |                |               |                 |        |
|---------------|-----------|----------|-----|----------|------------------------|-------|---------|----------------|---------------|-----------------|--------|
| District      | Koka      | Loupata  | Toi | Lopa     | Siale mohemohe         | Motou | Ngatae  | Ngatata (kula) | Pili-nut tree | Malolo masikoka | Others |
| TONGA         | 988       | 748      | 656 | 223      | 222                    | 173   | 149     | 133            | 111           | 107             | 944    |
| Tongatapu     | 688       | 374      | 57  | 82       | 130                    | 4     | 56      | 9              | 21            | 28              | 516    |
| Kolofo'ou     | 44        | 37       | 4   | 2        | 22                     | 0     | 6       | 0              | 0             | 4               | 34     |
| Kolomotu'a    | 94        | 70       | 3   | 13       | 15                     | 3     | 12      | 0              | 7             | 6               | 81     |
| Vaini         | 141       | 74       | 10  | 24       | 8                      | 0     | 5       | 2              | 9             | 4               | 103    |
| Tatakamotonga | 85        | 65       | 16  | 10       | 7                      | 0     | 6       | 3              | 3             | 3               | 111    |
| Lapaha        | 106       | 78       | 21  | 13       | 76                     | 0     | 3       | 4              | 0             | 3               | 67     |
| Nukunuku      | 142<br>76 | 40       | 3   | 16       | 2                      | 0     | 22<br>2 | 0              | 2             | 6               | 90     |
| Kolovai       |           | 10       | 0   | 4        | 0                      | •     |         | 0              | 0             | 2               | 30     |
| Vava'u        | 266       | 314      | 552 | 130      | 71                     | 169   | 90      | 110            | 83            | 70              | 339    |
| Neiafu        | 30        | 13       | 31  | 2        | 0                      | 4     | 1       | 6              | 7             | 5               | 28     |
| Pangaimotu    | 15        | 63       | 62  | 39       | 20                     | 19    | 26      | 7              | 3             | 5               | 34     |
| Hahake        | 56        | 73       | 114 | 18       | 12                     | 34    | 29      | 36             | 13            | 24              | 89     |
| Leimatu'a     | 52        | 92       | 144 | 40       | 9                      | 48    | 31      | 18             | 34            | 24              | 75     |
| Hihifo        | 76        | 55       | 129 | 24       | 20                     | 48    | 3       | 24             | 23            | 9               | 80     |
| Motu          | 37        | 18       | 72  | 7        | 10                     | 16    | 0       | 19             | 3             | 3               | 33     |
| Ha'apai       | 0         | 0        | 0   | 0        | 0                      | 0     | 0       | 0              | 0             | 0               | 1      |
| Pangai Hp     | 0         | 0        | 0   | 0        | 0                      | 0     | 0       | 0              | 0             | 0               | 0      |
| Foa           | 0         | 0        | 0   | 0        | 0                      | 0     | 0       | 0              | 0             | 0               | 1      |
| Lulunga       | 0         | 0        | 0   | 0        | 0                      | 0     | 0       | 0              | 0             | 0               | 0      |
| Mu'omu'a      | 0         | 0        | 0   | 0        | 0                      | 0     | 0       | 0              | 0             | 0               | 0      |
| Ha'ano        | 0         | 0        | 0   | 0        | 0                      | 0     | 0       | 0              | 0             | 0               | 0      |
| Uiha          | 0         | 0        | 0   | 0        | 0                      | 0     | 0       | 0              | 0             | 0               | 0      |
| 'Eua          | 27        | 32       | 23  | 3        | 13                     | 0     | 1       | 9              | 7             | 5               | 63     |
| 'Eua Motu'a   | 26        | 31       | 18  | 3        | 2                      | 0     | 0       | 9              | 6             | 3               | 39     |
| 'Eua Fo'ou    | 1         | 1        | 5   | 0        | 11                     | 0     | 1       | 0              | 1             | 2               | 24     |
| Niuas         | 7         | 28       | 24  | 8        | 8                      | 0     | 2       | 5              | 0             | 4               | 25     |
| Niuatoputapu  | 2         | 3        | 1   | 0        | 0                      | 0     | 0       | 1              | 0             | 0               | 5      |
| Niuafo'ou     | 5         | 25       | 23  | 8        | 8                      | 0     | 2       | 4              | 0             | 4               | 20     |

Table 83: Propotion of raw materials for handicraft bought - 2015

|               | Pro   | potion of r | aw materi | als for han | dicraft bou | ght  |
|---------------|-------|-------------|-----------|-------------|-------------|------|
|               |       |             |           | 26 -        | 51 -        | 76 - |
| District      | Total | None        | 1 - 25%   | 50%         | 75%         | 100% |
| TONGA         | 6,157 | 3,354       | 1,267     | 696         | 300         | 540  |
| Tongatapu     | 3,487 | 1,456       | 768       | 529         | 236         | 498  |
| Kolofo'ou     | 607   | 225         | 85        | 108         | 36          | 153  |
| Kolomotu'a    | 643   | 283         | 170       | 66          | 31          | 93   |
| Vaini         | 703   | 270         | 192       | 98          | 48          | 95   |
| Tatakamotonga | 300   | 121         | 52        | 63          | 33          | 31   |
| Lapaha        | 618   | 266         | 90        | 124         | 47          | 91   |
| Nukunuku      | 449   | 213         | 138       | 51          | 26          | 21   |
| Kolovai       | 167   | 78          | 41        | 19          | 15          | 14   |
| Vava'u        | 1,376 | 1,031       | 251       | 69          | 21          | 4    |
| Neiafu        | 309   | 268         | 29        | 10          | 2           | 0    |
| Pangaimotu    | 140   | 69          | 66        | 4           | 1           | 0    |
| Hahake        | 254   | 156         | 66        | 22          | 9           | 1    |
| Leimatu'a     | 286   | 206         | 58        | 17          | 2           | 3    |
| Hihifo        | 279   | 238         | 19        | 16          | 6           | 0    |
| Motu          | 108   | 94          | 13        | 0           | 1           | 0    |
| Ha'apai       | 687   | 408         | 187       | 40          | 25          | 27   |
| Pangai Hp     | 228   | 114         | 77        | 10          | 5           | 22   |
| Foa           | 144   | 61          | 47        | 16          | 18          | 2    |
| Lulunga       | 93    | 69          | 17        | 5           | 1           | 1    |
| Mu'omu'a      | 74    | 64          | 6         | 4           | 0           | 0    |
| Ha'ano        | 69    | 45          | 23        | 0           | 0           | 1    |
| Uiha          | 79    | 55          | 17        | 5           | 1           | 1    |
| 'Eua          | 396   | 274         | 56        | 47          | 15          | 4    |
| 'Eua Motu'a   | 273   | 184         | 33        | 39          | 13          | 4    |
| 'Eua Fo'ou    | 123   | 90          | 23        | 8           | 2           | 0    |
| Niuas         | 211   | 185         | 5         | 11          | 3           | 7    |
| Niuatoputapu  | 127   | 105         | 2         | 10          | 3           | 7    |
| Niuafo'ou     | 84    | 80          | 3         | 1           | 0           | 0    |

Table 84: Propotion of raw materials for handicraft sold - 2015

| Table 64. Propolion of |       |       |         | of raw mat |          |           |
|------------------------|-------|-------|---------|------------|----------|-----------|
| District               | Total | None  | 1 - 25% | 26 - 50%   | 51 - 75% | 76 - 100% |
| TONGA                  | 6,157 | 4,806 | 806     | 371        | 134      | 40        |
| Tongatapu              | 3,487 | 2,770 | 413     | 195        | 84       | 25        |
| Kolofo'ou              | 607   | 530   | 43      | 23         | 9        | 2         |
| Kolomotu'a             | 643   | 505   | 113     | 15         | 9        | 1         |
| Vaini                  | 703   | 541   | 94      | 45         | 18       | 5         |
| Tatakamotonga          | 300   | 262   | 15      | 13         | 7        | 3         |
| Lapaha                 | 618   | 559   | 25      | 25         | 7        | 2         |
| Nukunuku               | 449   | 262   | 105     | 59         | 21       | 2         |
| Kolovai                | 167   | 111   | 18      | 15         | 13       | 10        |
| Vava'u                 | 1,376 | 1,185 | 127     | 52         | 5        | 7         |
| Neiafu                 | 309   | 265   | 34      | 8          | 2        | 0         |
| Pangaimotu             | 140   | 132   | 8       | 0          | 0        | 0         |
| Hahake                 | 254   | 205   | 36      | 12         | 0        | 1         |
| Leimatu'a              | 286   | 255   | 18      | 9          | 0        | 4         |
| Hihifo                 | 279   | 247   | 10      | 18         | 2        | 2         |
| Motu                   | 108   | 81    | 21      | 5          | 1        | 0         |
| Ha'apai                | 687   | 399   | 173     | 74         | 35       | 6         |
| Pangai Hp              | 228   | 160   | 59      | 5          | 2        | 2         |
| Foa                    | 144   | 81    | 15      | 27         | 21       | 0         |
| Lulunga                | 93    | 52    | 27      | 12         | 2        | 0         |
| Mu'omu'a               | 74    | 21    | 30      | 15         | 4        | 4         |
| Ha'ano                 | 69    | 46    | 9       | 13         | 1        | 0         |
| Uiha                   | 79    | 39    | 33      | 2          | 5        | 0         |
| 'Eua                   | 396   | 334   | 28      | 27         | 5        | 2         |
| 'Eua Motu'a            | 273   | 217   | 26      | 24         | 4        | 2         |
| 'Eua Fo'ou             | 123   | 117   | 2       | 3          | 1        | 0         |
| Niuas                  | 211   | 118   | 65      | 23         | 5        | 0         |
| Niuatoputapu           | 127   | 52    | 53      | 17         | 5        | 0         |
| Niuafo'ou              | 84    | 66    | 12      | 6          | 0        | 0         |

Table 85: Propotion of finished product of handicrafts sold - 2015

|               | F     | Propotio | n of Finish | ed product | of handicraf | ts sold   |
|---------------|-------|----------|-------------|------------|--------------|-----------|
| District      | Total | None     | 1 - 25%     | 26 - 50%   | 51 - 75%     | 76 - 100% |
| TONGA         | 6,157 | 2,661    | 1,435       | 1,193      | 602          | 266       |
| Tongatapu     | 3,487 | 1,351    | 794         | 767        | 384          | 191       |
| Kolofo'ou     | 607   | 222      | 98          | 120        | 94           | 73        |
| Kolomotu'a    | 643   | 288      | 191         | 114        | 40           | 10        |
| Vaini         | 703   | 225      | 136         | 182        | 112          | 48        |
| Tatakamotonga | 300   | 109      | 68          | 83         | 21           | 19        |
| Lapaha        | 618   | 332      | 89          | 113        | 54           | 30        |
| Nukunuku      | 449   | 117      | 154         | 121        | 52           | 5         |
| Kolovai       | 167   | 58       | 58          | 34         | 11           | 6         |
| Vava'u        | 1,376 | 835      | 297         | 148        | 57           | 39        |
| Neiafu        | 309   | 221      | 54          | 24         | 8            | 2         |
| Pangaimotu    | 140   | 95       | 29          | 8          | 3            | 5         |
| Hahake        | 254   | 142      | 57          | 45         | 7            | 3         |
| Leimatu'a     | 286   | 172      | 79          | 22         | 8            | 5         |
| Hihifo        | 279   | 136      | 51          | 37         | 31           | 24        |
| Motu          | 108   | 69       | 27          | 12         | 0            | 0         |
| Ha'apai       | 687   | 265      | 171         | 123        | 111          | 17        |
| Pangai Hp     | 228   | 92       | 80          | 35         | 11           | 10        |
| Foa           | 144   | 48       | 16          | 25         | 54           | 1         |
| Lulunga       | 93    | 37       | 25          | 18         | 12           | 1         |
| Mu'omu'a      | 74    | 31       | 16          | 15         | 10           | 2         |
| Ha'ano        | 69    | 23       | 5           | 20         | 21           | 0         |
| Uiha          | 79    | 34       | 29          | 10         | 3            | 3         |
| 'Eua          | 396   | 137      | 112         | 103        | 29           | 15        |
| 'Eua Motu'a   | 273   | 87       | 84          | 69         | 22           | 11        |
| 'Eua Fo'ou    | 123   | 50       | 28          | 34         | 7            | 4         |
| Niuas         | 211   | 73       | 61          | 52         | 21           | 4         |
| Niuatoputapu  | 127   | 49       | 48          | 26         | 2            | 2         |
| Niuafo'ou     | 84    | 24       | 13          | 26         | 19           | 2         |

Table 86: Total value of raw materials and finished product sold - 2015

| Table 66. Total value of faw mat | Total value of raw | Total of finished |
|----------------------------------|--------------------|-------------------|
| District                         | material sold      | product sold      |
| TONGA                            | \$962,524          | \$7,070,336       |
| Tongatapu                        | \$508,966          | \$4,123,305       |
| Kolofo'ou                        | \$86,803           | \$1,170,125       |
| Kolomotu'a                       | \$85,906           | \$658,520         |
| Vaini                            | \$121,947          | \$942,104         |
| Tatakamotonga                    | \$28,060           | \$230,470         |
| Lapaha                           | \$57,860           | \$676,265         |
| Nukunuku                         | \$98,530           | \$328,076         |
| Kolovai                          | \$29,860           | \$117,745         |
| Vava'u                           | \$82,471           | \$1,008,932       |
| Neiafu                           | \$15,140           | \$96,817          |
| Pangaimotu                       | \$1,525            | \$70,390          |
| Hahake                           | \$32,405           | \$298,865         |
| Leimatu'a                        | \$9,895            | \$180,230         |
| Hihifo                           | \$6,656            | \$308,730         |
| Motu                             | \$16,850           | \$53,900          |
| Ha'apai                          | \$240,845          | \$1,067,925       |
| Pangai Hp                        | \$26,015           | \$358,660         |
| Foa                              | \$124,085          | \$252,430         |
| Lulunga                          | \$16,755           | \$146,800         |
| Mu'omu'a                         | \$46,190           | \$112,500         |
| Ha'ano                           | \$7,130            | \$79,385          |
| Uiha                             | \$20,670           | \$118,150         |
| 'Eua                             | \$46,175           | \$534,724         |
| 'Eua Motu'a                      | \$41,825           | \$422,904         |
| 'Eua Fo'ou                       | \$4,350            | \$111,820         |
| Niuas                            | \$84,067           | \$335,450         |
| Niuatoputapu                     | \$65,630           | \$100,750         |
| Niuafo'ou                        | \$18,437           | \$234,700         |

Table 87: Number of household engage in group production of handicrafts (katoanga) - 2015

|               | Household engage in group production of handicraft (Katoanga) |      |      |  |  |  |  |
|---------------|---|------|------|--|--|--|--|
| District      | Total   | Yes  | No   |  |  |  |  |
| Total         | 6157  | 1386 | 4771 |  |  |  |  |
| Tongatapu     | 3487  | 413  | 3074 |  |  |  |  |
| Kolofo'ou     | 607   | 79   | 528  |  |  |  |  |
| Kolomotu'a    | 643   | 76   | 567  |  |  |  |  |
| Vaini         | 703   | 91   | 612  |  |  |  |  |
| Tatakamotonga | 300   | 63   | 237  |  |  |  |  |
| Lapaha        | 618   | 32   | 586  |  |  |  |  |
| Nukunuku      | 449   | 45   | 404  |  |  |  |  |
| Kolovai       | 167   | 27   | 140  |  |  |  |  |
| Vava'u        | 1376  | 615  | 761  |  |  |  |  |
| Neiafu        | 309   | 130  | 179  |  |  |  |  |
| Pangaimotu    | 140   | 45   | 95   |  |  |  |  |
| Hahake        | 254   | 127  | 127  |  |  |  |  |
| Leimatu'a     | 286   | 122  | 164  |  |  |  |  |
| Hihifo        | 279   | 163  | 116  |  |  |  |  |
| Motu          | 108   | 28   | 80   |  |  |  |  |
| Ha'apai       | 687   | 229  | 458  |  |  |  |  |
| Pangai Hp     | 228   | 54   | 174  |  |  |  |  |
| Foa           | 144   | 65   | 79   |  |  |  |  |
| Lulunga       | 93  | 27   | 66   |  |  |  |  |
| Mu'omu'a      | 74  | 32   | 42   |  |  |  |  |
| Ha'ano        | 69  | 29   | 40   |  |  |  |  |
| Uiha          | 79  | 22   | 57   |  |  |  |  |
| 'Eua          | 396   | 77   | 319  |  |  |  |  |
| 'Eua Motu'a   | 273   | 43   | 230  |  |  |  |  |
| 'Eua Fo'ou    | 123   | 34   | 89   |  |  |  |  |
| Niuas         | 211   | 52   | 159  |  |  |  |  |
| Niuatoputapu  | 127   | 50   | 77   |  |  |  |  |
| Niuafo'ou     | 84  | 2    | 82   |  |  |  |  |

Table 88: Number of household use permanent labourers and number of labourers by gender - 2015

|               | Household u | old use any permanent labourers Gender |        |       |      |        |
|---------------|-------------|--|--------|-------|------|--------|
| District      | Total       | Yes                                    | No     | Total | Male | Female |
| Total         | 16,121      | 306                                    | 15,815 | 610   | 433  | 177    |
| Tongatapu     | 11,913      | 279                                    | 11,634 | 552   | 390  | 162    |
| Kolofo'ou     | 2,805       | 110                                    | 2,695  | 206   | 113  | 93     |
| Kolomotu'a    | 2,578       | 47                                     | 2,531  | 82    | 57   | 25     |
| Vaini         | 2,165       | 47                                     | 2,118  | 99    | 82   | 17     |
| Tatakamotonga | 1,246       | 8                                      | 1,238  | 16    | 16   | 0      |
| Lapaha        | 1,229       | 23                                     | 1,206  | 47    | 33   | 14     |
| Nukunuku      | 1,250       | 36                                     | 1,214  | 85    | 78   | 7      |
| Kolovai       | 640         | 8                                      | 632    | 17    | 11   | 6      |
| Vava'u        | 2,360       | 15                                     | 2,345  | 34    | 24   | 10     |
| Neiafu        | 955         | 9                                      | 946    | 19    | 12   | 7      |
| Pangaimotu    | 183         | 0                                      | 183    | 0     | 0    | 0      |
| Hahake        | 327         | 3                                      | 324    | 10    | 7    | 3      |
| Leimatu'a     | 399         | 1                                      | 398    | 2     | 2    | 0      |
| Hihifo        | 343         | 2                                      | 341    | 3     | 3    | 0      |
| Motu          | 153         | 0                                      | 153    | 0     | 0    | 0      |
| Ha'apai       | 934         | 9                                      | 925    | 21    | 16   | 5      |
| Pangai Hp     | 342         | 5                                      | 337    | 14    | 13   | 1      |
| Foa           | 194         | 3                                      | 191    | 5     | 1    | 4      |
| Lulunga       | 126         | 1                                      | 125    | 2     | 2    | 0      |
| Mu'omu'a      | 92          | 0                                      | 92     | 0     | 0    | 0      |
| Ha'ano        | 83          | 0                                      | 83     | 0     | 0    | 0      |
| Uiha          | 97          | 0                                      | 97     | 0     | 0    | 0      |
| 'Eua          | 644         | 3                                      | 641    | 3     | 3    | 0      |
| 'Eua Motu'a   | 358         | 2                                      | 356    | 2     | 2    | 0      |
| 'Eua Fo'ou    | 286         | 1                                      | 285    | 1     | 1    | 0      |
| Niuas         | 270         | 0                                      | 270    | 0     | 0    | 0      |
| Niuatoputapu  | 164         | 0                                      | 164    | 0     | 0    | 0      |
| Niuafo'ou     | 106         | 0                                      | 106    | 0     | 0    | 0      |

Table 89: Labourers hours work and sum of wages by gender - 2015

|               | Lal   | oourers hour | s work | Sum o     | f Labourers W | ages     |
|---------------|-------|--------------|--------|-----------|---------------|----------|
| District      | Total | Male         | Female | Total     | Male          | Female   |
| Total         | 7,440 | 4,656        | 2,784  | \$260,063 | \$173,126     | \$86,937 |
| Tongatapu     | 7,107 | 4,449        | 2,658  | \$245,558 | \$164,431     | \$81,127 |
| Kolofo'ou     | 2,979 | 1,471        | 1,508  | \$108,657 | \$55,653      | \$53,004 |
| Kolomotu'a    | 1,693 | 977          | 716    | \$34,516  | \$24,018      | \$10,498 |
| Vaini         | 862   | 739          | 123    | \$41,513  | \$34,543      | \$6,970  |
| Tatakamotonga | 436   | 436          | 0      | \$7,068   | \$7,068       | \$0      |
| Lapaha        | 336   | 200          | 136    | \$14,135  | \$9,595       | \$4,540  |
| Nukunuku      | 472   | 427          | 45     | \$30,519  | \$27,419      | \$3,100  |
| Kolovai       | 329   | 199          | 130    | \$9,150   | \$6,135       | \$3,015  |
| Vava'u        | 265   | 153          | 112    | \$10,872  | \$6,512       | \$4,360  |
| Neiafu        | 201   | 99           | 102    | \$7,112   | \$4,352       | \$2,760  |
| Pangaimotu    | 0     | 0            | 0      | \$0       | \$0           | \$0      |
| Hahake        | 30    | 20           | 10     | \$2,880   | \$1,280       | \$1,600  |
| Leimatu'a     | 16    | 16           | 0      | \$80      | \$80          | \$0      |
| Hihifo        | 18    | 18           | 0      | \$800     | \$800         | \$0      |
| Motu          | 0     | 0            | 0      | \$0       | \$0           | \$0      |
| Ha'apai       | 35    | 21           | 14     | \$2,585   | \$1,135       | \$1,450  |
| Pangai Hp     | 21    | 15           | 6      | \$645     | \$595         | \$50     |
| Foa           | 12    | 4            | 8      | \$1,900   | \$500         | \$1,400  |
| Lulunga       | 2     | 2            | 0      | \$40      | \$40          | \$0      |
| Mu'omu'a      | 0     | 0            | 0      | \$0       | \$0           | \$0      |
| Ha'ano        | 0     | 0            | 0      | \$0       | \$0           | \$0      |
| Uiha          | 0     | 0            | 0      | \$0       | \$0           | \$0      |
| 'Eua          | 33    | 33           | 0      | \$1,048   | \$1,048       | \$0      |
| 'Eua Motu'a   | 9     | 9            | 0      | \$848     | \$848         | \$0      |
| 'Eua Fo'ou    | 24    | 24           | 0      | \$200     | \$200         | \$0      |
| Niuas         | 0     | 0            | 0      | \$0       | \$0           | \$0      |
| Niuatoputapu  | 0     | 0            | 0      | \$0       | \$0           | \$0      |
| Niuafo'ou     | 0     | 0            | 0      | \$0       | \$0           | \$0      |

Table 90: Other benefits received by labourer - 2015

| Table 90: Other ben     |       | -            | er benefits rece | ived                   |        |
|-------------------------|-------|--------------|------------------|------------------------|--------|
| District                | Total | Meals only   | Housing only     | Both meals and housing | Others |
| TONGA                   | 610   | 280          | 20               | 138                    | 172    |
|                         | 552   | 2 <b>6</b> 0 | 10               | 129                    | 146    |
| Tongatapu<br>Kolofo'ou  | 206   | 98           | 3                | 50                     | 55     |
| Kolono ou<br>Kolomotu'a | 82    | 98<br>46     | 1                | 11                     | 24     |
| Vaini                   | 99    | 68           | 2                | 16                     | 13     |
| Tatakamotonga           | 16    | 7            | 0                | 7                      | 2      |
| Lapaha                  | 47    | 26           | 1                | 8                      | 12     |
| Nukunuku                | 85    | 17           | 0                | 33                     | 35     |
| Kolovai                 | 17    | 5            | 3                | 4                      | 5      |
| Vava'u                  | 34    | 7            | 1                | 6                      | 20     |
| Neiafu                  | 19    | 2            | 1                | 2                      | 14     |
| Pangaimotu              | 0     | 0            | 0                | 0                      | 0      |
| Hahake                  | 10    | 5            | 0                | 4                      | 1      |
| Leimatu'a               | 2     | 0            | 0                | 0                      | 2      |
| Hihifo                  | 3     | 0            | 0                | 0                      | 3      |
| Motu                    | 0     | 0            | 0                | 0                      | 0      |
| Ha'apai                 | 21    | 5            | 9                | 1                      | 6      |
| Pangai Hp               | 14    | 3            | 5                | 0                      | 6      |
| Foa                     | 5     | 0            | 4                | 1                      | 0      |
| Lulunga                 | 2     | 2            | 0                | 0                      | 0      |
| Mu'omu'a                | 0     | 0            | 0                | 0                      | 0      |
| Ha'ano                  | 0     | 0            | 0                | 0                      | 0      |
| Uiha                    | 0     | 0            | 0                | 0                      | 0      |
| 'Eua                    | 3     | 1            | 0                | 2                      | 0      |
| 'Eua Motu'a             | 2     | 1            | 0                | 1                      | 0      |
| 'Eua Fo'ou              | 1     | 0            | 0                | 1                      | 0      |
| Niuas                   | 0     | 0            | 0                | 0                      | 0      |
| Niuatoputapu            | 0     | 0            | 0                | 0                      | 0      |
| Niuafo'ou               | 0     | 0            | 0                | 0                      | 0      |

Table 91: Number of agriculture active households with the propotion of their total income generated from agriculture activity (%) - 2015

|               |        | Inc   | ome from | n agriculture | e activity |         |
|---------------|--------|-------|----------|---------------|------------|---------|
| District      | Total  | None  | 1-25%    | 26-50%        | 51-75%     | 76-100% |
| TONGA         | 13,943 | 6,506 | 3,111    | 2,173         | 1,182      | 971     |
| Tongatapu     | 9,962  | 4,984 | 2,019    | 1,544         | 798        | 617     |
| Kolofo'ou     | 2,271  | 1,638 | 252      | 179           | 126        | 76      |
| Kolomotu'a    | 1,863  | 1,572 | 160      | 87            | 35         | 9       |
| Vaini         | 1,849  | 415   | 548      | 485           | 229        | 172     |
| Tatakamotonga | 1,138  | 553   | 251      | 199           | 103        | 32      |
| Lapaha        | 1,149  | 70    | 305      | 359           | 163        | 252     |
| Nukunuku      | 1,132  | 477   | 342      | 165           | 94         | 54      |
| Kolovai       | 560    | 259   | 161      | 70            | 48         | 22      |
| Vava'u        | 2,191  | 976   | 527      | 262           | 177        | 249     |
| Neiafu        | 798    | 677   | 80       | 15            | 19         | 7       |
| Pangaimotu    | 183    | 68    | 83       | 21            | 7          | 4       |
| Hahake        | 323    | 66    | 110      | 96            | 40         | 11      |
| Leimatu'a     | 396    | 89    | 151      | 64            | 32         | 60      |
| Hihifo        | 340    | 55    | 24       | 45            | 56         | 160     |
| Motu          | 151    | 21    | 79       | 21            | 23         | 7       |
| Ha'apai       | 916    | 477   | 207      | 139           | 79         | 14      |
| Pangai Hp     | 330    | 222   | 83       | 17            | 3          | 5       |
| Foa           | 192    | 51    | 53       | 47            | 38         | 3       |
| Lulunga       | 124    | 44    | 23       | 31            | 23         | 3       |
| Mu'omu'a      | 91     | 81    | 4        | 5             | 0          | 1       |
| Ha'ano        | 82     | 3     | 29       | 36            | 13         | 1       |
| Uiha          | 97     | 76    | 15       | 3             | 2          | 1       |
| 'Eua          | 620    | 52    | 327      | 157           | 59         | 25      |
| 'Eua Motu'a   | 347    | 37    | 124      | 114           | 48         | 24      |
| 'Eua Fo'ou    | 273    | 15    | 203      | 43            | 11         | 1       |
| Niuas         | 254    | 17    | 31       | 71            | 69         | 66      |
| Niuatoputapu  | 152    | 13    | 26       | 60            | 39         | 14      |
| Niuafo'ou     | 102    | 4     | 5        | 11            | 30         | 52      |

Table 92: Total number of agriculture active households with source and purpose of loan - 2015

|               |       | Sou                 | irce of loan   | 1                      |               |       |                        | Purpose of loan          |           |           |
|---------------|-------|---------------------|----------------|------------------------|---------------|-------|------------------------|--------------------------|-----------|-----------|
|               |       | Tonga               |                |                        |               |       |                        |                          |           |           |
| District      | Total | development<br>bank | Other<br>banks | Exporters<br>(in kind) | Other sources | Total | Agricultur<br>e inputs | Agricultural development | Marketing | Othe<br>r |
| TONGA         | 1,405 | 650                 | 142            | 9                      | 604           | 1,405 | 606                    | 258                      | 26        | 515       |
| Tongatapu     | 646   | 205                 | 84             | 7                      | 350           | 646   | 366                    | 107                      | 12        | 161       |
| Kolofo'ou     | 77    | 26                  | 10             | 0                      | 41            | 77    | 46                     | 4                        | 5         | 22        |
| Kolomotu'a    | 24    | 9                   | 3              | 1                      | 11            | 24    | 11                     | 6                        | 2         | 5         |
| Vaini         | 195   | 52                  | 29             | 1                      | 113           | 195   | 128                    | 25                       | 0         | 42        |
| Tatakamotonga | 69    | 41                  | 8              | 0                      | 20            | 69    | 38                     | 10                       | 4         | 17        |
| Lapaha        | 109   | 31                  | 14             | 0                      | 64            | 109   | 85                     | 18                       | 1         | 5         |
| Nukunuku      | 112   | 20                  | 11             | 3                      | 78            | 112   | 27                     | 29                       | 0         | 56        |
| Kolovai       | 60    | 26                  | 9              | 2                      | 23            | 60    | 31                     | 15                       | 0         | 14        |
| Vava'u        | 408   | 220                 | 29             | 1                      | 158           | 408   | 157                    | 65                       | 3         | 183       |
| Neiafu        | 33    | 24                  | 3              | 0                      | 6             | 33    | 21                     | 3                        | 0         | 9         |
| Pangaimotu    | 70    | 25                  | 0              | 0                      | 45            | 70    | 9                      | 1                        | 0         | 60        |
| Hahake        | 85    | 30                  | 8              | 0                      | 47            | 85    | 18                     | 31                       | 2         | 34        |
| Leimatu'a     | 97    | 41                  | 8              | 0                      | 48            | 97    | 40                     | 8                        | 0         | 49        |
| Hihifo        | 102   | 81                  | 8              | 1                      | 12            | 102   | 56                     | 22                       | 1         | 23        |
| Motu          | 21    | 19                  | 2              | 0                      | 0             | 21    | 13                     | 0                        | 0         | 8         |
| Ha'apai       | 85    | 42                  | 9              | 1                      | 33            | 85    | 30                     | 27                       | 1         | 27        |
| Pangai Hp     | 50    | 22                  | 5              | 1                      | 22            | 50    | 16                     | 13                       | 0         | 21        |
| Foa           | 21    | 13                  | 1              | 0                      | 7             | 21    | 8                      | 8                        | 1         | 4         |
| Lulunga       | 1     | 1                   | 0              | 0                      | 0             | 1     | 1                      | 0                        | 0         | 0         |
| Mu'omu'a      | 2     | 2                   | 0              | 0                      | 0             | 2     | 1                      | 1                        | 0         | 0         |
| Ha'ano        | 5     | 1                   | 0              | 0                      | 4             | 5     | 0                      | 3                        | 0         | 2         |
| Uiha          | 6     | 3                   | 3              | 0                      | 0             | 6     | 4                      | 2                        | 0         | 0         |
| 'Eua          | 201   | 121                 | 17             | 0                      | 63            | 201   | 45                     | 53                       | 10        | 93        |
| 'Eua Motu'a   | 107   | 72                  | 13             | 0                      | 22            | 107   | 35                     | 34                       | 10        | 28        |
| 'Eua Fo'ou    | 94    | 49                  | 4              | 0                      | 41            | 94    | 10                     | 19                       | 0         | 65        |
| Niuas         | 65    | 62                  | 3              | 0                      | 0             | 65    | 8                      | 6                        | 0         | 51        |
| Niuatoputapu  | 37    | 34                  | 3              | 0                      | 0             | 37    | 4                      | 0                        | 0         | 33        |
| Niuafo'ou     | 28    | 28                  | 0              | 0                      | 0             | 28    | 4                      | 6                        | 0         | 18        |

Table 93: Total number of households by their first choice for the agriculture drawbacks - 2015

|               |       |            |           | Agriculture - f | irst    |                 |            |
|---------------|-------|------------|-----------|-----------------|---------|-----------------|------------|
|               |       | Lack of    | Lack of   | Lack of         |         | Lack of new     |            |
|               |       | production | source of | management      | Lack of | technologies /  | Not        |
| District      | Total | inputs     | finance   | skills          | market  | infrastructures | Interested |
| TONGA         | 16122 | 5500       | 3216      | 2155            | 841     | 758             | 3652       |
| Tongatapu     | 11914 | 4136       | 2053      | 1909            | 472     | 218             | 3126       |
| Kolofo'ou     | 2805  | 1214       | 228       | 319             | 101     | 38              | 905        |
| Kolomotu'a    | 2578  | 621        | 184       | 266             | 84      | 28              | 1395       |
| Vaini         | 2165  | 686        | 459       | 459             | 23      | 58              | 480        |
| Tatakamotonga | 1246  | 388        | 449       | 355             | 24      | 27              | 3          |
| Lapaha        | 1229  | 627        | 236       | 302             | 19      | 19              | 26         |
| Nukunuku      | 1250  | 440        | 332       | 95              | 134     | 41              | 208        |
| Kolovai       | 640   | 160        | 165       | 113             | 87      | 7               | 108        |
| Vava'u        | 2360  | 814        | 742       | 176             | 268     | 82              | 278        |
| Neiafu        | 955   | 393        | 145       | 18              | 212     | 70              | 117        |
| Pangaimotu    | 183   | 65         | 64        | 14              | 6       | 2               | 32         |
| Hahake        | 327   | 117        | 58        | 78              | 19      | 6               | 49         |
| Leimatu'a     | 399   | 137        | 130       | 54              | 11      | 0               | 67         |
| Hihifo        | 343   | 47         | 268       | 4               | 15      | 4               | 5          |
| Motu          | 153   | 55         | 77        | 8               | 5       | 0               | 8          |
| Ha'apai       | 934   | 306        | 246       | 35              | 2       | 141             | 204        |
| Pangai Hp     | 342   | 60         | 134       | 12              | 1       | 6               | 129        |
| Foa           | 194   | 62         | 16        | 17              | 0       | 67              | 32         |
| Lulunga       | 126   | 59         | 39        | 1               | 1       | 18              | 8          |
| Mu'omu'a      | 92    | 41         | 24        | 1               | 0       | 11              | 15         |
| Ha'ano        | 83    | 31         | 8         | 2               | 0       | 33              | 9          |
| Uiha          | 97    | 53         | 25        | 2               | 0       | 6               | 11         |
| 'Eua          | 644   | 130        | 136       | 28              | 61      | 282             | 7          |
| 'Eua Motu'a   | 358   | 104        | 84        | 19              | 47      | 97              | 7          |
| 'Eua Fo'ou    | 286   | 26         | 52        | 9               | 14      | 185             | 0          |
| Niuas         | 270   | 114        | 39        | 7               | 38      | 35              | 37         |
| Niuatoputapu  | 164   | 94         | 27        | 2               | 4       | 9               | 28         |
| Niuafo'ou     | 106   | 20         | 12        | 5               | 34      | 26              | 9          |

Table 94: Total number of households by their second choice of agriculture drawbacks - 2015

| Table 94. Total lic |       |            |           | Agriculture - 2 |         |                 |            |
|---------------------|-------|------------|-----------|-----------------|---------|-----------------|------------|
|                     |       |            |           |                 |         |                 |            |
|                     |       | Lack of    | Lack of   | Lack of         |         | Lack of new     |            |
|                     |       | production | source of | management      | Lack of | technologies /  | Not        |
| District            | Total | inputs     | finance   | skills          | market  | infrastructures | Interested |
| TONGA               | 16122 | 2732       | 5410      | 2420            | 838     | 756             | 3966       |
| Tongatapu           | 11914 | 1846       | 3934      | 1855            | 469     | 488             | 3322       |
| Kolofo'ou           | 2805  | 187        | 964       | 420             | 138     | 102             | 994        |
| Kolomotu'a          | 2578  | 146        | 507       | 275             | 101     | 50              | 1499       |
| Vaini               | 2165  | 543        | 783       | 248             | 35      | 75              | 481        |
| Tatakamotonga       | 1246  | 405        | 352       | 328             | 57      | 100             | 4          |
| Lapaha              | 1229  | 227        | 777       | 149             | 23      | 27              | 26         |
| Nukunuku            | 1250  | 174        | 403       | 283             | 83      | 99              | 208        |
| Kolovai             | 640   | 164        | 148       | 152             | 32      | 35              | 109        |
| Vava'u              | 2360  | 493        | 847       | 373             | 211     | 90              | 346        |
| Neiafu              | 955   | 178        | 438       | 92              | 62      | 39              | 146        |
| Pangaimotu          | 183   | 38         | 57        | 48              | 2       | 4               | 34         |
| Hahake              | 327   | 46         | 122       | 65              | 20      | 9               | 65         |
| Leimatu'a           | 399   | 85         | 122       | 60              | 34      | 10              | 88         |
| Hihifo              | 343   | 98         | 54        | 84              | 77      | 25              | 5          |
| Motu                | 153   | 48         | 54        | 24              | 16      | 3               | 8          |
| Ha'apai             | 934   | 216        | 275       | 78              | 12      | 101             | 252        |
| Pangai Hp           | 342   | 92         | 54        | 17              | 5       | 15              | 159        |
| Foa                 | 194   | 37         | 62        | 33              | 2       | 23              | 37         |
| Lulunga             | 126   | 30         | 40        | 18              | 5       | 24              | 9          |
| Mu'omu'a            | 92    | 10         | 41        | 3               | 0       | 16              | 22         |
| Ha'ano              | 83    | 33         | 28        | 6               | 0       | 7               | 9          |
| Uiha                | 97    | 14         | 50        | 1               | 0       | 16              | 16         |
| 'Eua                | 644   | 141        | 259       | 99              | 79      | 59              | 7          |
| 'Eua Motu'a         | 358   | 90         | 82        | 64              | 67      | 48              | 7          |
| 'Eua Fo'ou          | 286   | 51         | 177       | 35              | 12      | 11              | 0          |
| Niuas               | 270   | 36         | 95        | 15              | 67      | 18              | 39         |
| Niuatoputapu        | 164   | 17         | 69        | 1               | 45      | 4               | 28         |
| Niuafo'ou           | 106   | 19         | 26        | 14              | 22      | 14              | 11         |

Table 95: Total number of households by their third choice of agriculture drawbacks - 2015

| Table 95: Total n |       | ,          |           | Agriculture - 3 |         |                 |            |
|-------------------|-------|------------|-----------|-----------------|---------|-----------------|------------|
|                   |       | Lack of    | Lack of   | Lack of         |         | Lack of new     |            |
|                   |       | production | source of | management      | Lack of | technologies /  | Not        |
| District          | Total | inputs     | finance   | skills          | market  | infrastructures | Interested |
| TONGA             | 16122 | 2549       | 1694      | 3815            | 1798    | 1704            | 4562       |
| Tongatapu         | 11914 | 1649       | 1216      | 3030            | 1061    | 1302            | 3656       |
| Kolofo'ou         | 2805  | 207        | 205       | 593             | 207     | 456             | 1137       |
| Kolomotu'a        | 2578  | 141        | 191       | 352             | 109     | 101             | 1684       |
| Vaini             | 2165  | 347        | 281       | 786             | 80      | 185             | 486        |
| Tatakamotonga     | 1246  | 306        | 195       | 362             | 95      | 282             | 6          |
| Lapaha            | 1229  | 314        | 107       | 411             | 330     | 41              | 26         |
| Nukunuku          | 1250  | 228        | 150       | 341             | 196     | 128             | 207        |
| Kolovai           | 640   | 106        | 87        | 185             | 44      | 109             | 109        |
| Vava'u            | 2360  | 456        | 212       | 514             | 530     | 207             | 441        |
| Neiafu            | 955   | 176        | 113       | 153             | 252     | 73              | 188        |
| Pangaimotu        | 183   | 39         | 11        | 65              | 8       | 21              | 39         |
| Hahake            | 327   | 51         | 46        | 60              | 61      | 32              | 77         |
| Leimatu'a         | 399   | 70         | 25        | 93              | 58      | 30              | 123        |
| Hihifo            | 343   | 89         | 11        | 92              | 110     | 35              | 6          |
| Motu              | 153   | 31         | 6         | 51              | 41      | 16              | 8          |
| Ha'apai           | 934   | 89         | 112       | 141             | 42      | 133             | 417        |
| Pangai Hp         | 342   | 12         | 4         | 19              | 11      | 11              | 285        |
| Foa               | 194   | 29         | 48        | 38              | 19      | 24              | 36         |
| Lulunga           | 126   | 21         | 19        | 22              | 7       | 45              | 12         |
| Mu'omu'a          | 92    | 10         | 3         | 20              | 3       | 22              | 34         |
| Ha'ano            | 83    | 10         | 33        | 19              | 1       | 11              | 9          |
| Uiha              | 97    | 7          | 5         | 23              | 1       | 20              | 41         |
| 'Eua              | 644   | 303        | 104       | 102             | 81      | 45              | 9          |
| 'Eua Motu'a       | 358   | 114        | 84        | 56              | 64      | 31              | 9          |
| 'Eua Fo'ou        | 286   | 189        | 20        | 46              | 17      | 14              | 0          |
| Niuas             | 270   | 52         | 50        | 28              | 84      | 17              | 39         |
| Niuatoputapu      | 164   | 14         | 39        | 5               | 62      | 16              | 28         |
| Niuafo'ou         | 106   | 38         | 11        | 23              | 22      | 1               | 11         |

#### **APPENDICES**

# **Appendix 1: CONCEPTS AND DEFINITIONS**

## a. Agriculture holdings

**Holding** is an economic unit of agricultural production, under single management, comprising all livestock kept and all land used wholly or, partly for agricultural production purposes, without regard to title, legal form, or size. Single management may be exercised by an individual or household, jointly by two or more individuals or households, by a clan or tribe or by a juridical person such as a corporation, cooperative or government agency.

The holding's land may consist of one or more parcels, located in one or more separate areas or in one or more block of areas, providing the parcels share the same production means utilized by the holding such as labour, farm buildings or machinery.

**Holding parcel** is any piece of land entirely surrounded by other land, water, road, forest, etc. not forming part of this holding. A parcel may consist of one or more plots adjacent to each other.

**Plot** is a part or whole of a parcel on which a specific crop or crop mixture is cultivated. A plot can also be fallow land or land ready for planting.

#### b. Agriculture land area

**Agriculture land** includes land used for annual or perennial crop cultivation, animal yards, pasture, temporary or permanent fallow land. All fallow land is categorised as agriculture land because in Tonga most of this land is fallow due to landowners migrating overseas or being unable to develop it.

In the 2015 TNAC, agriculture land area was assessed for both the bush and town allotment. Though the agriculture activities in the town allotment are minimal this is considered significant in terms of domestic food supply.

#### c. Agriculture active households

**Household** consists of one or more people who live in the same <u>dwelling</u> and also share meals or living accommodation. They may consist of a single family or some other grouping of people.

A household is considered **active in cropping** if it can be classified into subsistence, semi-subsistence or commercial cropping activities.

A household is **active in livestock** if it can be classified into subsistence, semisubsistence or commercial livestock activities.

A household is **active in fishery** if it can be classified into either: subsistence, semi-subsistence or commercial fishery activities.

A household is **active in forestry** if it can be classified into either: subsistence, semi-subsistence or commercial forestry activities.

A household is **active in handicraft** if it can be classified into either: subsistence, semi-subsistence or commercial handicraft activities.

A household is **active in agriculture** if it can be classified into any of active cropping, livestock, fishery, forestry or handicraft activities.

A household is **non-active in agriculture** if it cannot be classified into any of active cropping, livestock, fishery, forestry or handicraft activities.

**Head of household** is a person who has the chief responsibility for the maintenance of the household. Thus the head need not necessarily be the eldest male member, but may be a female or a younger member of either gender.

# d. Level of agricultural activities

**Subsistence** a type of agriculture activity (cropping; livestock; fishing; forestry or handicraft making) in which most of the produce is consumed by the farmer and his family, leaving little or nothing to be marketed.

**Semi-subsistence** a type of agriculture activity in which some of the produce is consumed by the farmer and his family and some is sold to the market.

**Commercial** is a type of agriculture activity in which most of the produce is to be sold to the market.

## e. Definition of level of agricultural activity

For some of the sub-sectors (crop, livestock, forestry and handicraft) there was no question asked on the level or main purpose of agriculture activities. Therefore, definition was developed for each of the sub-sectors to categorise the level of agriculture activities into subsistence, semi-subsistence and commercial.

Cropping categories were measured by the total cultivated agriculture land area

Non Total agriculture land is 0 acres

Subsistence Between 0 and 1 acre
Semi-Subsistence Between 1 and 8 acres

Commercial More than 8 acres

**Livestock** categories were measured by the number of livestock kept

Subsistence Dairy Cattle and Beef Cattle =1

Sow = 1

Semi-Subsistence Dairy Cattle and Beef Cattle = 2 - 24

Sows = 2 - 9

Commercial Dairy Cattle and Beef Cattle > 24

Sows > 9

Egg laying hens > 0

Broilers > 0

**Fishery** categories were determined by asking respondents directly whether their activities were subsistence, semi-subsistence or commercial.

**Forestry** was defined by the number of trees grown for timber or their high market value.

Subsistence number of trees 1 - 4
Semi-Subsistence number of trees 5 - 100
Commercial number of trees 101 - 999

Handicraft categories were defined by the proportion of handicrafts sold

Subsistence None sold

Semi-Subsistence 1 – 75 % sold

Commercial 76% - 100% sold

# f. Type of holding operation

**Operator of an agricultural holding** is the person exercising management control over the operation of the agricultural holding. Where the holding is being operated by a single household head, he/she is, in most cases, the operator. A holding can have more than one operator.

**Individual holding** is a holding with a personal account. This means that the operator/any member of the household bears the full economic responsibility by himself and does not share this with anybody else or with another household. He may or may not employ labour and/or have household members to help him.

**Partnership holding** is a holding operated by more than one person belonging to more than one household. They jointly share the economic responsibility. The holding is considered as a joint holding and the method of operation is partnership.

**Private person holding** is a holding in which an operator manages the operation of the holding for an individual and not for an institution. An operator managing land on behalf of the owner(s) living in the same place or a different place came under this category.

**Organization/institution** holding is a holding in which the operator manages the operation on behalf of an organization such as church or a private company or government or semigovernment organization.

## g. Type and method of planting

**Compact crops** referred to more than one type of crop planted jointly, packed together, closely, dense, solid and firmly united.

**Line crops** referred to crops that were planted in a line.

**Scatter crops** referred to crops not planted jointly, not packed together, not firmly united and not in a line.

A single crop is a crop planted without any other crop (root crops or vegetables) in a plot.

A mixed crop is a crop that planted together with any other crop (root crops or vegetables) in a plot. It may be combined with scattered crops or trees, but it is still considered mixed crop.

A scatter pattern is a crop without any major crops grown in a plot.

#### h. Main land use

The main land use was classified as follows:

**Land under annual crops** was land used for crops with less than a one year growing cycle. Crops included field crops like cassava, yam, taro, pineapple and vegetables like squash, capsicum, cabbage, tomato, etc.

**Land under perennial crops** was land cultivated for long term crops that do not have to be replanted for several years, such as coconut, vanilla, kava, mango, citrus, breadfruit, etc.

**Land under pasture** was land temporarily cultivated with herbaceous forage crops for mowing or pasture for a period of 5 years or less.

**Land under fallow** was land that was used for growing crops sometime in the past but was currently not being used for any agricultural activities. Fallow land is normally left idle for 5 years or less.

**Land under bush/forest growth** is land left uncultivated for more than 5 years and covered with bush/forest growth.

**Land under livestock** was land used for raising livestock such as cattle, goats, pigs and chickens.

**Land under non-agricultural uses** was land used for the operator's house, buildings and other uses apart from agriculture purposes.

# i. Main land tenure system

**'Owned'** means that the owner possesses the title of ownership. Consequently, the owner has the right to determine the nature and extent of use of the land.

**Short term lease** is any land leased with a written contract by which one party (lessor), usually in consideration of rent, conveys land to another (lessee) for 5 years or less.

**Long term lease** is any land leased with a written contract by which one party (lessor), usually in consideration of rent, conveys land to another (lessee) for more than 5 years.

'Other' is any other land tenure arrangement that may be different from the above categories. In the Tongan context, a lot of people do not own or lease bush allotments but can use them free of charge. The landowner could be a member of the same extended family that has migrated overseas or is unable to utilise the land.

# j. Sector of employment

**Agriculture** is practice of farming, including cultivation of the soil for the growing of cropsand the rearing of animals to provide food, wool, and / or other products.

**Mining /quarrying** is the extraction of valuable minerals or other geological materials from the earth, from an orebody, lode, vein, seam, or reef.

**Processing industry** is the branch of manufacturing associated with formulas and manufacturing recipes.

**Major commercial trade/retail, restaurant** is the action of buying and selling goods and services.

**Delivery, Communications** is the carrying and turning over of letters, goods, etc., to a designated recipient or recipients.

**Services** is a sector primarily consisting of truck transportation, messenger services and warehousing; information sector services; securities, commodities and other financialinvestment services; rental and leasing services; professional, scientific and technical services; administrative and support services; waste management and remediation; health care and social assistance; and arts, entertainment and recreation service.

# k. Employment status

**Own account** is a person who operates his/her own farm or business or is engaged independently in a trade or profession without any paidworker to assist him/her.

**An employer** is a person who operates his/her own farm or business or is engaged independently in a profession or trade and employs one or more paid workers.

A government employee is a person who works for the government.

**An private employee** is a person who works for a private firm or company such as Molisi, Gateway Rentals, etc.

**An unpaid worker** is a person who works without pay of any kind in a business or economic enterprise operated by a person living in the same household.

#### I. Fisheries activities

**Fisheries** include the following activities in the sea, rivers, lakes, ponds:

- Capturing fish and other marine products either in the lagoon or within the reef or outside or over the reef through the use of different fishing methods and with or without fishing vessel/boat; including deep-sea fishing.
- Collecting or gleaning or clearing seashells, sea cucumber, and other sea products along the shore.
- Raising fish through fish farming or aquaculture

# m. Agricultural fertilizers and chemicals

**Inorganic fertilizers** are manufactured mineral substances applied to soil, or irrigation water, to supply plants with the necessary nutrients.

**Organic fertilizers** are materials of organic origin that can be used as a source of plant nutrients. The most commonly used organic fertilizers are compost, and chicken or other animal manure.

**Agriculture chemicals** are used for controlling or eliminating pests that destroy crops or livestock. They include insecticides, herbicides and other pesticides.

# n. Reference periods

| Number                             |   | Reference Period  |
|------------------------------------|---|---|
| 1                                  | Enumeration   | 7 April – 30 June, 2015   |
| 2                                  | Area of land use  | As at time of enumeration   |
| 3                                  | Ownnership of bush allotment  | As at time of enumeration   |
| 4                                  | Purpose of production   | Past twelve months  |
| 5                                  | Food crop cultivation   | Past twelve months  |
| 6                                  | Use of fertilizer, chemical, irrigation   | Past twelve months  |
| 7                                  | Household membership and economic   | Past week   |
|                                    | characteristics   |   |
| 8                                  | Livestock   | As at time of enumeration,  |
|                                    |   | unless specified  |
| 9                                  | Fisheries   | Past twelve months  |
| 10                                 | Equipment used  | Past twelve months  |
| 11                                 | Agro-forestry on the holding  | As at time of enumeration   |
| 12                                 | Labor inputs  | Past month  |
| 13                                 | Agricultural income and loan  | Past twelve months, unless  |
|                                    |   | specified   |
| 6<br>7<br>8<br>9<br>10<br>11<br>12 | Use of fertilizer, chemical, irrigation Household membership and economic characteristics Livestock  Fisheries Equipment used Agro-forestry on the holding Labor inputs | Past twelve months Past week  As at time of enumeration, unless specified Past twelve months Past twelve months As at time of enumeration Past month Past twelve months, unless |

# Appendix 2: 2015 TNAC HOLDING QUESTIONNAIRE

| TNAC Form 1 – Holding   |   |                      |                                     |   |               |                      |                    |                      |
|---|---|----------------------|-------------------------------------|---|---------------|----------------------|--------------------|----------------------|
| 2015 TONGA  | NATION                                  | ΙΔΙ ΔG               | RICHIT                              | LIRΔI                                     | CENS          | IIIS                 | 1 A 15             |                      |
| Ministry of Agricultu   |   |                      |                                     |   |               |                      |                    |                      |
| Confidentiality Statement   | are, 100a, 10                           | rests oc i is        | meries and 3                        | tatistics                                 | Берагин       |                      |                    |                      |
| The information is being collected under the Statis                                       | tics Act 1978 ar                        | nd will be kep       | t strictly confid                   | ential and                                | l will be use | d for stati          | stical purpo       | ses only.            |
| A. IDENTIFICATION PARTICULARS   |   |                      |                                     |   |               |                      |                    |                      |
| Holding ID  |   |                      |                                     |   |               |                      |                    |                      |
|   |   |                      |                                     | Vill                                      | age Name:     | _                    |                    |                      |
| Village Number Census Bloo  | ck Hou                                  | sehold No.           | Sample                              | 1 Yes<br>2 No                             |               |                      |                    |                      |
|   | 3. Joint operation                      |                      |                                     | . Governm                                 |               |                      |                    |                      |
| 2. Family 4 Head of Household:  | I. Religious                            | <b>6.</b> Com        | pany 8                              | . Semi Gov                                | erment        |                      |                    |                      |
| Phone Number:   |   |                      | Env                                 | morator                                   | 's Name:      |                      |                    |                      |
|   |   |                      |                                     |   |               | -                    |                    |                      |
| Respondent's Name :   |   |                      | 308                                 | ervisor's                                 | Name:         |                      |                    |                      |
| B. HOUSEHOLD MEMBERSHIP DEMOGRAPHIC<br>List the names (Full Name) and complete the follow |   |                      |                                     | (Codes fo                                 | or Column 4   | .6,7,8,9 a           | nd 10 are a        | t the                |
| next page)  |   |                      | CANDELLO STORMAN MANUEL COST (1808) | Education                                 | For Househo   |                      |                    | Activity in          |
| e<br>Nu Eull Name   | Sex                                     | Relation to          | A /                                 | (code)                                    | Main Activity | and over<br>Employme | Sector of          | holding              |
| m Full Name   | 1 Male                                  | head of<br>household | Age (yrs.)                          |   | (CODE)        | nt Status            | employment<br>Code |                      |
| (1) (2)   | 2 Female                                | (4)                  | (5)                                 | (6)                                       | (7)           | (8)                  | (9)                | (10)                 |
| 1 Head:   |   |                      |                                     | 11  |               | (8)                  |                    |                      |
| 2   |   |                      |                                     | 11  |               |                      |                    |                      |
| 3   |   |                      |                                     | +   |               |                      |                    | $\vdash$             |
| 4   | $\dashv$                                |                      | +                                   | 11-11                                     |               |                      |                    |                      |
| 5   |   |                      | ++-                                 | +   |               |                      | H                  | $\vdash$             |
| 6   | $\dashv$                                |                      | -                                   | H - H                                     |               | _                    |                    | H                    |
| 7   | $\dashv$                                | Ш                    | -                                   | HHI                                       |               |                      | H                  | H                    |
| 8   | $\dashv$                                |                      | -                                   | ╢┼  |               |                      | -                  | $\vdash\vdash\vdash$ |
| 9   | $\dashv$                                |                      | -                                   | HHI                                       |               | _                    | -                  | $\vdash$             |
| 10  | -                                       |                      | -                                   | HHI                                       | ш             | _                    | $\vdash$           | $\vdash$             |
| 11  | $\dashv$                                |                      | -                                   | HHI                                       | H             |                      | $\parallel$        | $\vdash\vdash$       |
| 12  | $\dashv$                                | Ш                    | -                                   | Н   | $\mathbf{H}$  |                      |                    | $\vdash$             |
| 13  | $\dashv$                                |                      | -                                   | $\parallel \parallel \parallel \parallel$ | $\vdash$      |                      | $\parallel$        | $\vdash$             |
| 14  | $\dashv$                                | Ш                    | $\rightarrow$                       | Ш   | ш             |                      | Ш                  | $\vdash$             |
| 15  |   |                      |                                     | Ш   | ш             |                      | Ш                  |                      |
|   |   | Ш                    |                                     | Ш   | Ш             |                      |                    | $\Box$               |
| 16  |   |                      | -                                   |   |               |                      |                    |                      |
| 17  |   |                      |                                     | Ш   |               |                      |                    |                      |
| 18  |   |                      |                                     |   |               |                      |                    |                      |
| MALE  | +                                       | _ ]                  | FEMALE                              |   |               | = 1                  | TOTAL              |                      |
| C. ENGAGEMENT IN SUBSECTORS   | 100000000000000000000000000000000000000 |                      |                                     |   |               |                      |                    |                      |
| Is any member of your household engage in the<br>Growing crops                            | ese area?<br>1 Yes 2                    | Forest               | гу                                  |   | 100           | 1 Yes                |                    |                      |
| Rearing livestock   | No<br>1 Yes 2                           |                      | raft making                         |   |               | 2 No                 |                    |                      |
|   | No                                      | nandio               | ant making                          |   |               | 2 No                 |                    |                      |
| Fisheries   | 1 Yes 2<br>No                           |                      |                                     |   |               |                      |                    |                      |

|  | CODES FOR             | SECTION B   | -  |  |  |
|--|-----------------------|---|--|--|--|
| Code for Relation to head of house       |                       |   | Code for education (Col 6):                    |  |  |
| hold (Col 4):                            |                       |   |  |  |  |
| 1 Head                                   |                       |   | 0 No schooling                                 |  |  |
| 2 Spouse                                 |                       |   | 1 Pre-primary education                        |  |  |
| 3 Biological - born son & daughter       |                       |   | 2 Primary education                            |  |  |
| 4 Adopted - son & daughter               |                       | 4   | 3 Secondary education 1 (F/I - F/IV)           |  |  |
| 5 Brother / Sister                       |                       |   | 4 Secondary education 2 (F/V - F/VII)          |  |  |
| 6 Grandchild                             |                       |   | 5 Post – secondary education (TVET)            |  |  |
| 7 Parent of head                         |                       |   | 6 Tertiary - First stage of tertiary education |  |  |
| 8 Parent of spouse                       |                       |   | 7 Tertiary - Second stage of tertiary educati  |  |  |
| 9 Child of spouse (step child)           |                       |   | 8 Other  |  |  |
| 10 Other relatives                       |                       |   |  |  |  |
| 11 No relation                           |                       |   |  |  |  |
|  | Code for sector of en | nployment (Col                                    | 9):  |  |  |
| 1 Agriculture, forestry and fishing      | 11                    | Financial & insu                                  | rance activities                               |  |  |
| 2 Mining and quarrying                   | 12                    | Real estate, ren                                  | ital and leasing activities                    |  |  |
| 3 Manufacturing                          | 13                    |   | ience & technical activities                   |  |  |
| 4 Electricity, gas, steam,               | 14                    | Andrews and an arrange of the same                | & Support service activities                   |  |  |
| 5 Water supply; sewerage, waste managem  | 0.77.02               | Education   | a support service detivities                   |  |  |
| Remediation act.                         | 16                    | Human health a                                    | and Social work                                |  |  |
| 6 Construction                           | 1.77.75               |   |  |  |  |
| 7 Trade                                  | 0.00%                 | 17 Arts, Entertainment and recreation             |  |  |  |
|  |                       | 18 Other service activities                       |  |  |  |
| 8 Transportation & Storage               |                       | 19 Public administration & defense; compulsory so |  |  |  |
| 9 Accomodation & Food service activities | 20                    |   | useholds as employers                          |  |  |
| 0 Information & Communication            | 21                    | Extraterritorial                                  | organization & Bodies                          |  |  |
| Code for activity (Col. 7 ):             | Code for Employment   | t Status (Col 8)                                  | Code for Activity in Holding (Col 10)          |  |  |
| . Farming                                | 1. Own – account      |   | 1. Planting                                    |  |  |
| Fishing                                  | 2 Employer            |   | 2. Harvesting                                  |  |  |
| . Livestock                              | 3. Employee Gover     | nment   | 3. Livestock rearing                           |  |  |
| . Handicrafts                            | 4. Employee Private   |   | 4. Fish Catching                               |  |  |
| 5 Forestry                               | 5. Unpaid Worker      |   | 5. Fish Processing                             |  |  |
| 6 None of the Above                      | 6. Students           |   | 6. Forestry                                    |  |  |
|  | 7. Others             |   | 7. Handicraft                                  |  |  |
|  |                       |   | 8. Transporting                                |  |  |
|  |                       |   | 9. Selling                                     |  |  |
|  |                       |   | 10. None of the Above                          |  |  |
|  | I                     |   |  |  |  |

| Day   |                               |                          |                    |               |               |
|---|-------------------------------|--------------------------|--------------------|---------------|---------------|
| Town Allotment  | Town Allotment                | B                        | Bush Allotment     |               |               |
| Area in Square   Land   Williage Name     (1)   (2)   (3)   (4)   |                               |                          |                    |               |               |
| Area in Square   Land   Meters   Tenure   Village Name     (1)   (2)   (3)   (4)  |                               |                          | Lar                | Land Use      |               |
| No.   Tenure   Tenure   Nillage Name   Nillage Na  | Village Code                  |                          | Ar                 | Area in       |               |
| (1) (2) (3) (4)  TOTAL   Vame OFFICIAL USE             | Residential Building     | Home Garden        | Animal Yard   | Others        |
| TOTAL  Code for Land tenure (3) : 1. Owned 2. Short-term Lea  D2 Can you please name the trees in your town allotm  Num  Num  Name of Trees  2  3  4  5  6  6  7  8   | (2)                           | (9)                      | (7)                | (8)           | (6)           |
| TOTAL         Code for Land tenure (3) : 1. Owned 2. Short-term Lea           D2 Can you please name the trees in your town allotm Num her         Code           1         Code           2         A           3         A           4         B           5         B           6         C           7         C           8         C  |                               | Square meters            | Square meters      | Square meters | Square meters |
| TOTAL  TOTAL  Code for Land tenure (3): 1. Owned 2. Short-term Lea  D2 Can you please name the trees in your town allotm  Num  Num  L  2  3  4  5  6  6  7  8  8  |                               |                          |                    |               |               |
| Toral  Code for Land tenure (3): 1. Owned 2. Short-term Lea  Code for Land tenure (3): 1. Owned 2. Short-term Lea  D2 Can you please name the trees in your town allotm  Num  Name of Trees  2  4  5  6  6  7  8  8   |                               |                          |                    |               |               |
| TOTAL  Code for Land tenure (3) : 1. Owned 2. Short-term Lea  D2 Can you please name the trees in your town allotm  Num Name of Trees  2  3  4  5  6  7  8  8   |                               |                          |                    |               |               |
| ToTAL         Code for Land tenure (3) : 1. Owned 2. Short-term Lea           D2 Can you please name the trees in your town allotm         Code           Num         Code           ber         Name of Trees         OFFICIAL US           2         Code           3         Code           4         Code           5         Code           6         Code           7         Code           8         Code   |                               |                          |                    |               |               |
| Code for Land tenure (3): 1. Owned 2. Short-term Lea  D2 Can you please name the trees in your town allotm  Num Name of Trees  2  4  5  6  7  8  8  |                               |                          |                    |               |               |
| Code for Land tenure (3): 1. Owned 2. Short-term Lea  D2 Can you please name the trees in your town allotm  Num Num Name of Trees  2 3 4 5 6 6 7 7 8 8  |                               |                          |                    |               |               |
| Num Code ber Name of Trees in your town allotm  Code ber A A A  5  6  7  8  8  8  8  8  9  9  9  9  9  9  9  9  | term Lease 3. Long-term Leas  | se <b>4.</b> Others      |                    |               |               |
| Name of Trees   | vn allotment and how many tre | ees(including Fruit tree | s, Food crops, for | estry)?       |               |
|   | Code Number of                | Num                      | Namo of Troop      | Code          | Number of     |
| 2 3 3 4 4 4 5 5 5 6 6 6 8 8 8 8 8 8 8 8 8 8 8 8 8 8   |                               |                          | 20111663           | Too away to   | Capi          |
| 5 6 6 7 7 8 8   |                               | 12                       |                    |               |               |
| 5 5 6 6 6 8 8 8   |                               | 13                       |                    |               |               |
| 2 9 2 8   |                               | 14                       |                    |               |               |
| 7 8   |                               | 15                       |                    |               |               |
| 8   |                               | 16                       |                    |               |               |
| 8   |                               | 17                       |                    |               |               |
|   |                               | 18                       |                    |               |               |
| 6   |                               | 19                       |                    |               |               |
| 10  |                               | 20                       |                    |               |               |

| č      | Bush A                 | D3 Rush Allotment           |                      |                   |  |   |                           |                           |                           |             |                                 |              |                                 |                         |  |
|--------|------------------------|-----------------------------|----------------------|-------------------|--|---|---------------------------|---------------------------|---------------------------|-------------|---------------------------------|--------------|---------------------------------|-------------------------|--|
| 3      |                        |                             | -                    |                   |  |   |                           |                           |                           | -           | l and I lea                     |              |                                 |                         |  |
| Par    |                        | Area                        |                      | Land              |  | Village Code                              |                           |                           |                           |             | Area                            |              |                                 |                         |  |
| No.    | Line<br>Number         | Acres                       | Fractio T n of Acres | Tenu              | Village Name   | OFFICIAL USE                              | Perrenial<br>Crop         | Annual crop               | Animal                    | Pasture     | Farm                            | Fallow       | Others                          | Purpose<br>of<br>fallow | Purpose Duration of of fallow fallow (vrs) |
| (1)    | (2)                    | (3)                         |                      | (2)               | (9)  | (2)                                       | (8)                       | (6)                       | (10)                      | ات          | =                               |              | =                               | (15)                    | (16)                                       |
|        |                        |                             |                      | 2                 | -  |   | Acre Fractio              | Acres n of<br>Acres Acres | Ac Practi                 | Acre Practi | Acre Fracti<br>on of<br>S Acres | Acre hractio | Acre Fracti<br>on of<br>S Acres |                         |  |
|        |                        |                             |                      | П                 |  |   |                           |                           |                           |             |                                 |              |                                 |                         |  |
|        |                        |                             |                      |                   |  |   |                           |                           |                           |             |                                 |              |                                 |                         |  |
|        |                        |                             |                      |                   |  |   |                           |                           |                           |             |                                 |              | 7                               |                         |  |
|        |                        |                             |                      |                   |  |   |                           |                           |                           |             |                                 |              |                                 |                         |  |
|        |                        |                             |                      | П                 |  |   |                           |                           |                           |             |                                 |              |                                 |                         |  |
|        |                        |                             | $\Box$               |                   |  |   |                           |                           |                           |             |                                 |              |                                 |                         |  |
|        |                        |                             |                      |                   |  |   |                           |                           |                           |             |                                 |              |                                 |                         |  |
|        |                        |                             |                      |                   |  |   |                           |                           |                           |             |                                 |              |                                 |                         |  |
|        |                        |                             |                      |                   |  |   |                           |                           |                           |             |                                 |              |                                 |                         |  |
|        |                        |                             |                      |                   |  |   |                           |                           |                           |             |                                 |              |                                 |                         |  |
|        |                        |                             |                      |                   |  |   |                           |                           |                           |             |                                 |              |                                 |                         |  |
|        |                        |                             | Ħ                    |                   |  |   |                           |                           | $\exists$                 |             |                                 |              |                                 |                         |  |
| F      | TOTAL                  |                             |                      |                   |  |   |                           |                           |                           |             |                                 |              |                                 |                         |  |
| ပိုပို | e for Lar<br>e for pur | nd tenure<br>pose of f      | (5) : 1<br>allow(    | L. Own<br>(15): 1 | Code for Land tenure (5): 1. Owned 2. Short-term Lease 3. Long-term Lease 4. Others Code for purpose of fallow(15): 1. Improve Agricultural Productivity, 2. Lack of Finance, 3 Others | Long-term Lease<br>uctivity, 2. Lack of I | 4. Others<br>Finance, 3 C | thers                     | · .                       |             |                                 |              |                                 |                         |  |
| D4     | Land ur                | nder mix                    | ed lan               | og nse            | D4 Land under mixed land use (e.g. pasture and coconut) in acres   | ıt) in acres                              |                           | ш                         | Н                         | _           |                                 |              |                                 |                         |  |
| DS     | Have yo                | our hous                    | ehold                | rente             | D5 Have your household rented land to others?  |   |                           | 1 Yes<br>2 No             | Ш                         |             |                                 |              |                                 |                         |  |
| 90     | If yes, ŀ              | D6 If yes, How many parcel? | ıy par               | cel?              | Ĕ  | Total Area Rented                         |                           |                           | (if 2, 60 to E1)<br>Acres | to E1)      |                                 |              |                                 |                         |  |
|        |                        |                             |                      |                   |  |   |                           |                           |                           |             |                                 |              |                                 |                         |  |

| A. Crops Planted in the last 12 months and still growing (existing crops)  Parcel Name of Crops Code Nethod of Type of planting 1. Compact 1. Compact 1. Single Cop 3. Chines 2. Chines 3. Shiked Cop 3. Chines 3. Shiked Cop 3. Chines 3. Shiked Cop (2.) (2.) (3.) (4.) (5.) (4.) (5.) (4.) (5.) (4.) (5.) (4.) (5.) (4.) (5.) (4.) (5.) (4.) (5.) (4.) (5.) (5.) (4.) (5.) (5.) (5.) (5.) (5.) (5.) (5.) (5   | Type of Area No. of Plants              |
|--|---|
| Type of   Type | Acres Fraction of                       |
| 1.00mpact   1.00 | Acres                                   |
| (2a) (3) (4)   ( | - 3                                     |
| Top         Code         Arrea           (7a)         (8a)           (7a)         (8a)   | (4) (5a) (5b) (6)                       |
| Code         Arrea           (7a)         (8a)   |   |
| Code         Arres           (7a)         (8a)   |   |
| Code         Arres           (7a)         (8a)   |   |
| Code         Arres           Official use         ACres           (7a)         (8a)  |   |
| Code         Arres           (7a)         (8a)   |   |
| Code         Area           Official use         ACres           (7a)         (8a)   |   |
| Code Area   Code   Area   Code   Area   Code   Area   Code   Co |   |
| Code   Area   Code   Area   Code   Area   Code   Area   Code    |   |
| (7) Code Area Official Use (8a) (8a)   |   |
| (7) (7a) (8a) (8a) (7b) (8b) (7b) (8b) (7b) (8b) (7b) (7b) (7b) (7b) (7b) (7b) (7b) (7   | (CTU Code                               |
| (7) (7) (8a) (8a) (8a) (7b) (8b) (8b) (8b) (8b) (8b) (8b) (8b) (8  | Fraction                                |
|  | (6) (98)                                |
|  |   |
|  |   |
|  |   |
|  |   |
|  |   |
|  |   |
|  |   |
|  |   |
| 1 Kilograms (Kg) 3 Basket (Kato) 5 Heap (tuúnga) 7 Bunch (Kau siaine) 9 Pla  | 7 Bunch (Kau siaine) 9 Plants 11 Others |

| F. AC      | F. AGRICULTURAL PRACTICES | ACTICES   |         |              |              |          |                        |         |       |   |                  |        |                                |    |
|------------|---------------------------|---|---------|--------------|--------------|----------|------------------------|---------|-------|---|------------------|--------|--------------------------------|----|
| H          |                           | Did your household use any inorganic fertilizers in this holding in the past twelve months? | is hold | ing in       | the pas      | t twelve | months?                |         | 1 Yes | 2 No                                      |                  |        |                                |    |
| F2         |                           | Did your household use any organic fertilizers in this holding in the past twelve months?   | holdin  | g in th      | e past t     | welve n  | onths?                 |         | 1 Yes | 2 No                                      |                  |        |                                |    |
| £          |                           | Did your household use any Pesticides in this holding in the past 12 months?                | in the  | past 1       | 12 mont      | :hs      |                        |         | 1 Yes | 2 No                                      |                  |        |                                |    |
| F4         |                           | Did your household use any irrigation in the past 12 months?                                | nonth   | S            |              |          |                        |         | 1 Yes | 2 No                                      |                  | T      |                                |    |
| FS         |                           | Specify the crops of these Holding, Fertilizers, Pesticides and Irrigation                  | des an  | d Irriga     | ation        |          |                        |         |       | ٤   | all boxe         | es are | (If all boxes are 2, Go to F6) | (9 |
| Line       |                           | Name of Crop  | Ĺ       | Code         | -            | Fertiliz | Fertilizer used (Code) | Code)   | Pes   | Pesticide used (Code)                     | ed (Cod          |        | Irrigation                     | 1. |
| No.        |                           |   | ffo     | Official Use |              | 1        | 1 Yes 2 No             | 0       |       | 1 Yes                                     | 2 No             |        | Yes 2. No                      | No |
|            |                           |   | L       |              |              |          | (3)                    |         |       | (4)                                       |                  |        | (5)                            |    |
| (1)        |                           | (2)   |         | (2a)         | NPK          | K UREA   | A ORGANIC<br>FERTILIZE | C OTHER | INSEC | INSEC HERBICID FUNGIC OTHER TICID E IDE S | FUNGIC O         | S      |                                |    |
| -          |                           | i.  |         |              |              |          |                        |         |       |   |                  |        | L                              |    |
| 2          |                           |   |         |              |              |          |                        |         |       |   |                  |        |                                |    |
| 3          |                           |   |         |              |              |          |                        |         |       |   |                  |        | _                              |    |
| 4          |                           |   |         |              |              |          |                        |         |       |   |                  |        |                                |    |
| S          |                           |   |         |              |              |          |                        |         |       |   |                  |        |                                |    |
| 9          |                           |   |         |              |              |          |                        |         |       |   |                  |        |                                |    |
| 7          |                           |   |         |              |              |          |                        |         |       |   |                  |        |                                |    |
| 9 <u>F</u> |                           | Is this household engaging in community farming (TOUTU'U)?                                  | UTU'L   | 3)           |              | 1)       | 1 Yes 2 No             |         |       |   | (If 2, GO to G1) | to G1) |                                |    |
| F7         | No                        | NAME OF CROPS   |         |              | OFFICIAL USE | IL USE   |                        | NA      | ME OF | NAME OF COMMUNITY                         | NITY             | Г      |                                |    |
|            | (1)                       | (2)   | Ц       | ı            | (3)          |          |                        |         |       | (4)                                       |                  | П      |                                |    |
|            | 1                         |   |         |              |              |          |                        |         |       |   |                  |        |                                |    |
|            | 2                         |   |         |              |              |          |                        |         |       |   |                  |        |                                |    |
|            | 3                         |   |         |              |              |          |                        |         |       |   |                  | _      |                                |    |
|            | 4                         |   |         |              |              |          |                        |         |       |   |                  | Г      |                                |    |
|            | 2                         |   |         |              |              |          |                        |         |       |   |                  | _      |                                |    |
| _          |                           |   |         | 1            |              |          |                        |         |       |   |                  | ٦      |                                |    |

#### G. LIVESTOCK **G1** Does the Household have any livestock including dogs and cat as of the day of enumeration? 1 Yes (If 2 Go to G2) 2 No Code Heads Species (3) (1) (2) 1. Beef Cattle (11+12+13+14+15) (pulu kakano 10 11 1.1. Calves (< 6 months) 1.2. Steer (young male cattle: 6 - 24 months) 12 1.3 Heifer (young female cattle: 6 - 24 months) 13 1.4 Bull (adult male cattle) 14 15 1.5 Cow (adult female cattle) 2. Dairy Cattle (21+22+23+24+25) (pulu 20 hu'akau ) 2.1 Calves (< 6 months) 21 2.2 Steer (young male cattle: 6 - 24 months) 22 2.3 Heifer (youg female cattle: 6 - 24 months) 23 2.4 Bull (adult male cattle) 24 2.5 Cow (adult female cattle) 25 3. Pig(31+32+33+34+35) 30 3.1. Boar (puaka tau ) 31 3.2. Sow (puaka sinamanu ) 32 3.3. Piglet (fanganga kei huhu ) 33 34 3.4. Weaner (puaka mui ) 3.5. Barrow (fufula) 35 4. Horse (41+42) 40 4.1. Male 41 4.2. Female 42 5. Sheep (51+52+53) 50 5.1. Lamb ('uhiki'i sipi) 51 5.2. Ewe (sipi sinamanu fefine) 52 5.3 Ram (sipi tau) 53 6. Goat (61+62) 60 6.1. Male (kosi tangata) 61 6.2. Female (kosi fefine) 62 7. Chicken (71+72+73) 70 7.1 Broiler (moa palangi kakano ) 71 72 7.2 Egg layer (moa palangi fakato) 7.3 Domestic Breeds (moa Tonga) 73 7.3.1 Male (rooster) (moa ta'ane) 74 75 7.3.2 Female (hen)(moa fefine) 80 8. Duck (pato) 9. Dog (91+92) 90 9.1 Male (kuli tangata) 91 9.2 Female (kuli fefine ) 92 100 10. Cat (pusi)

| Kind of        | Code    |          |        |                           | Nur   | mber of Anim          | als Dispos             | ed of in the | last 12 mor         | nths        |      |         |      | _ |
|----------------|---------|----------|--------|---------------------------|-------|-----------------------|------------------------|--------------|---------------------|-------------|------|---------|------|---|
| Livestock      |         | Consun   | ned    | Social Obligat            | ions  |                       | Sold                   |              |                     |             | Lost |         |      | _ |
|                |         |          |        | (Social/Fea               | st) N | lumber                | Value                  | e (T\$)      | Num                 | ber         |      | Value ( | T\$) |   |
| (1)            | (1a)    | (2)      |        | (3)                       |       | (4)                   | (5                     | 5)           | (6                  | )           |      | (7)     |      | _ |
| eef Cattle     | 10      |          |        |                           |       |                       |                        |              |                     |             |      |         |      | Γ |
| lilk Cattle    | 15      | $\Box$   |        |                           | 111   | $+$   $\vdash$        |                        |              |                     | H           |      |         |      |   |
| igs            | 30      |          |        |                           | 711   | $\dashv \vdash$       |                        |              |                     | Ш           |      |         |      | Г |
| Boar           | 31      |          |        |                           | 711   |                       |                        |              |                     | $\Box$      |      |         |      |   |
| Sow            | 32      |          |        |                           | 711   | $\neg \sqcap \vdash$  |                        |              |                     | $\Box$      |      |         |      |   |
| Piglet         | 33      |          |        |                           | 711   | $\neg \sqcap \vdash$  |                        |              |                     | $\Box$      |      |         |      |   |
| Weaner         | 34      |          |        |                           | 711   | $\dashv \vdash$       |                        |              |                     | П           |      |         |      |   |
| Barrow         | 35      |          |        |                           | 711   | $\dashv \vdash$       |                        |              |                     | $\Box$      |      |         |      |   |
| heep           | 50      |          | $\neg$ |                           | 711   | $\dashv \vdash$       |                        | -            |                     | П           |      |         |      |   |
| oats           | 60      |          | $\neg$ |                           | 711   | $\dashv \vdash$       | $\top$                 | $\vdash$     |                     | Ш           |      |         |      |   |
| hickens        | 70      |          | $\neg$ |                           | 711   | $\dashv \vdash$       |                        | $\vdash$     |                     | Ш           |      |         |      |   |
|                | househo | Cattle C |        | Services r Pigs 1. Yes 2. |       | Horse 1.<br>Yes 2. No | Dog<br>1. Yes<br>2. No |              | 1 Yes<br>2 No<br>(i | if 2, GO to | H1)  |         |      |   |
|                |         | 1500000  |        | 207.72                    | Yes   |                       |                        |              |                     |             |      |         |      |   |
|                |         | (2)      | (3)    | (4)                       | (5)   | (6)                   | (7)                    |              |                     |             |      |         |      |   |
| (1)<br>Vaccina | tion    |          |        |                           |       |                       |                        |              |                     |             |      |         |      |   |
|                |         |          |        |                           |       |                       |                        |              |                     |             |      |         |      |   |

| <ul><li>H. FISHERIES</li><li>H1. What type of fishing did any of</li></ul>  | the m        | embe        | rs of the hou                     | sehold usu | ally en                                  | gage?                             |                       |      |     |                                   |
|---|--------------|-------------|-----------------------------------|------------|--|-----------------------------------|-----------------------|------|-----|-----------------------------------|
| # m   | C E<br>O     | 1<br>Yes    | Average<br>number of<br>trips per | Average I  | Person                                   | Hour per trip                     | Average<br>Catch (CTU | Unit | wee | erage of<br>kly Value<br>ish sold |
| Fishing Type  | D            | 2<br>No     | week                              | Male       |  | Female                            | per week              | e    | 011 | (T\$)                             |
| Handline/shallow (taumata'u   | 1            |             |                                   |            | T  |                                   |                       |      |     | T                                 |
| mamaha )<br>Handline/deep sea (taumata'u<br>loloto )  | 2            |             |                                   | $\vdash$   | 1  | Н                                 | HT                    | t    | Н   | +                                 |
| Gillnet (kupenga fakamohe )   | 3            |             |                                   |            | 11                                       | $\vdash\vdash\vdash$              | H                     | +    | Н   | 1                                 |
| Cast net (kupenga sili )  | 4            |             |                                   |            | 11                                       | Н                                 | H                     | T    | П   | $\top$                            |
| Spear fishing (night) (uku po'uli)  | 5            |             |                                   |            |  |                                   |                       |      |     |                                   |
| Spearfishing (Day) (uku 'aho )  | 6            |             |                                   |            | 7  |                                   | П                     | Т    | П   |                                   |
| Reef Gleaning (fangota pe tufi pe he<br>hakau pe 'ulu'ulu )   | 7            |             |                                   |            |  |                                   |                       |      |     |                                   |
| Octopus fishing (diving/lure) (uku<br>feke/maka feke/a'a feke)  | 8            |             |                                   |            | $\Pi$                                    |                                   |                       |      |     |                                   |
| Trolling (fakatele )  | 9            |             |                                   | $\vdash$   | 11                                       | Н                                 | H                     | T    | П   | $\top$                            |
| Fish Fence ( <i>pa ika</i> )  | 10           |             |                                   |            | 11                                       | $\Box$                            | H                     | T    |     |                                   |
| Others: (specify):  | 11           |             |                                   |            | 11                                       | Ш                                 |                       | T    | П   |                                   |
| 1 Kilograms (Kg) 3 Basket 2 Plastic bags (milemila) 4 Kofukoi H2 What was the main purpose of 1 Home consumption and Soc 2 Home consumption and occ 3 Mainly for sale | fu<br>your h | 6 N<br>ouse | on                                | 8          | String<br>Other                          | (tuinga)<br>s                     |                       |      |     |                                   |
| H3 What were the species harvest  |              |             | 1 Yes                             |            |  | er 1 or 2 in t                    | he boxes)             |      |     |                                   |
| Tunas & Lobster Shellfish   | Se<br>Cucur  |             | Seawe Orn                         | amen Re    | 150                                      | ea urchin O                       | thers                 |      |     |                                   |
| H4 What type of habitat do you us   | ually fi     | shing       | ?                                 |            | Н5                                       | When do yo                        | u go fishing?         |      |     |                                   |
| Habitat type Reef flat (funga hakau pe 'ulu'ulu) Lagoon (tahi namo) Sea grass (tahi limu)   | .1           |             | Frequency                         |            | Time CODE  1 Day 2 Night 3 Day and Night |                                   |                       |      |     |                                   |
| Reef slope (tu'a hakau pe tu'a 'ulu't<br>Open sea (tahi tu'a)<br>Frequency CODE<br>1 Always<br>2 Sometimes<br>3 Never   | 11U)         |             | Н                                 |            |  | 1 All Year<br>2 Summe<br>3 Winter | s                     |      |     |                                   |

| I. What is the intended use of the trees/shrubs in this holding?    Name of Trees/Shrubs |  |  |                                       |   |   |           |             |             |          |     |
|--|--|--|---------------------------------------|---|---|-----------|-------------|-------------|----------|-----|
|  | Name of Trees/Shrubs  Codes  Official Use er of (Codes)  (1)  (2)  (3)  (4)  (1)  (2)  Source of food (human/animal) and/or income Support for crops Soil improvement and protection Timber (houses, fences, pole, etc.) High value wood Fuel  Handicrafts Use these CODES to answer J1,J2 and J4  1 None 2 1% - 25% 3 26% - 50% 4 51% - 75% 5 76% - 10  What proportion of raw materials (lou'akau & tutu) for making handicrafts did your household buy? What proportion of raw materials (lou'akau & tutu) your household usually sell?  What proportion of faw materials (lou'akau & tutu) your household usually sell?  What proportion of fam materials (lou'akau & tutu) your household usually sell?  What proportion of fam materials (lou'akau & tutu) your household usually sell?  What proportion of fam materials (lou'akau & tutu) your household usually sell?  What proportion of handicrafts made by your household usually sell?  (If 1, Go to the family of the purpose of katoanga?  (If 1, Go to the purpose of katoanga?  2 |  | of Trees                              | (Coc  | les   |           |             |             |          |     |
|  | (1)  | (2)  | (3)                                   | (4)   | (1)   | (         | 2)          | (3)         | (4       | )   |
|  |  |  |                                       |   |   |           |             |             |          |     |
|  |  |  |                                       |   |   |           |             |             |          |     |
|  |  |  |                                       |   |   |           |             |             |          |     |
|  |  |  |                                       |   |   |           |             |             |          |     |
|  |  |  |                                       |   |   |           |             |             |          | _   |
|  |  |  |                                       |   |   |           |             |             |          | _   |
|  |  |  |                                       |   |   |           |             |             | $\neg$   | _   |
|  |  | 0000 0000 00000<br>0000 0000   | 8                                     |   |   |           |             |             | -        | _   |
| _  |  |  | 8                                     |   |   |           |             |             | $\vdash$ | _   |
|  |  |  |                                       |   |   |           |             |             |          | _   |
|  |  |  |                                       |   |   |           |             |             | Н        | _   |
| -  |  | 200000 R00000 B000000  | C                                     | des for Use                                   | s (Col. 4)  | SESSEE IN | 9126 \$5925 |             |          | _   |
| Ise<br>1.<br>2.  | Soil improvement and pro Timber (houses, fences, p High value wood Fuel andicrafts these CODES to ans 1 None What proportion of your household buy What proportion of  | wer J1,J2 and 2 1% - 25% raw materials (I ? raw materials (I trial sold (TOF | ou'akau<br>ou'akau<br>ou'akau<br>\$)? | 8 B 9 Hd 10 N 11 0 12 3 26% - 50% & tutu) for | oundaries andicrafts tedicinal Conservation Ornamental   4 4 51% - 75% making handicrafts did ir household usually sell |           | (If 1, G    | O to J4)    |          |     |
|  |  |  |                                       | r househol                                    | d usually sell?   |           |             |             |          | ┩   |
|  | rotal of fillished prod  | idet sold III (TOP   | 7):                                   |   |   |           |             |             |          |     |
| 5.   |  |  |                                       |   |   |           |             | 2 No        | O to k   | (1) |
| 7.   |  | e value of your p  | product f                             | or the kato                                   | anga for the last twelve  |           |             | po 60-00    |          |     |
|  | 1 less than \$2500   | 2 \$2,501 - \$5,0  | 200                                   | <b>3</b> \$5,001 -\$                          | 57,500 <b>4.</b> \$7,501 - \$10   | 000       | Emor        | e than \$10 | 000      |     |

| K L                                    | ABOUR   |          |              |   |   |     |          |                  |               | _    |                           |   |            |  |
|--|---|----------|--------------|---|---|-----|----------|------------------|---------------|------|---------------------------|---|------------|--|
| K1                                     | Did your household hire and use any Group Labor (toungaue) on 1 Yes |          |              |   |   |     |          |                  |               |      |                           |   |            |  |
|  | this holding in the last twelve months?                             |          |              |   |   |     |          |                  |               | 2 No |                           |   |            |  |
|  | If 1 Fill the table below   |          |              |   |   |     |          |                  |               |      | _                         |   |            |  |
|  | Male Female   |          |              |   |   |     |          |                  | Total         |      |                           |   |            |  |
|  | Number of laboeres  |          | -            | _                                       |   |     |          |                  |               |      |                           |   |            |  |
|  | Average number of days work   | ed       | -            | -                                       | _   | L   | _        |                  | _             |      |                           |   |            |  |
|  | Average hour worked/dav   |          |              | _                                       |   | _   |          |                  |               |      | Ш                         |   |            |  |
| K2                                     | Did your household use any pe                                       | nt labo  | ourers?      |   |   |     |          |                  | 1 Yes<br>2 No |      |                           |   |            |  |
|  | Num 1. Male Worked in the Wages per Mo                              |          |              |   | onths Other benefits Status received (Code) 1. Full Time 2. |     |          |                  |               |      |                           |   | , GO to L) |  |
|  | ber 2. Female holding last  |          |              | received (Code) 1. Full Time 2.         |   |     |          |                  |               |      |                           |   |            |  |
|  | 1   |          |              |   |   |     |          |                  |               |      |                           |   |            |  |
|  | 2   |          |              |   |   |     |          |                  |               |      |                           |   |            |  |
|  | 3   |          |              | 41                                      |   |     |          | Ш                |               |      |                           |   |            |  |
|  | 4   |          |              | 41                                      |   |     |          |                  |               |      |                           |   |            |  |
|  | 5   |          |              | $\bot$                                  |   |     |          | $\Box$           |               |      |                           |   |            |  |
|  | Codes for Other Ber 1 Meals only 2 Housing only                     | nefits   | 3 D-4        | h 1 & 2 :                               |   |     | 4 Others |                  |               |      |                           |   |            |  |
|  | 1 Meals only 2 Housing only   |          | <b>3</b> BOT | 11 & 2                                  | above   | _   | 4 Otners |                  |               |      |                           |   |            |  |
|  | A CHINEDY AND FOUNDATION  |          |              |   |   | _   |          |                  | _             | _    | -                         |   |            |  |
| L. IVI                                 | ACHINERY AND EQUIPMENT  |          |              |   |   | _   |          |                  |               | Г    |                           |   |            |  |
|  | T   |          |              |   | Sorce of machinery/e<br>(Code)                              |     |          | (Code)           | pments        |      |                           |   |            |  |
|  | Type of Equipment   | Code     |              | d in the past twelve<br>months (number) |   | •   |          |                  |               |      | Stock Owned by Holding at |   |            |  |
| _                                      |   | - 1      | mo           |   |   |     | Owned    | Private<br>Lease | Govern        |      | time of visit (Number)    |   |            |  |
| _                                      | Add local name  | - 7/4    |              |   |   | _   |          |                  |               |      |                           |   |            |  |
|  | A   | В        | (1)          |   | Н   | (2) |          | (3)              |               |      |                           |   |            |  |
| CROP Equipment                         |   | 10       |              | _                                       | _   | Ц   |          |                  |               |      |                           | _ | $\Box$     |  |
| Tractor                                |   | 11       |              |   |   | П   |          |                  |               | ı    |                           |   |            |  |
| Tractor Implement                      |   | 12       |              | _                                       |   | П   |          |                  |               | L    |                           |   |            |  |
| Rotary hoe                             |   | 13       |              |   |   | П   |          |                  |               | ı    |                           |   |            |  |
|  | Knapsack Sprayer  | 14       |              |   |   | П   |          |                  |               | ı    |                           |   |            |  |
|  | Mist Blower   | 15       |              |   |   | П   |          |                  |               |      |                           |   |            |  |
|  | Weed Eaters   | 16       |              |   |   | П   |          |                  |               |      |                           |   |            |  |
|  | Chainsaw  | 17       |              |   |   | П   |          |                  |               |      |                           |   |            |  |
|  | Others (Specify)  | 18       |              |   |   | П   |          |                  |               |      |                           |   |            |  |
| Fishi                                  | ing Equipment   | 20       |              |   |   | П   |          |                  |               |      |                           |   |            |  |
| Fis                                    | shing boats with in-board engine                                    | 21       |              |   |   | П   |          |                  |               | 1    |                           |   |            |  |
| Fis                                    | shing boats with out-board engine                                   | 22       |              |   |   | П   |          |                  |               | 1    |                           |   |            |  |
| Ca                                     | anoe  | 23       |              |   |   | П   |          |                  |               | 1    |                           |   |            |  |
| 01                                     | thers (Specify)   | 24       |              |   |   | П   |          |                  |               | 1    |                           |   |            |  |
| _                                      | sport   | 30       |              |   |   |     |          |                  |               | 1    |                           |   |            |  |
|  | Van (less than 2 tonnes )   | 31       |              |   |   | П   |          |                  |               | 1    |                           |   | $\neg$     |  |
| Van (2 tonnes and above)               |   |          |              |   | T   | П   |          |                  |               | 1    |                           |   | $\vdash$   |  |
| Energy                                 |   | 32<br>40 |              |   |   | П   |          |                  |               | 1    |                           |   |            |  |
| Electric Generator                     |   | 41       |              | $\vdash$                                |   | H   |          |                  |               | H    |                           |   | $\vdash$   |  |
| Others (Specify)                       |   |          |              |   | $\vdash$  | Н   |          |                  |               | H    |                           |   |            |  |
| Livesstock Equipment                   |   |          |              |   | $\vdash$  | Н   |          |                  |               | ۲    |                           |   | $\vdash$   |  |
| Livesstock Equipment 50 Wheelbarrow 51 |   |          |              | _                                       | _   | Н   |          | _                |               | H    |                           |   | $\vdash$   |  |
|  |   | 52       |              | _                                       | $\vdash$  | Н   |          | _                | _             | H    |                           | _ | -          |  |
|  | Others (Specify)  |          |              |   | 1   |     |          |                  | 1             | 1    |                           |   |            |  |

| M. AGRICULTURAL IN                          | NCOME AND LOAN FO  | OR ALL SUBSECTOR                                   | <u>s</u>  | 9.71              |  |
|---|--|--|---|-------------------|--|
| M1. What is the prop                        | ortion of your house   | hold's total income                                | (in cash/in kind  | l) usually derive | d .  |
| from agricultural acti                      | vities during the past   | twelve months?                                     |   |                   |  |
| 1. None<br>2. 1%-25%                        | <b>4.</b> 51% - 75% 5. 76% - 100%  |  |   |                   |  |
| 3. 26%-50%                                  |  |  |   |                   |  |
| M2. Did any member activities in this holdi |  |  | agricultural  |                   | 1 Yes<br>2 No<br>(If 2, FINISH)                        |
| Num Source of Lo                            | Purpose of Loan  | Amount Loan<br>(TOP\$)                             | Repayment a   |                   | (11 2, 114(31)   |
| 1   |  |  |   |                   |  |
| 2   |  | $\overline{}$                                      |   | $\overline{}$     |  |
|   |  | -+-+   | <del>                                      </del>   |                   |  |
| 3 4   |  | $\overline{}$                                      | +   |                   |  |
| 5   |  |  |   |                   |  |
| 6   |  | <del>-   -   -   -   -   -   -   -   -   -  </del> | 11  |                   |  |
| Source of Loan CODE                         | Purpo  | ose of Loan  |   |                   |  |
| 1 Tonga Development                         | The second secon | ricultural Inputs                                  |   |                   |  |
| 2 Other Banks                               | 2. Agi   | ricultural Developme                               | nt  |                   |  |
| 3 Exports (in kind)                         | 3. Ma  | rketing  |   |                   |  |
| 4 Other Source                              | 4. Oti   | ners   |   |                   |  |
|   |  |  | AND DESCRIPTION OF THE PERSON |                   | try, handicrafts,fisheries<br>st to third in the box)? |
| 26 St. 32                                   | e of finance<br>tement skills<br>et<br>technologies and new in   |  | ε   | -                 |  |
| Agricultu<br>First                          | re Forestry F  | andicrafts Fisher                                  | ies Livestoc  | ck                |  |
| Second                                      |  | $\sqcup \sqcup$                                    | ΙШ  |                   |  |
| Third                                       |  |  |   |                   |  |

#### **End Notes**

<sup>&</sup>lt;sup>1</sup> 2011 Census Report: Analysis; TSD; Nuku'alofa, Tonga p.10

For this Report, there are five main agriculture sub-sectors referred to: crop; livestock; fisheries; forestry; and handicraft. This is to maintain coherence with the FAO classification of agriculture activities. It should be noted that the term Primary Sector is often used to refer to crop; livestock; fisheries and forestry activities especially in National accounts analysis.

iii Tonga Government Budget Statement Year ending June 2016, Ministry of Finance, Nuku'alofa, Tonga, p.32.

<sup>&</sup>lt;sup>iv</sup> MAFFF and FAO Report on Cyclone Ian, MAFFF, Nuku'alofa, Tonga, and FAO

<sup>&</sup>lt;sup>v</sup> Domestic Market Survey Quarterly Report; September Quarter 2015; MAFFF, Nuku'alofa, Tonga.

vi Tonga Agriculture Sector Plan (TASP), MAFFF, Nukuálofa, Tonga 2015, p.1. (unpublished)

vii IMF Report on Economic Conditions for Tonga, 2014.

<sup>&</sup>lt;sup>viii</sup> 2015 TNAC Manual for Enumerators, MAFFF, 2015, Nuku'alofa, Tonga.

ix 2001 Tonga National Agriculture Census Report; p.11.

<sup>\*</sup> MAFFF/FAO Assessment Report of Cyclone Ian, 2014, Nuku'alofa, Tonga.

xi Refer to the detail outlined in Definitions and Concepts.

Agriculture land area is the total bush allotment land area minus "other land". "Other land" includes all other land on bush allotment not elsewhere classified. In the case of Tonga, "other land", includes land used for farm house, residential for families living in the bush, grave yard, and other cultural purposes such as land reserved by nobles.

xiii In the 2001 TNAC the term "tax allotment" was used whereas in the 2015 TNAC the term bush allotment was being used. Bush allotment is different from tax allotment because tax allotment is land inherited by the eldest son which whereas bush allotment can either be a tax allotment or land owned through short or long term lease.

xiv Proportion of household with a bush allotment is measured using the number of households with a bush allotment as proportion of total number of households.

<sup>&</sup>lt;sup>xv</sup> 2011 Population Census for Tonga; Statistics Department; Nuku'alofa, Tonga, 2014

xvi Refer to the definition in (ii) above.

xvii Average agriculture land area per household is measured using total agriculture land area divided into total agriculture active households.

Refer to the Annex on Concepts and Definitions for a detailed explanation of how the level of agriculture activities is defined for each of the sub-sector: cropping; livestock; fisheries; forestry; and handicrafts. Subsistence is a type of agriculture activity) in which most of the produce is consumed by the farmer and his family, leaving nothing to be marketed.

Semi-subsistence is a type of agriculture activity in which some of the produce is consumed by the farmer and his family and some is for selling to the market.

Commercial is a type of agriculture activity in which most of the produce is marketed.

xix This is different from the 2001 Census where the level of agriculture activities (subsistence; semi-subsistence and commercial) was measured based on cropping activities only.

<sup>&</sup>lt;sup>xx</sup> Components may not add up to total due to double counting. There were households who engaged in more than one type of activities.

The definition used in the 2015 TNAC for cultivated land area is in line with the classification of land use outlined in the FAO Report: "A system of integrated agricultural censuses and surveys; Volume 1 World Program for the Census of Agriculture 2010"; p.77. In the context of Tonga, fallow land kept for less than five years is considered cultivated land area because the main purposes for keeping land fallowed is either to improve agriculture productivity or because of lack of finance. Whereas, agriculture land area is cultivated land area + livestock land area + fallow land.

Refer to Appendix 1: Definition and Concepts for the details.